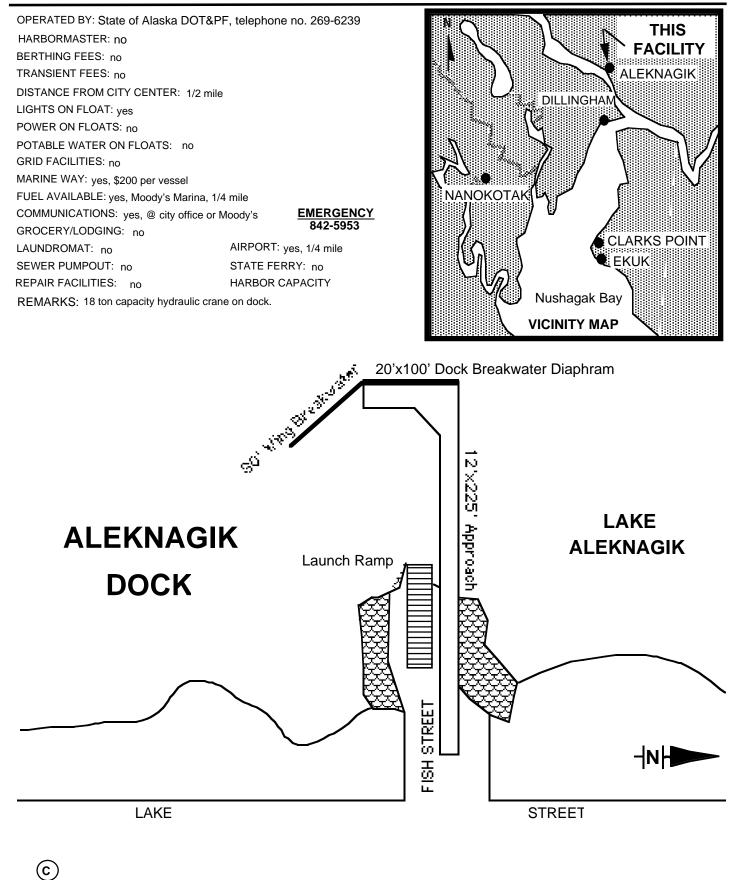
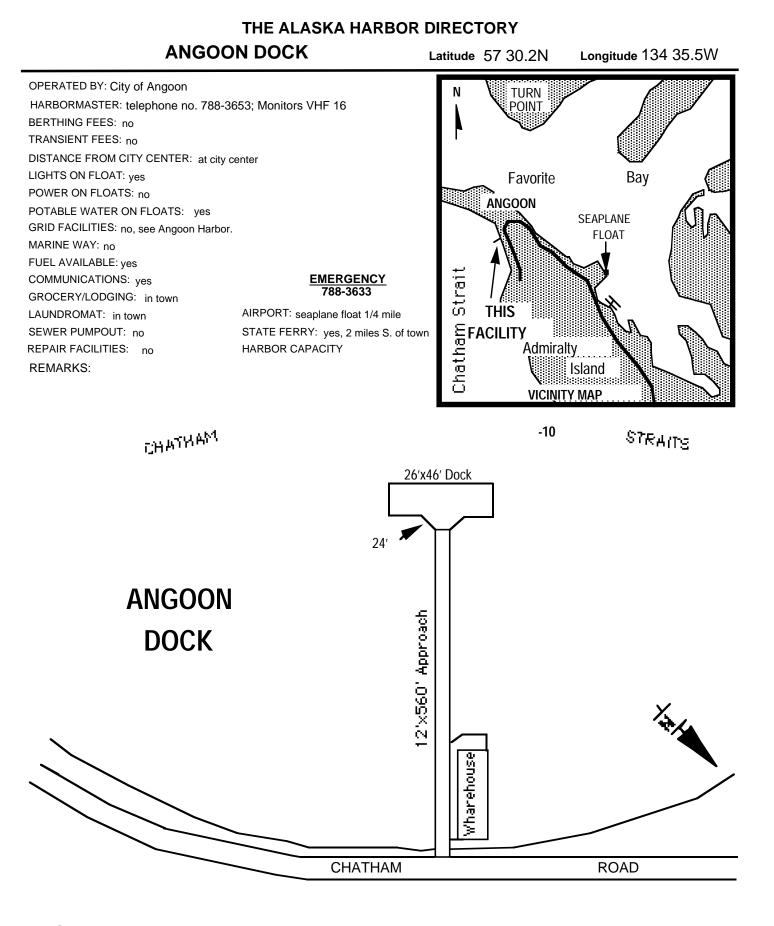
ALEKNAGIK DOCK

Latitude 59-17N

Longitude 158-36W





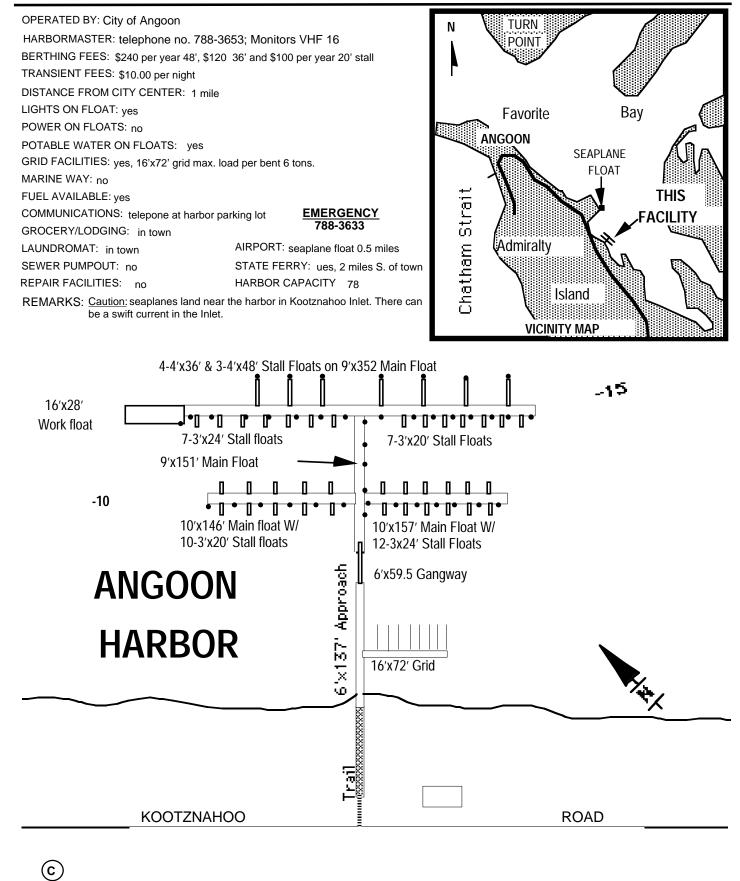
C

2

ANGOON HARBOR

Latitude 57 29.65N Lo

Longitude 134 33.907W



3

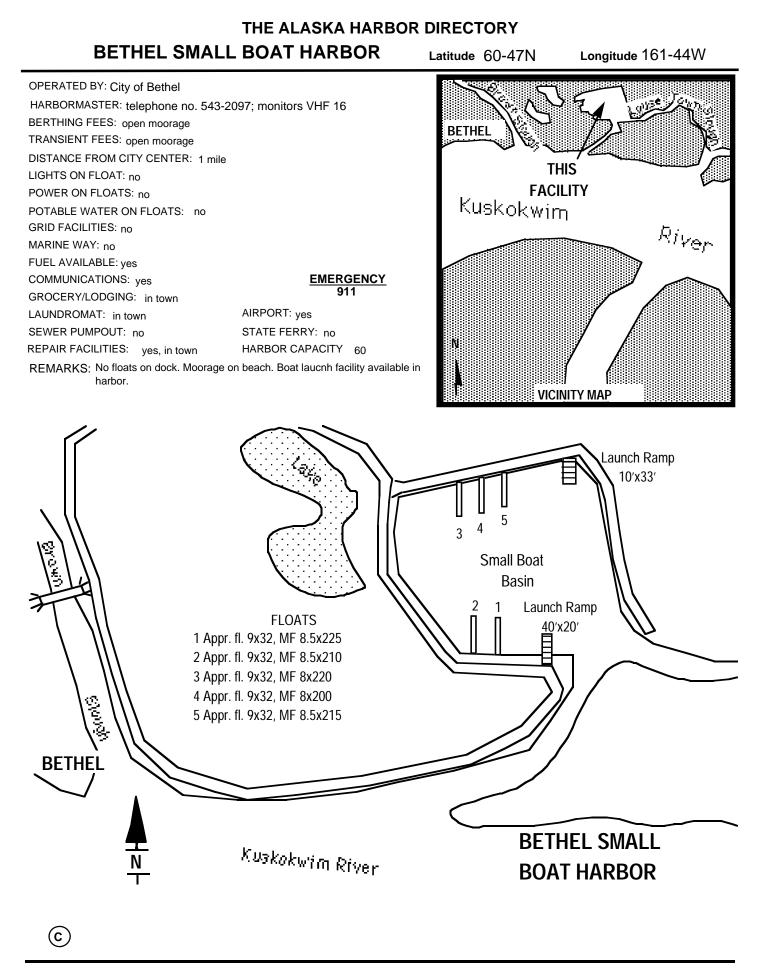
BARANOF FLOAT

OPERATED BY: State of Alaska DOT&PF, telephone no. 465-1781 HARBORMASTER: no BERTHING FEES: open moorage TRANSIENT FEES: open moorage Takatz DISTANCE FROM CITY CENTER: at center LIGHTS ON FLOAT: no POWER ON FLOATS: no Baranof Island POTABLE WATER ON FLOATS: no GRID FACILITIES: yes, 15'x42' grid, 5 tons per grid bent, 8'-6" on center MARINE WAY: no THIS FUEL AVAILABLE: no Baranof FACILITY COMMUNICATIONS: no EMERGENCY Lake no GROCERY/LODGING: no / no LAUNDROMAT: no AIRPORT: seaplane float Var m G_D SEWER PUMPOUT: no STATE FERRY: no REPAIR FACILITIES: no HARBOR CAPACITY 19 REMARKS: Hot springs bath facilities may be available in summer. Caution: Hazard exists if vessels are rafted greater than 3 deep. There are no waste VICINITY MAP recepticals and there is no winter maintenance at this facility -20 Seaplane Float 18'x24' 10'×250'F)ost -15 ž S -10 -5 6'x50' Gangway 12'x40' Grid Store BARANOF 6'x72' Approach HARBOR Boardwalk **BARANOF TOWNSITE**

Latitude 57 05.339N Longitude 134 50.040W

Strait

 \odot



Latitude 60-03.977N Longitude 148-00.576W

CHENEGA BAY BOAT HARBOR

OPERATED BY: State of Alaska DOT&PF, telepone no. 269-6239 Evans HARBORMASTER: no Island BERTHING FEES: open moorage TRANSIENT FEES: open moorage Crab PORT BENNEY Bay DISTANCE FROM CITY CENTER: 1/2 mile PORT ASHTON CHENEGA LIGHTS ON FLOAT: yes, installed by Exon after spill Ø POWER ON FLOATS: no THIS Sea UUL Bail POTABLE WATER ON FLOATS: no FACILITY PORT SAN JUAN GRID FACILITIES: no MARINE WAY: no FUEL AVAILABLE: yes EMERGENCY COMMUNICATIONS: in village Paesag_i no GROCERY/LODGING: no / no P.254-38 LAUNDROMAT: no AIRPORT: seaplane float at harbor SEWER PUMPOUT: no STATE FERRY: no .atoush∉ Care and a second REPAIR FACILITIES: no HARBOR CAPACITY 21 REMARKS: Also has 16'x30' seaplane float. Refer to NOAA navigation chart "Prince William Sound" no. 16701. There are no garbage or waste oil facilities VICINITY MAP available. Vessels must retain all waste materials -4 -8 Sixton Eviats 6'x70' Float No Moorage 5'x40' Floats Gangway 12 21 6'x60' Parking Appr. 12'x94' Area 16'x218' Main Float A Seaplane Float 16'x24'

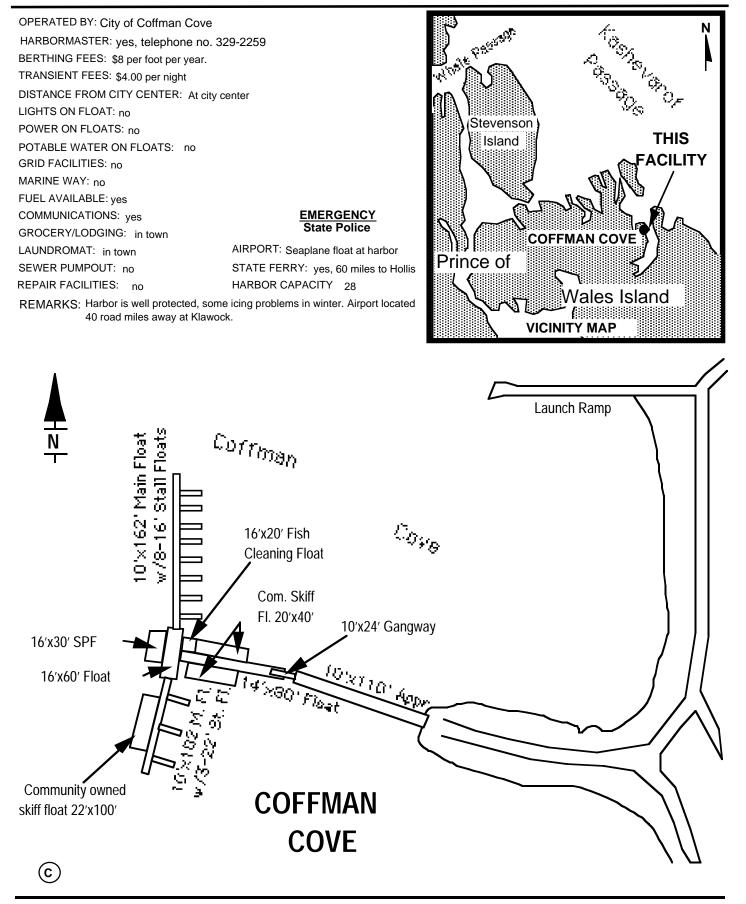
CHENEGA BAY BOAT HARBOR

6

 \odot

THE ALASKA HARBOR DIRECTORY COFFMAN COVE HARBOR

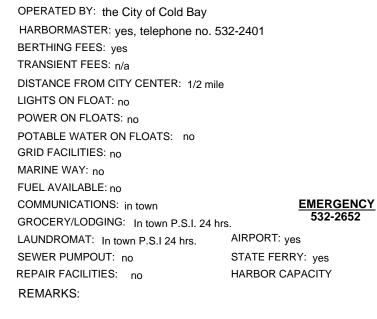
Latitude 56-00.662N Longitude 132-49.945W

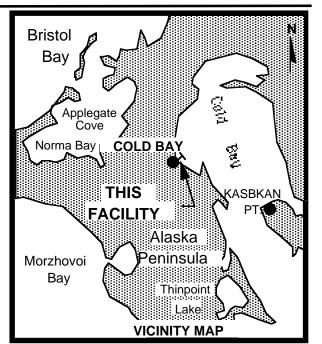


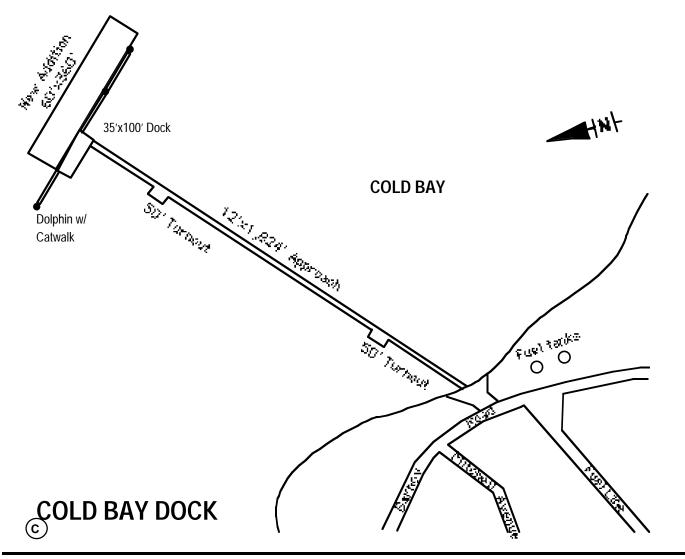


COLD BAY DOCK

Latitude 55-12.436N Longitude 162-41.742W





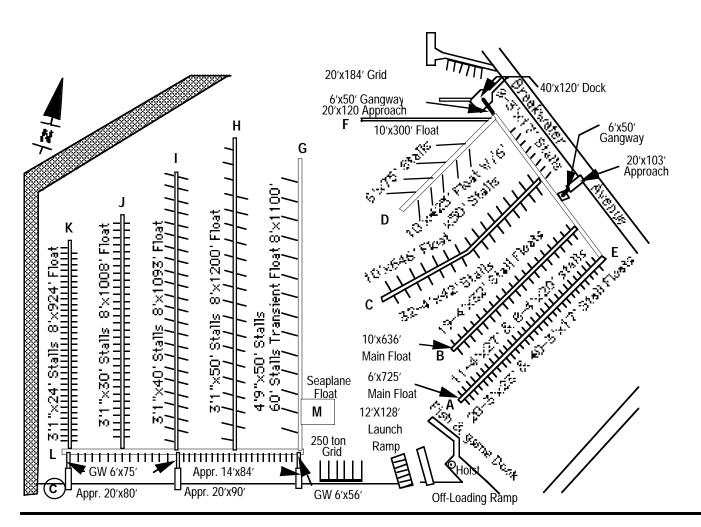


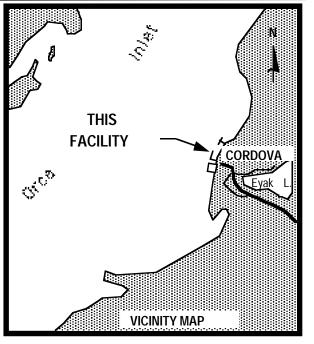
CORDOVA BOAT HARBOR

Latitude 60-32.830N Longitude 145-46.075W

OPERATED BY: City of Cordova HARBORMASTER: telephone no. 424-6400; monitors VHF 16 & 68 BERTHING FEES: \$17.88 per ft. per yr. TRANSIENT FEES: \$0.28 per ft. per day; \$6.25 per ft per month DISTANCE FROM CITY CENTER: 1/4 to city LIGHTS ON FLOAT: yes POWER ON FLOATS: \$4.00 per hr. POTABLE WATER ON FLOATS: summer only GRID FACILITIES: yes, 1 90 ton & 1 250 ton MARINE WAY: yes FUEL AVAILABLE: yes COMMUNICATIONS: telephones at harbor office EMERGENCY 424-6100 GROCERY/LODGING: in town LAUNDROMAT: in town AIRPORT: yes, 13 miles from town SEWER PUMPOUT: no STATE FERRY: yes, 1 mile REPAIR FACILITIES: ves HARBOR CAPACITY 864 REMARKS: Refer to NOAA navigation charts 16910, 16709, 16700 and 16013. Boat lauchh facility available in harbor.

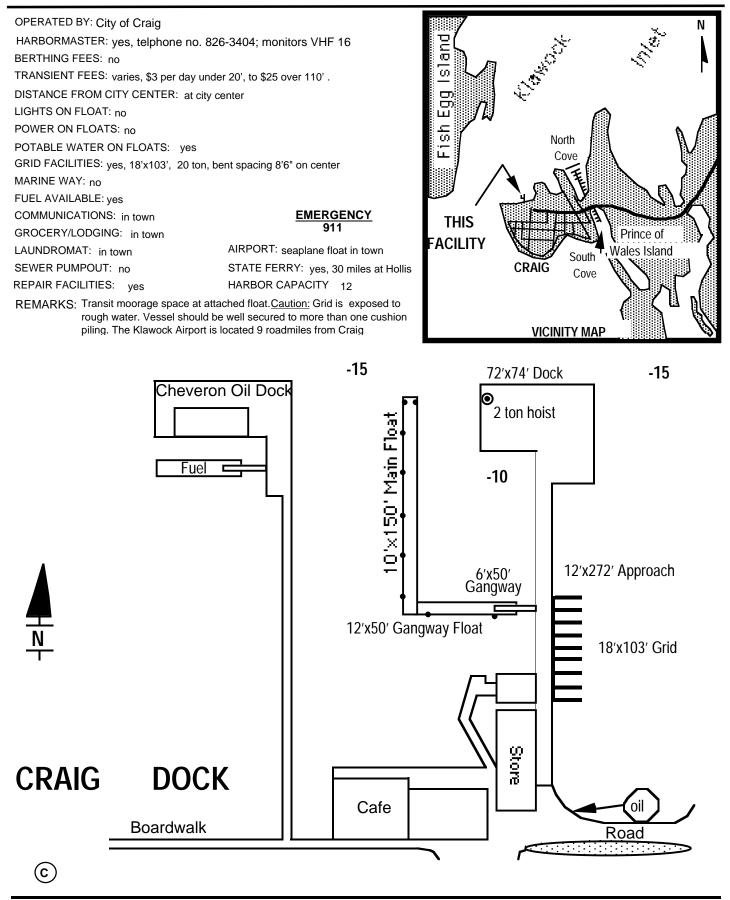
CORDOVA HARBOR



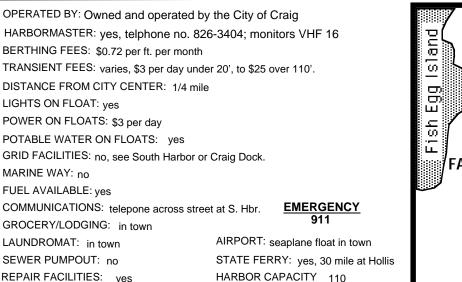


CRAIG DOCK

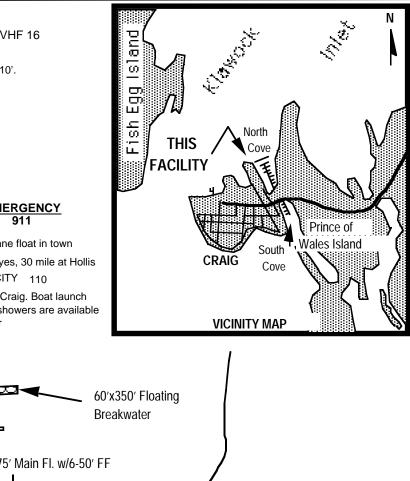
Latitude 55-28.667N Longitude 133-09.105W

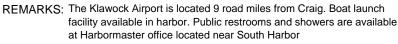


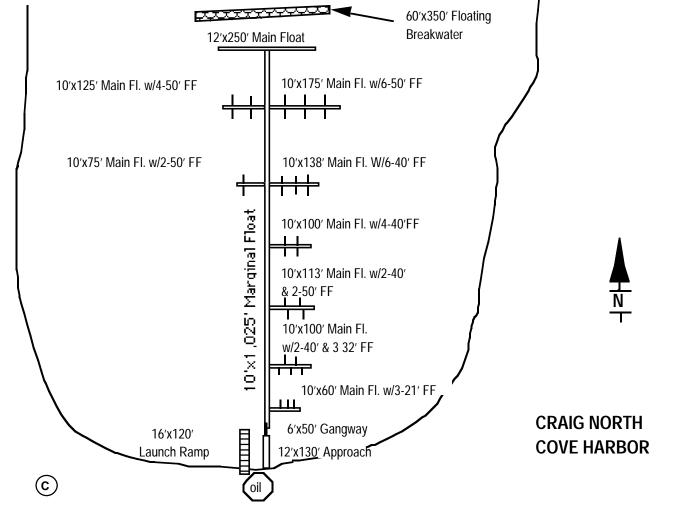
CRAIG NORTH COVE HARBOR



Latitude 55-28.685N Longitude 133-08.650W

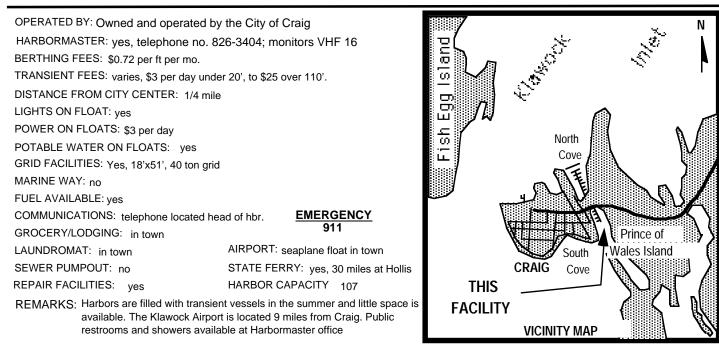




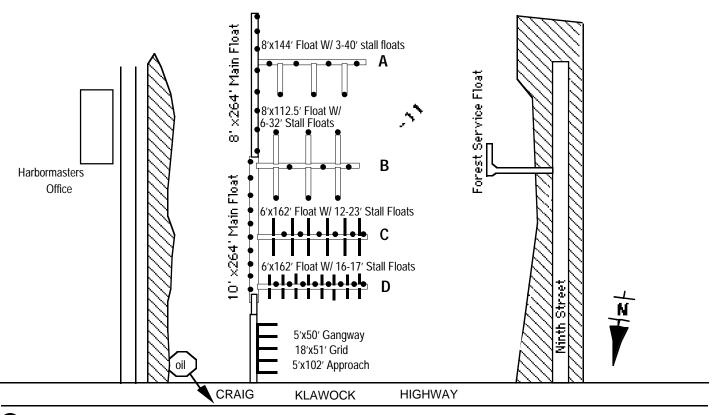


THE ALASKA HARBOR DIRECTORY CRAIG SOUTH COVE HARBOR

Latitude 55-28.505N Longitude 133-08.589W



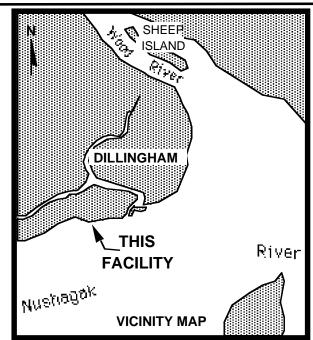
CRAIG SOUTH COVE HARBOR

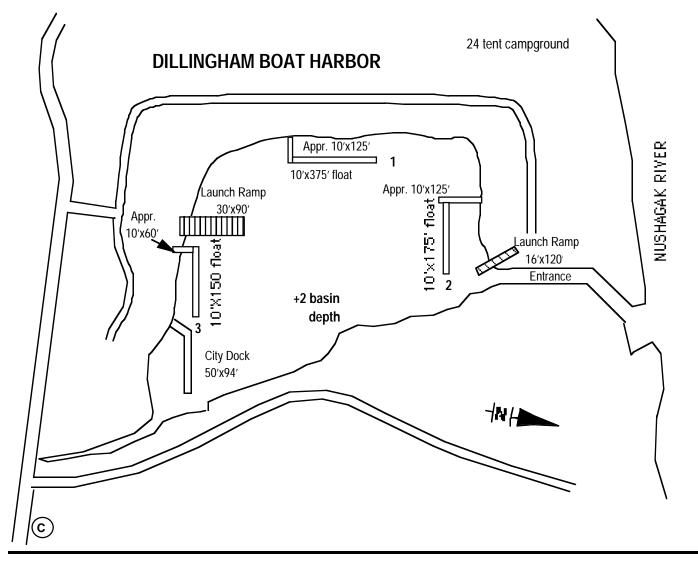


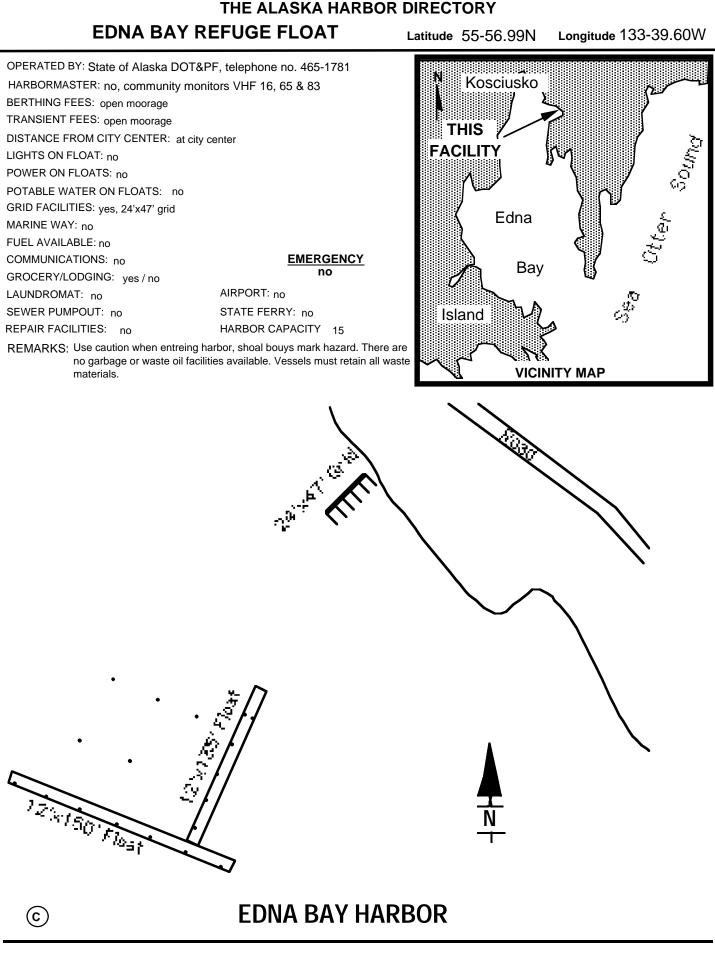


OPERATED BY: City of Dillingham HARBORMASTER: yes, telephone no. 842-1069, monitor VHF 16 BERTHING FEES: \$5 per ft. for season TRANSIENT FEES: \$25 per day DISTANCE FROM CITY CENTER: 1/4 mile LIGHTS ON FLOAT: no POWER ON FLOATS: no POTABLE WATER ON FLOATS: yes GRID FACILITIES: no MARINE WAY: no FUEL AVAILABLE: yes COMMUNICATIONS: telephone at harbor EMERGENCY 581-1233 GROCERY/LODGING: in town LAUNDROMAT: in town AIRPORT: yes, 2 miles SEWER PUMPOUT: no STATE FERRY: no REPAIR FACILITIES: ves HARBOR CAPACITY 40

REMARKS: Summer harbor only. Ice precludes winter use. Harbor dredged each year. Boat laucnh facility available in harbor.

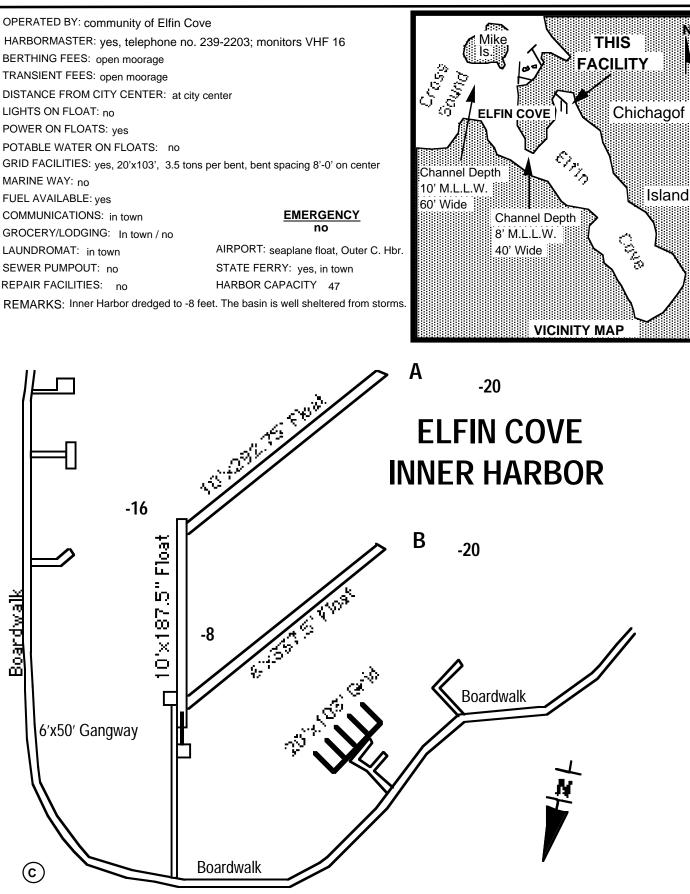






ELFIN COVE INNER HARBOR

Latitude 58-11.558N Longitude 136-20.679W



ELFIN COVE OUTER HARBOR

Latitude 58-11.745N Longitude 136-20.836W

erry,

VICINITY MAP

THIS

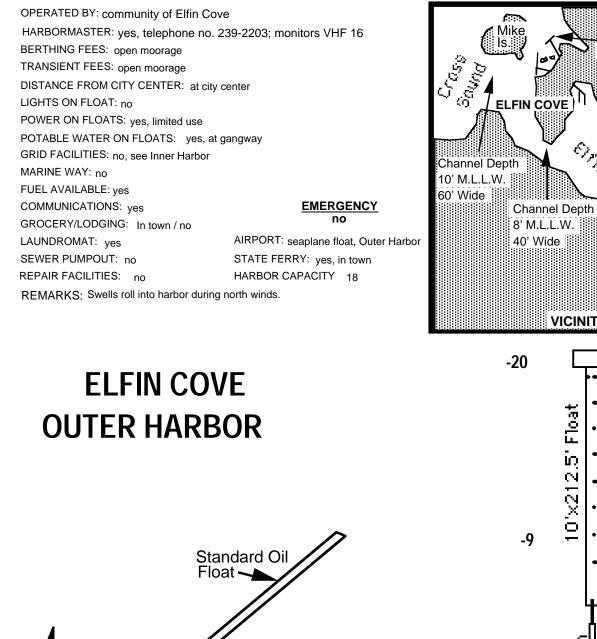
FACILITY

Chichagof

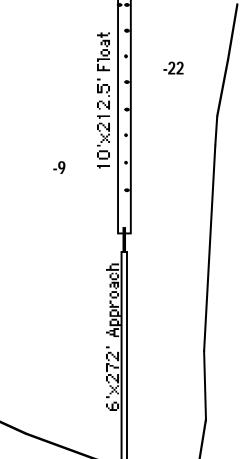
COMP.

16'x24' SPF

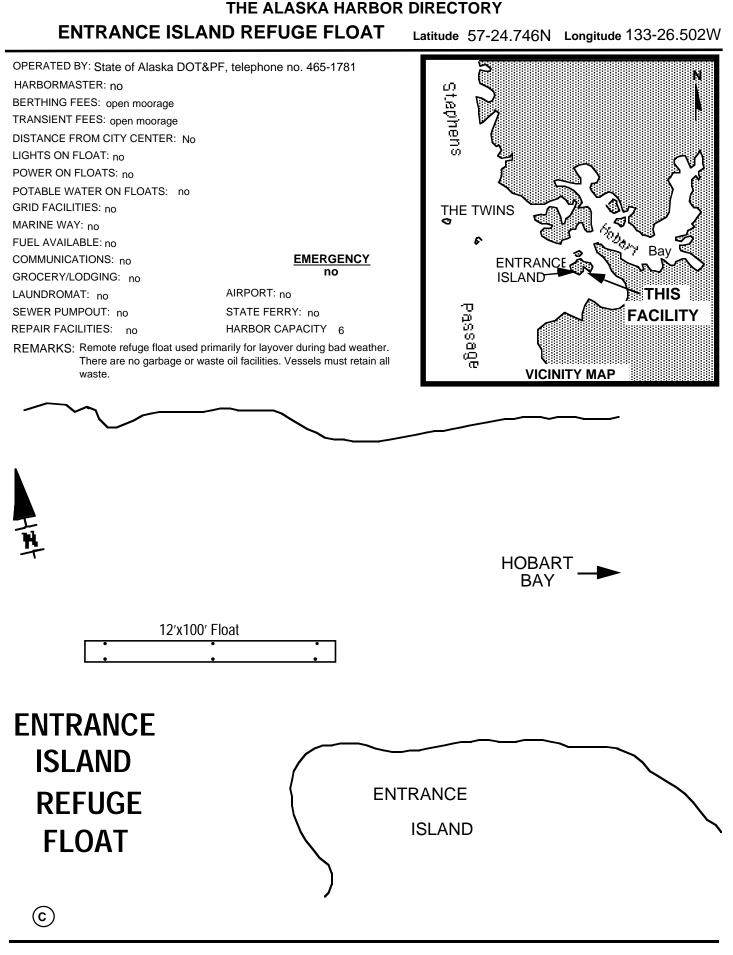
Island

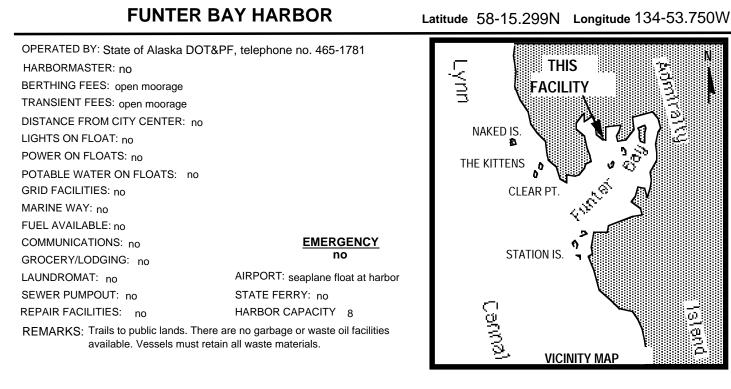


 \odot

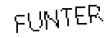


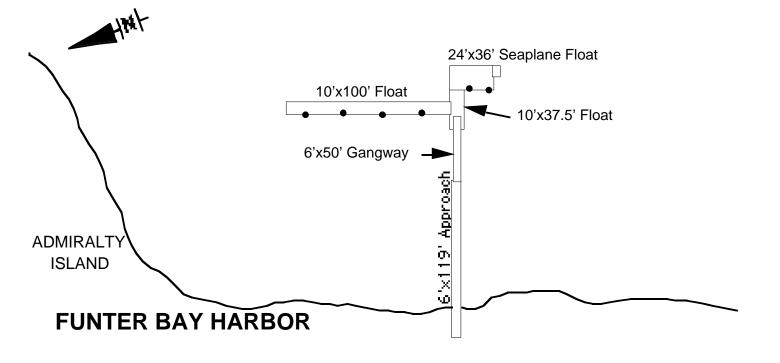
16



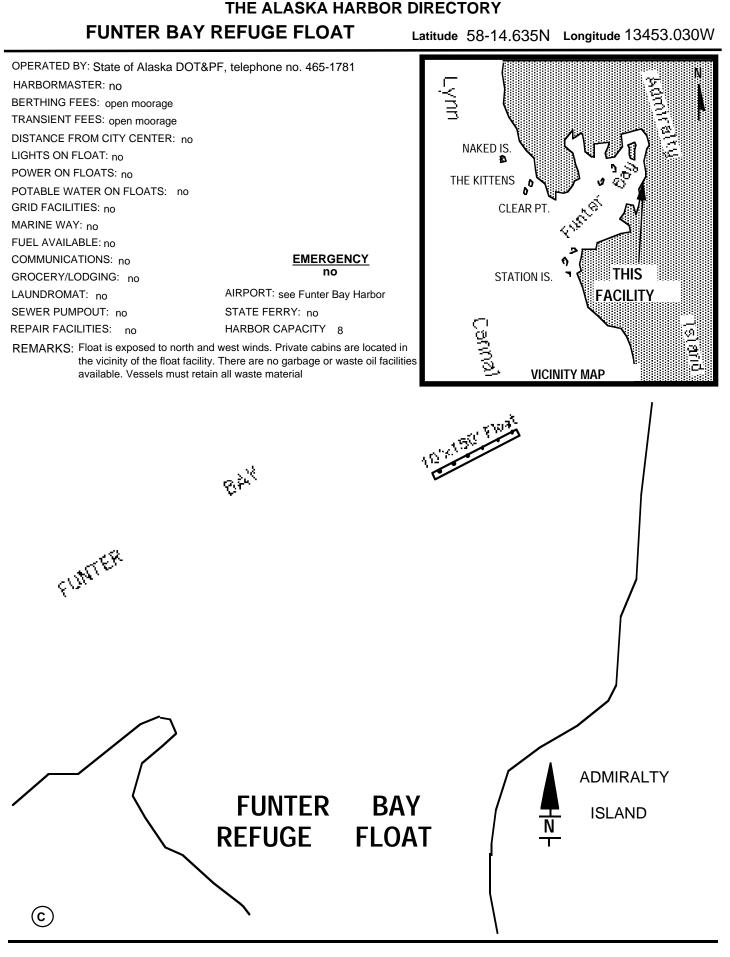


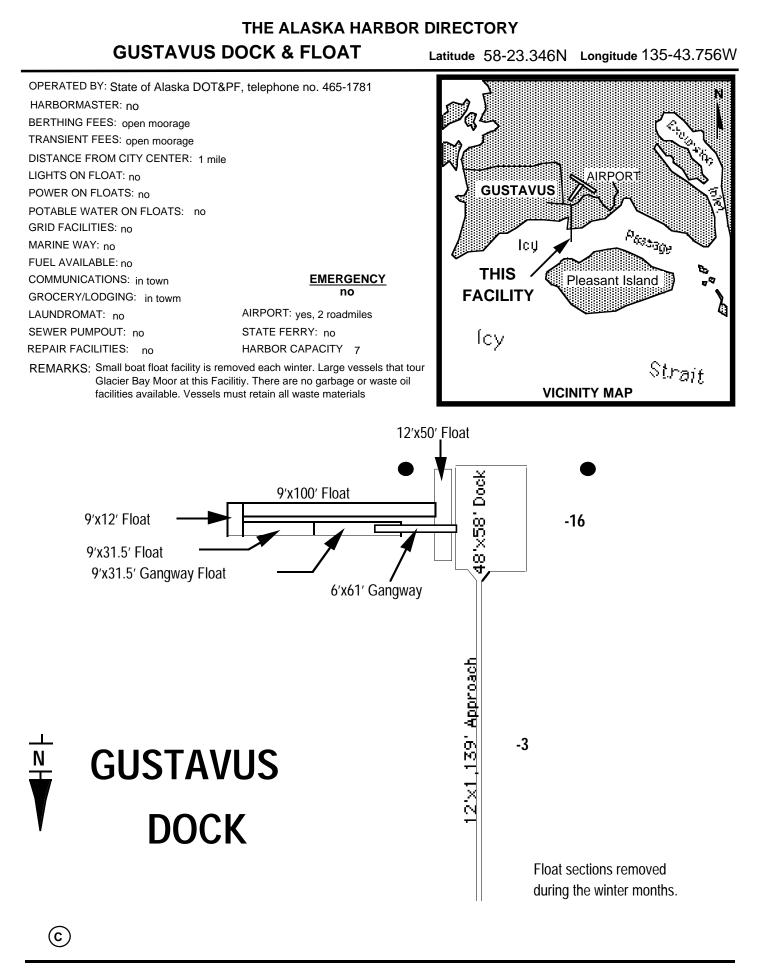







©



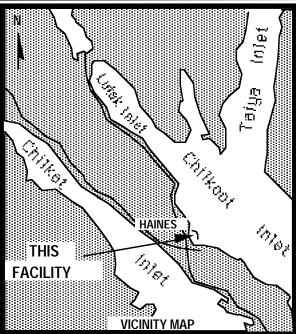


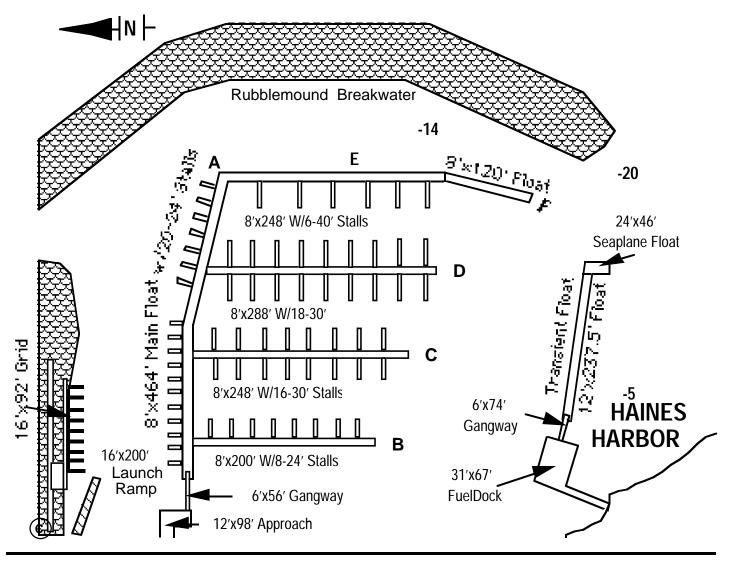
HAINES HARBOR

Latitude 59-13.980N Longitude 135-26.324W



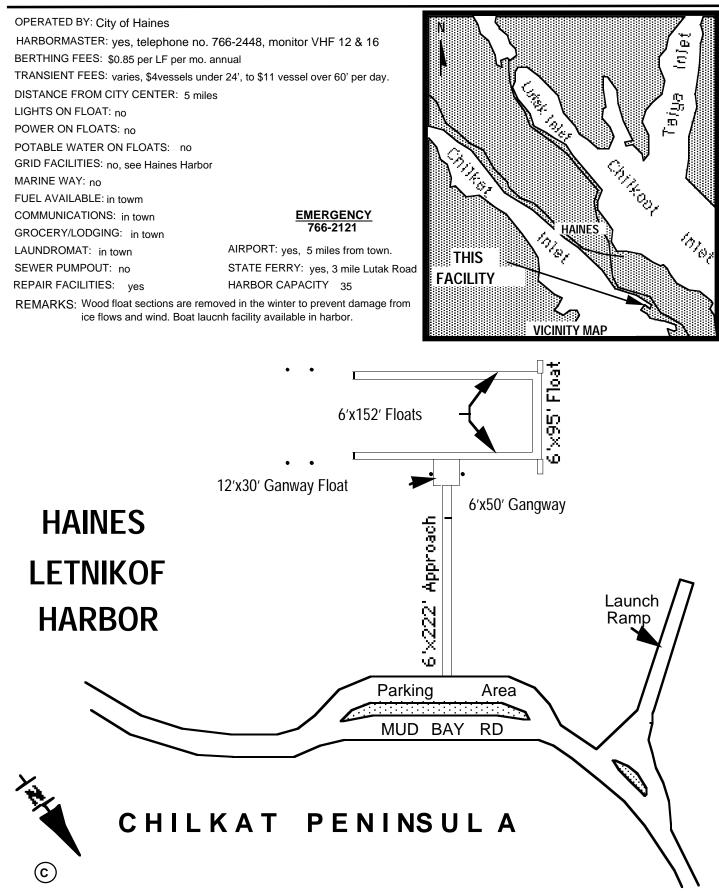
REMARKS: Boat launch facility available in harbor. 4000 lb hoist available on dock. Additional city owned launch ramp at Lutak Inlet, 4 miles north.





THE ALASKA HARBOR DIRECTORY HAINES LETNIKOF COVE FLOAT

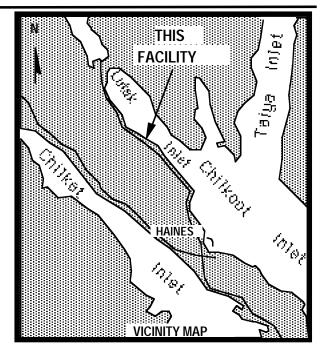
Latitude 59-10.408N Longitude 135-23.272W

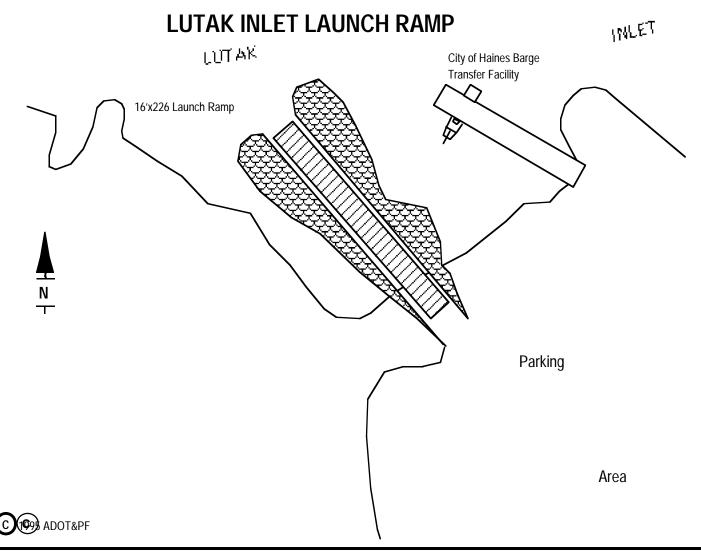


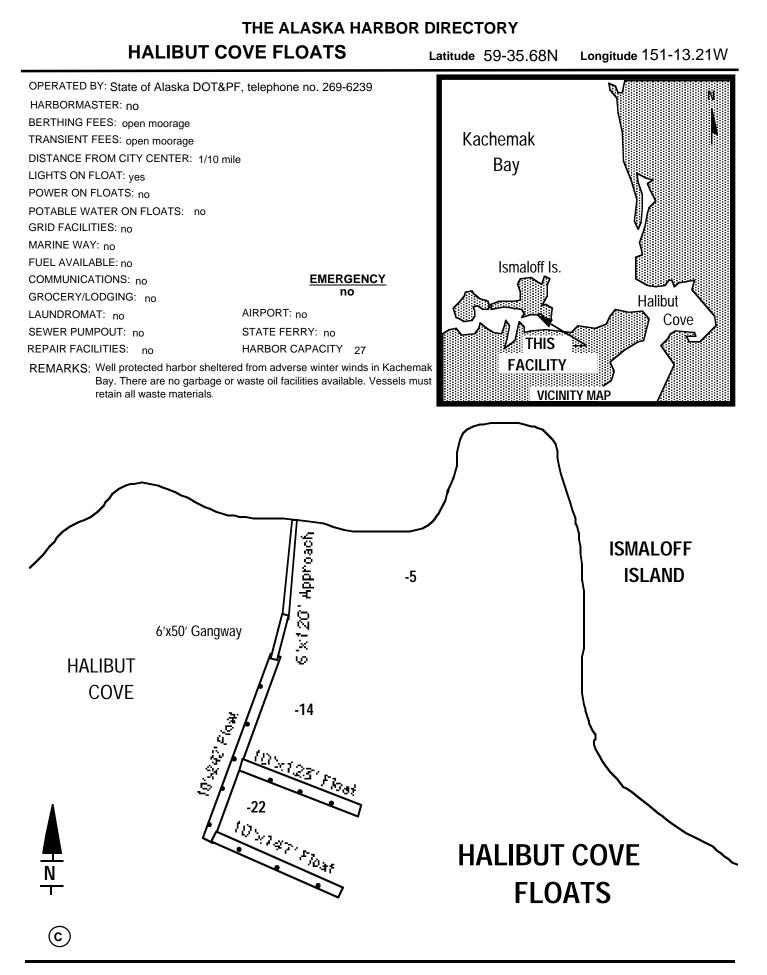
HAINES LUTAK INLET L R

OPERATED BY: City of Haines, owned by Dept. of F & G HARBORMASTER: telephone no. 766-2448, monitors VHF 12 & 16 BERTHING FEES: n/a TRANSIENT FEES: n/a DISTANCE FROM CITY CENTER: 6 miles LIGHTS ON FLOAT: no POWER ON FLOATS: no POTABLE WATER ON FLOATS: no GRID FACILITIES: see Haines Harbor MARINE WAY: no FUEL AVAILABLE: in town EMERGENCY 766-2121 COMMUNICATIONS: in town GROCERY/LODGING: in town LAUNDROMAT: in town AIRPORT: yes, 10 miles SEWER PUMPOUT: no STATE FERRY: yes, 1 mile REPAIR FACILITIES: yes HARBOR CAPACITY **REMARKS**:

Latitude 59-16.971N Longitude 135-28.105W







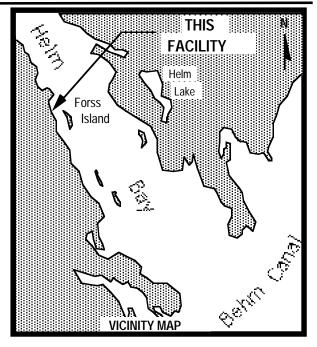
HELM BAY REFUGE FLOAT

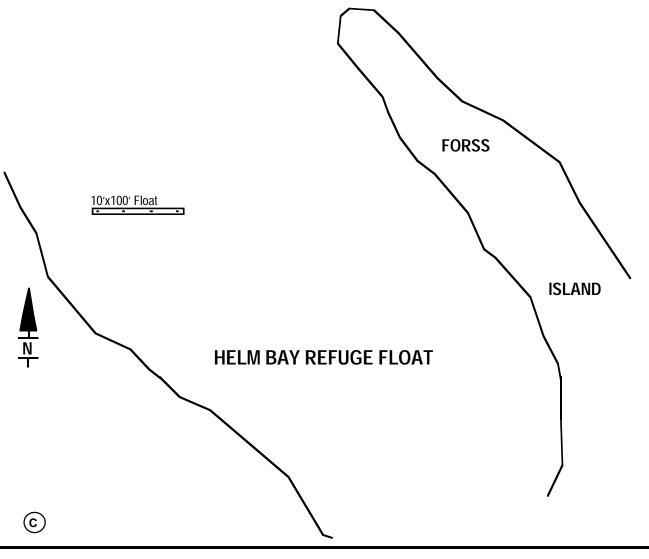
There are no garbage or waste oil facilities available. Vessels must

OPERATED BY: State of Alaska DOT&PF, telephone no. 465-1781 HARBORMASTER: no BERTHING FEES: open moorage TRANSIENT FEES: open moorage DISTANCE FROM CITY CENTER: No LIGHTS ON FLOAT: No POWER ON FLOATS: no POTABLE WATER ON FLOATS: no GRID FACILITIES: no MARINE WAY: no FUEL AVAILABLE: no COMMUNICATIONS: no EMERGENCY no GROCERY/LODGING: no LAUNDROMAT: no AIRPORT: no SEWER PUMPOUT: no STATE FERRY: no REPAIR FACILITIES: no HARBOR CAPACITY 5 REMARKS: Shallow moorage depth on inland side of float at extreme low tides.

retain all waste materials.

Latitude 55-37.887N Longitude 131-58.668W





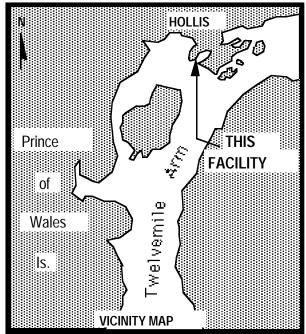
HOLLIS FLOAT

OPERATED BY: State of Alaska DOT&PF, telephone no. 465-1781 HARBORMASTER: no BERTHING FEES: open moorage TRANSIENT FEES: open moorage DISTANCE FROM CITY CENTER: 25 miles to Klawock and 30 miles to Craig LIGHTS ON FLOAT: no POWER ON FLOATS: no POTABLE WATER ON FLOATS: no GRID FACILITIES: yes MARINE WAY: no FUEL AVAILABLE: no COMMUNICATIONS: no EMERGENCY no GROCERY/LODGING: no LAUNDROMAT: no AIRPORT: Seaplane float at harbor STATE FERRY: yes, 1/2 mile SEWER PUMPOUT: no HARBOR CAPACITY 11 REPAIR FACILITIES: no

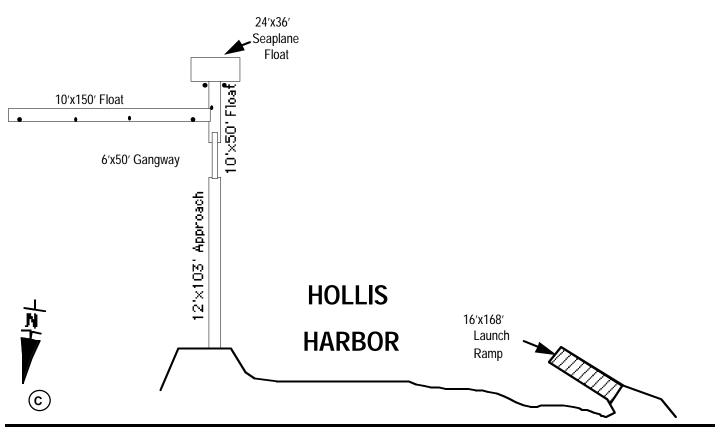
REMARKS: Well protected facility. There are no garbage or waste oil facilities available. Vessels must retain all waste materials. The Klawock Airport is located 25 road miles away.

HELM

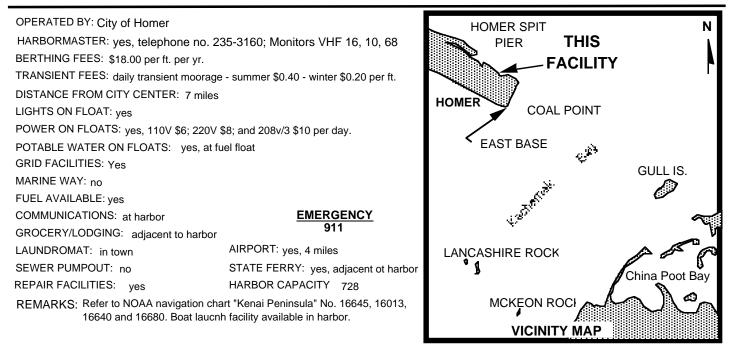
Latitude 55-28.918N Longitude 132-38.767W



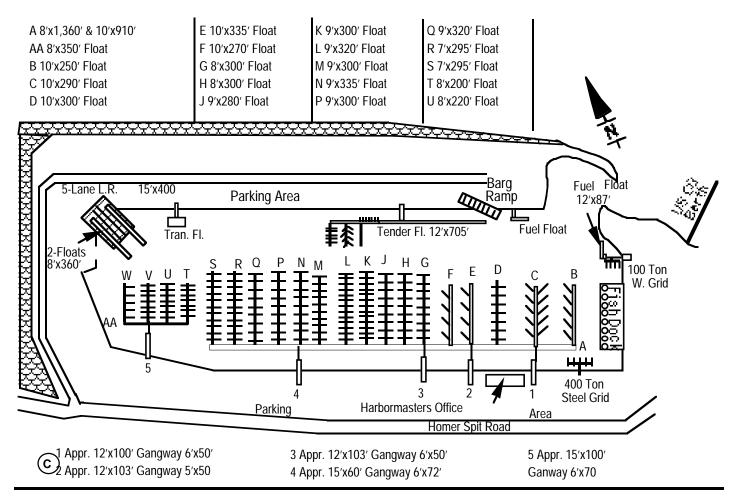
BAY



Latitude 59-36.220N Longitude 151-24.905W




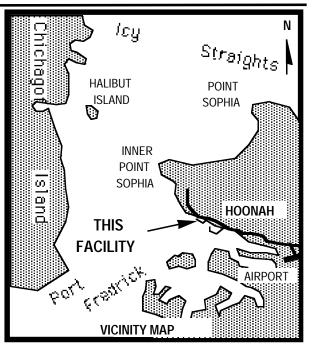
HOMER BOAT HARBOR



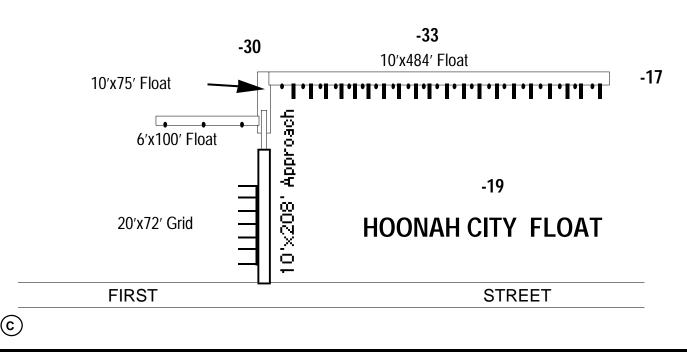
HOONAH CITY FLOAT

Latitude 58-06.669N Longitude 135-26.955W



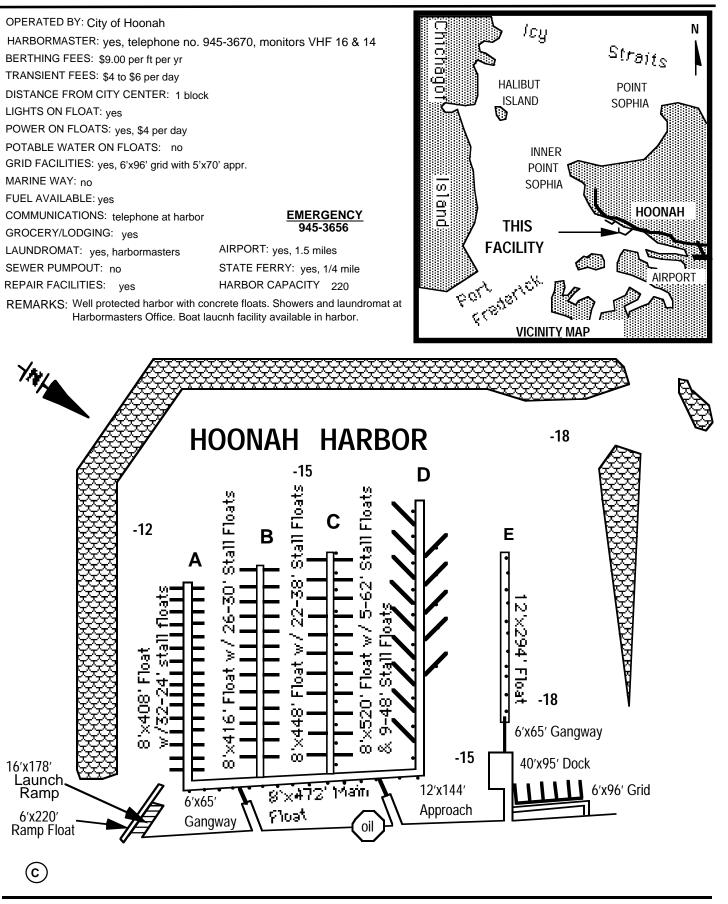






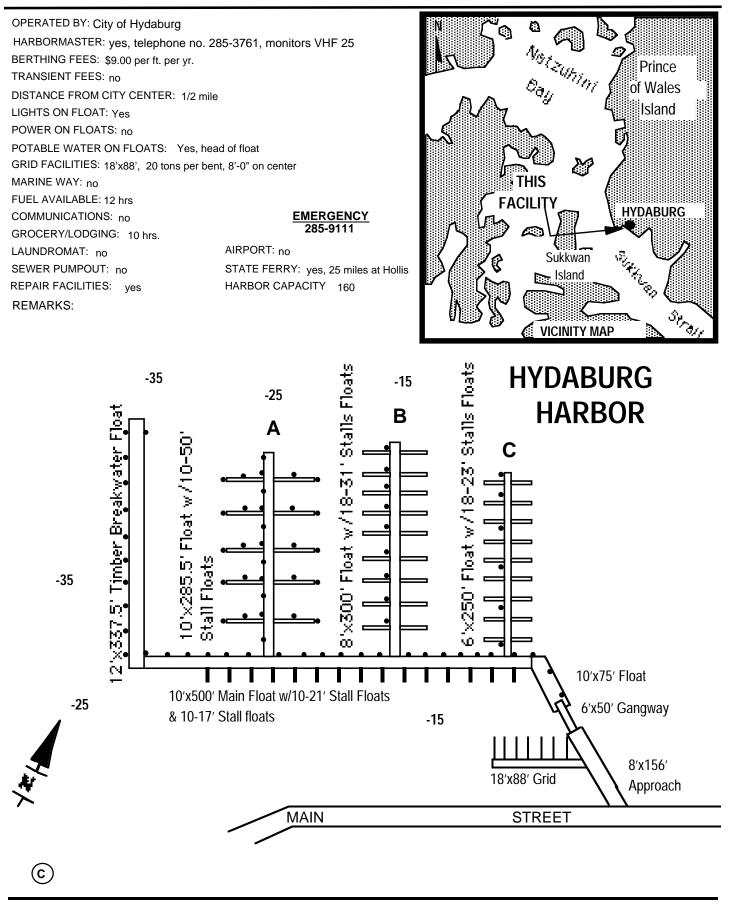
HOONAH HARBOR

Latitude 58-06.400N Longitude 13526.881W



HYDABURG HARBOR

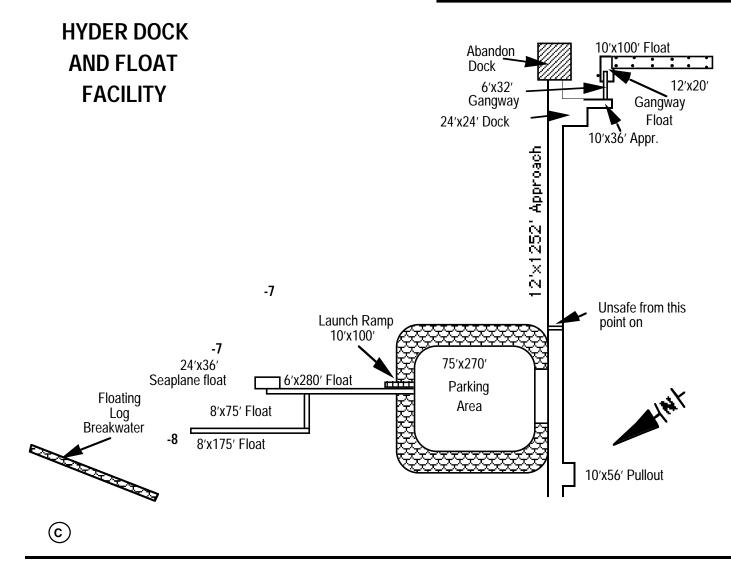
Latitude 55-12.667N Longitude 132-49.833W



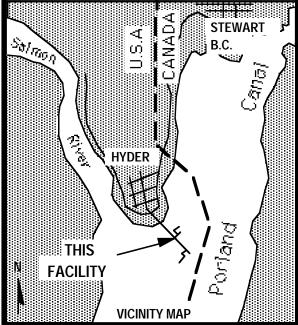
HYDER HARBOR

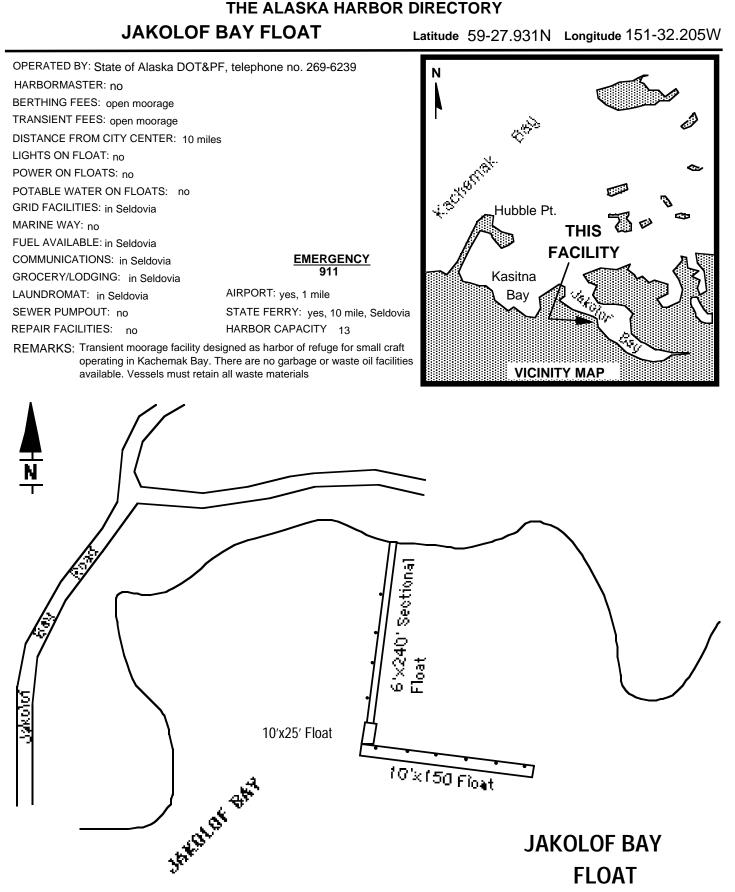
OPERATED BY: State of Alaska DOT&PF, telephone no. 465-1781 HARBORMASTER: no BERTHING FEES: open management TRANSIENT FEES: open management DISTANCE FROM CITY CENTER: 3/4 mile LIGHTS ON FLOAT: no POWER ON FLOATS: no POTABLE WATER ON FLOATS: no GRID FACILITIES: no MARINE WAY: no FUEL AVAILABLE: in Stewart B.C. EMERGENCY COMMUNICATIONS: in town (604)636-2722 GROCERY/LODGING: in town LAUNDROMAT: in town AIRPORT: yes, 3 miles in stewart B.C. STATE FERRY: yes, 1 mile in Stewart SEWER PUMPOUT: no REPAIR FACILITIES: no HARBOR CAPACITY 29 REMARKS: Emergency VHF 16 - Royal Canadian Mounted Police. Accomodations,

Taxi, hospital, & laundromat in Stewart B.C. There are no garbage or waste oil facilities. Boat launch facility in harbor



Latitude 55 54.364N Longitude 130 00.687W



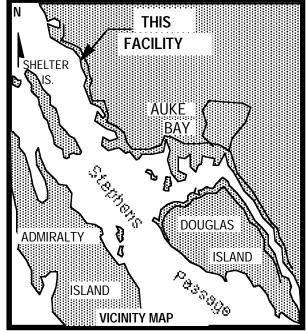


FLOAT

31

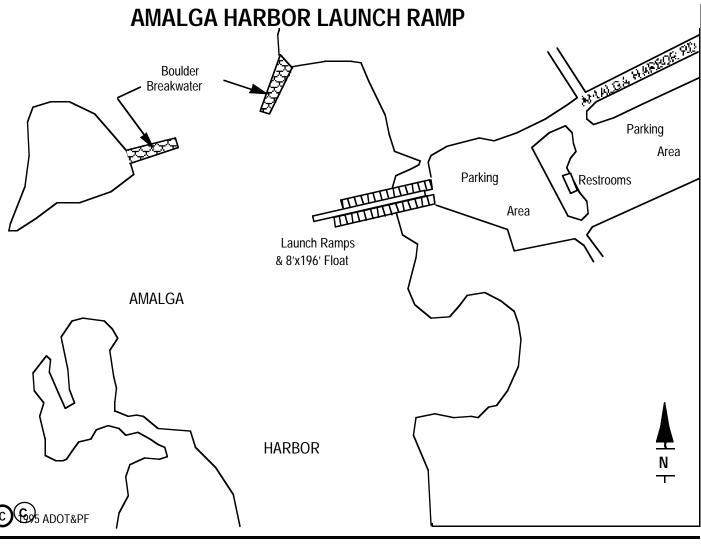
 \odot

Latitude 58-29.429N Longitude 134-47.387W



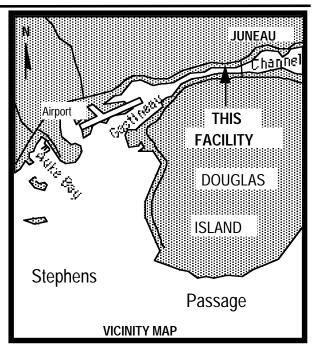
OPERATED BY: Owned and operated by the City & Borough of Juneau HARBORMASTER: telephone no. 586-5255; monitors VHF 16 & 73 BERTHING FEES: n/a TRANSIENT FEES: n/a DISTANCE FROM CITY CENTER: 26 miles north LIGHTS ON FLOAT: no POWER ON FLOATS: no POTABLE WATER ON FLOATS: no GRID FACILITIES: see Don Statter Hbr. MARINE WAY: in town FUEL AVAILABLE: in town EMERGENCY COMMUNICATIONS: in town 911 GROCERY/LODGING: in town AIRPORT: yes, 16 miles LAUNDROMAT: in town SEWER PUMPOUT: see Don Statter Hbr. STATE FERRY: 13 miles REPAIR FACILITIES: yes HARBOR CAPACITY

REMARKS: Paved turnaround area and a gravel parking lot for vehicles and boat trailers. <u>Caution</u>: Larger vessels should not use this launch ramp during a minus tide.



OPERATED BY: City of and Borough of Juneau HARBORMASTER: yes, telephone no. 586-5255, monitors VHF 16 & 73 BERTHING FEES: varies between \$14 and \$26 per ft. per yr. TRANSIENT FEES: \$0.25 per ft. per day DISTANCE FROM CITY CENTER: 1 mile LIGHTS ON FLOAT: yes POWER ON FLOATS: \$3 per day POTABLE WATER ON FLOATS: yes GRID FACILITIES: no MARINE WAY: yes, between Aurora and Harris Harbors FUEL AVAILABLE: several locations COMMUNICATIONS: yes, telephone at harbor EMERGENCY 911 GROCERY/LODGING: in town, in town AIRPORT: yes, 8 miles LAUNDROMAT: ves SEWER PUMPOUT: yes STATE FERRY: yes, 14 miles REPAIR FACILITIES: ves HARBOR CAPACITY 457 REMARKS: Night emergencies phone 586-5334, quarantine: local, 1 ton hoist is available at pier.

Latitude 58-18.262N Longitude 134-25.982W

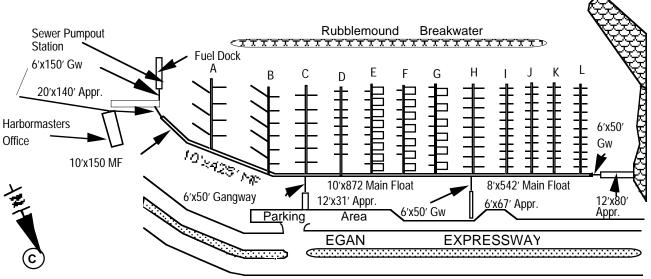


REF. TO N.O.A.A. CHART NO. 17315

AURORA HARBOR

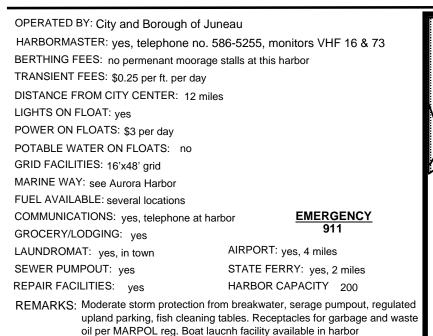
- A. 10'x212' Float w/4-62' Stalls, 2-87'
- Stalls, & 1-36' Stall Float w/Dolphin B. 10'x275' Float w/6-42' Stalls, &
- 5-62' Stall Floats.
- C. 10'x287' Float w/12-42' Stalls.
- D. 10'x287' Float w/16-36' Stalls.
- E. 10'x287' Float w/8-34' Stalls & 8 Boat Shelters
- F. 10'x287' Float w/8-34' Stalls & 7 Boat Shelters.

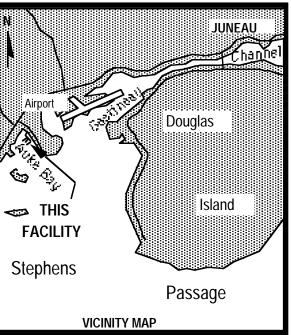
- G. 10'x287' Float w/9-32' Stalls & 6 Boat Shelters.
- H. 8'x275' Float w/18-32' Stalls.
- 6'x172' Float w/22-24' Stalls.
- J. 6'x272' Float w/22-24' Stalls.
- K. 6'x272' Float w/22-24' Stalls
- L. 6'x272' Float w/22-24' Stalls.



THE ALASKA HARBOR DIRECTORY JUNEAU DON STATTER HARBOR

Latitude 58-22.993N Longitude 134-38.877W

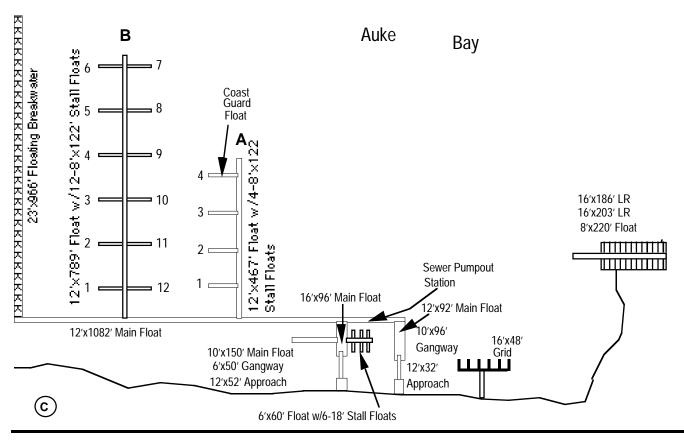




REF. TO N.O.A.A. CHART NO. 17315



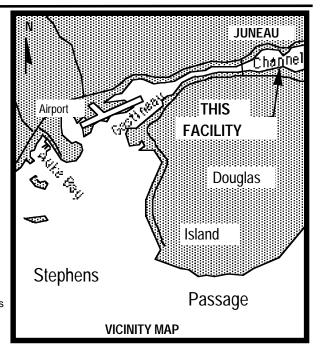


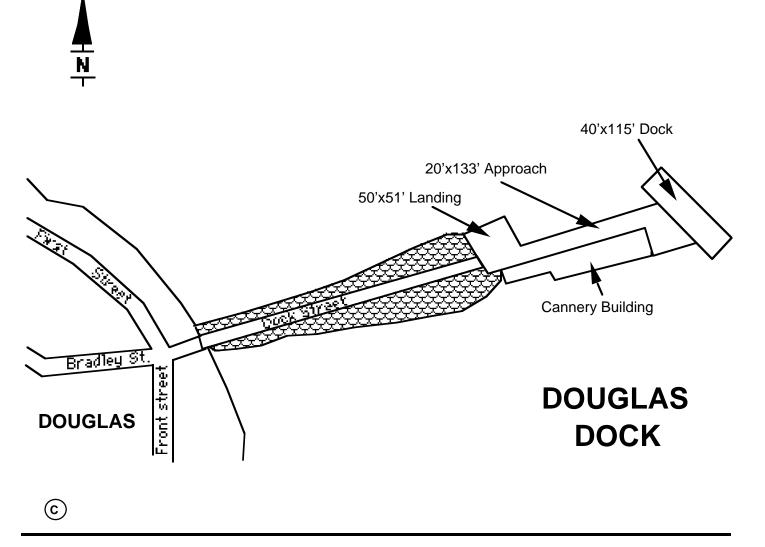


THE ALASKA HARBOR DIRECTORY JUNEAU DOUGLAS CITY DOCK

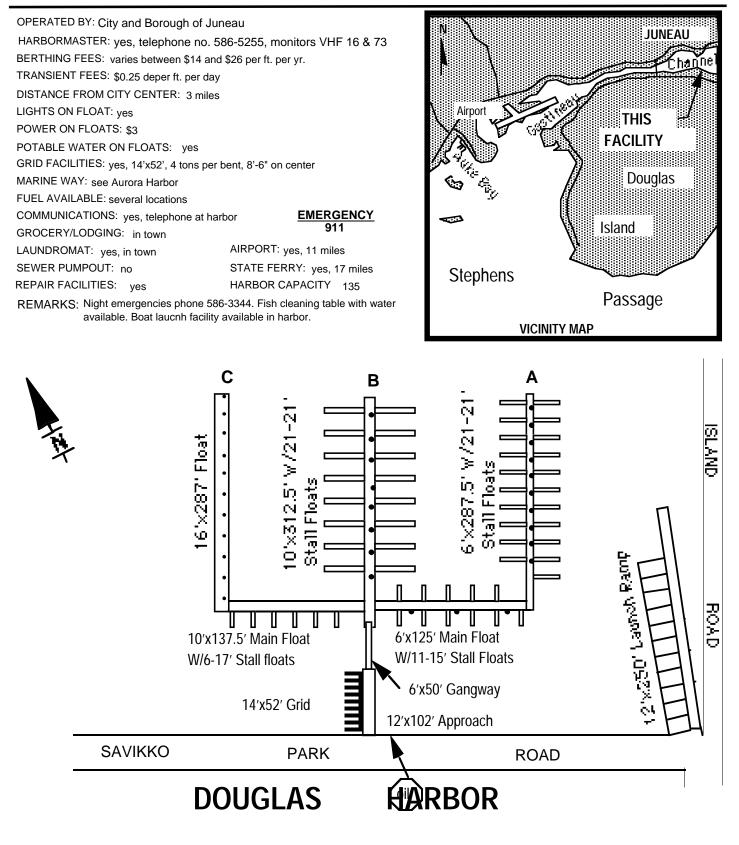
OPERATED BY: The City and Borough of Juneau HARBORMASTER: yes, telephone no. 586-5255, monitors VHF 16 & 73 BERTHING FEES: n/a TRANSIENT FEES: n/a DISTANCE FROM CITY CENTER: 3 miles LIGHTS ON FLOAT: yes POWER ON FLOATS: no POTABLE WATER ON FLOATS: yes GRID FACILITIES: see Douglas Harbor MARINE WAY: see Aurora Harbor FUEL AVAILABLE: several locations EMERGENCY COMMUNICATIONS: in town 911 GROCERY/LODGING: in town LAUNDROMAT: in town AIRPORT: yes, 11 miles SEWER PUMPOUT: see Auke Bay STATE FERRY: yes, 17 miles REPAIR FACILITIES: yes HARBOR CAPACITY REMARKS: Call harbormaster for information regarding availability of wharf facilities in the Juneau/Douglas vicinity.

Latitude 58-16.636N Longitude 134-23.264W





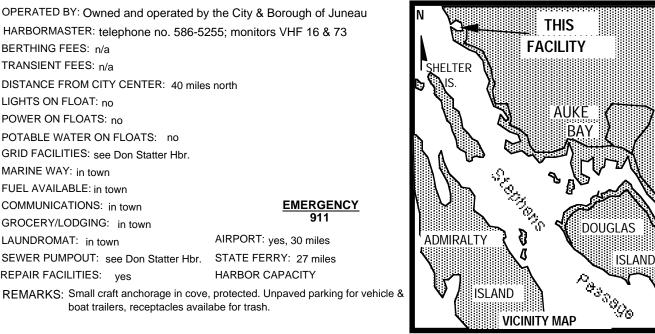
Latitude 58-16.551N Longitude 134-23.210W



 \odot

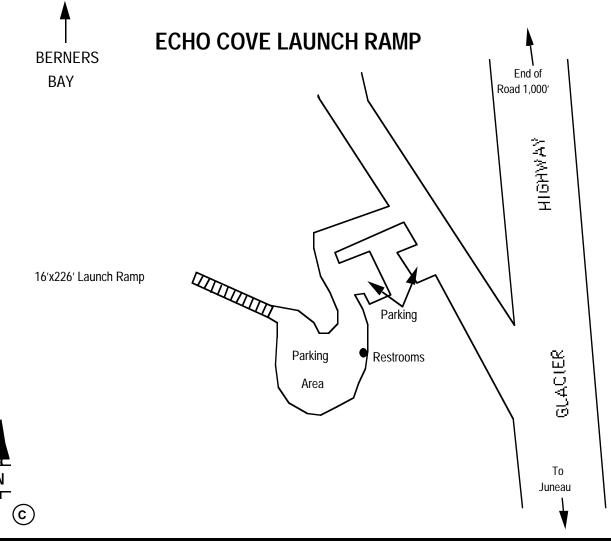
THE ALASKA HARBOR DIRECTORY JUNEAU ECHO COVE LAUNCH RAMP

Latitude 58-39,687N Longitude 134-54.544W



HARBORMASTER: telephone no. 586-5255; monitors VHF 16 & 73 BERTHING FEES: n/a TRANSIENT FEES: n/a DISTANCE FROM CITY CENTER: 40 miles north LIGHTS ON FLOAT: no POWER ON FLOATS: no POTABLE WATER ON FLOATS: no GRID FACILITIES: see Don Statter Hbr. MARINE WAY: in town FUEL AVAILABLE: in town EMERGENCY COMMUNICATIONS: in town GROCERY/LODGING: in town LAUNDROMAT: in town AIRPORT: yes, 30 miles SEWER PUMPOUT: see Don Statter Hbr. STATE FERRY: 27 miles REPAIR FACILITIES: yes HARBOR CAPACITY

REMARKS: Small craft anchorage in cove, protected. Unpaved parking for vehicle & boat trailers, receptacles availabe for trash.



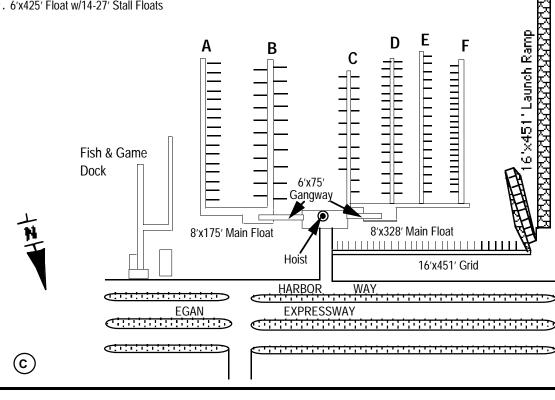
JUNEAU HARRIS HARBOR

OPERATED BY: City and Borough of Juneau HARBORMASTER: yes, telephone no. 586-5255, monitors VHF 16 & 73 BERTHING FEES: varies between \$14 and \$26 per ft. per yr. TRANSIENT FEES: \$0.25 per ft. per day DISTANCE FROM CITY CENTER: 1 mile LIGHTS ON FLOAT: yes POWER ON FLOATS: \$3 per day POTABLE WATER ON FLOATS: yes GRID FACILITIES: yes, 16'x451', 5 tons per bent, 8'-0" on center MARINE WAY: see Aurora Harbor FUEL AVAILABLE: several locations COMMUNICATIONS: telephone at harbor EMERGENCY 911 GROCERY/LODGING: in town LAUNDROMAT: in town AIRPORT: yes, 8 miles SEWER PUMPOUT: no STATE FERRY: yes, 14 miles HARBOR CAPACITY 275 REPAIR FACILITIES: ves

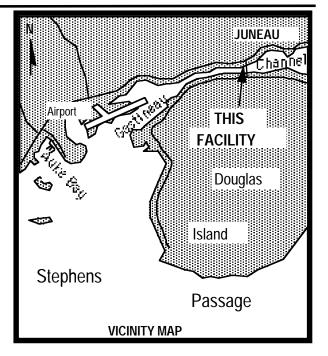
REMARKS: Night emergency phone 586-5334, Quarantine: local, 1 ton hoist available at pier. Boat laucnh facility available in harbor.

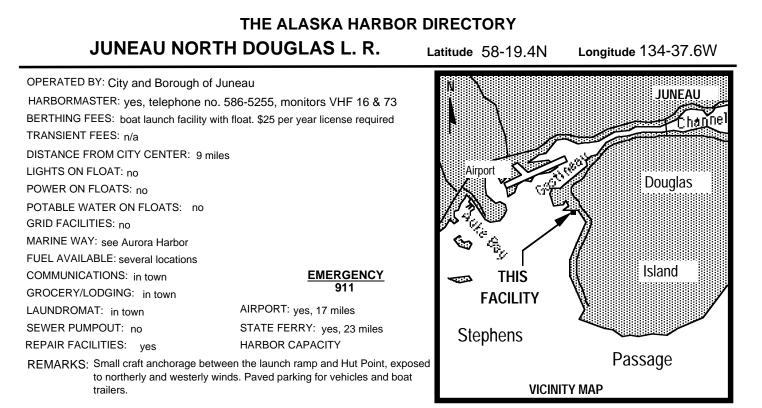
HARRIS HARBOR

- A. 10'x412' Float w/12-23' Stall Floats
- B. 10'x337' Float w/21-32' Stall Floats
- C. 8'x362' Float w/20-32' Stall Floats
- D. 6'x412' Float w/32-23' Stall Floats
- E. 6'x425' Float w/17-24' Stall Floats
- F. 6'x425' Float w/14-27' Stall Floats

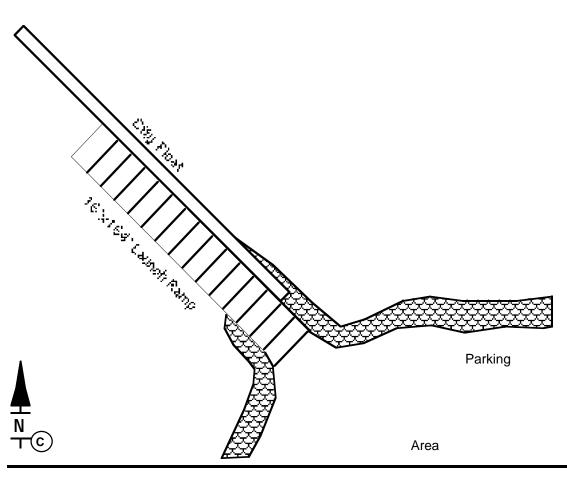


Latitude 58-18.043N Longitude 134-25.728W





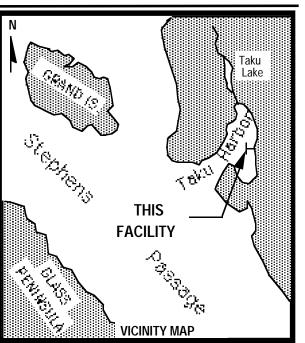
NORTH DOUGLAS LAUNCH RAMP



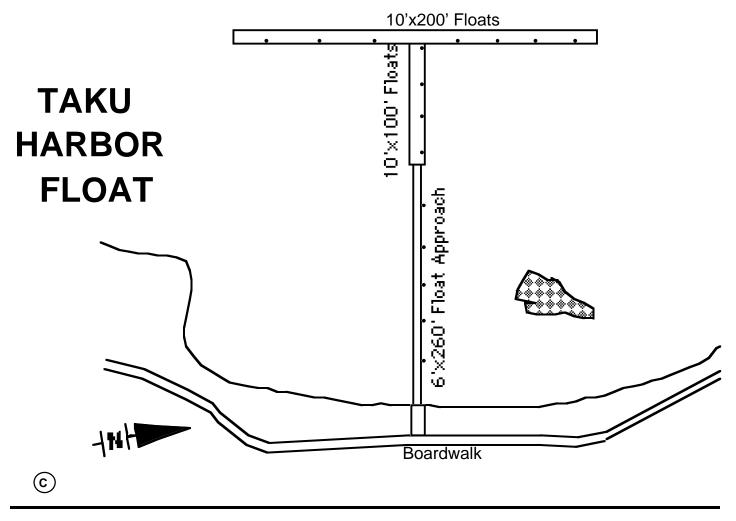
JUNEAU TAKU HARBOR

Latitude 58-04.108N Longitude 134-00.735W

OPERATED BY: State of Alaska DOT&PF, telephone no. 465-1781 HARBORMASTER: no BERTHING FEES: open moorage TRANSIENT FEES: open moorage DISTANCE FROM CITY CENTER: 20 miles by water LIGHTS ON FLOAT: no POWER ON FLOATS: no POTABLE WATER ON FLOATS: no GRID FACILITIES: no MARINE WAY: no FUEL AVAILABLE: no EMERGENCY COMMUNICATIONS: no no GROCERY/LODGING: no LAUNDROMAT: no AIRPORT: no SEWER PUMPOUT: no STATE FERRY: no HARBOR CAPACITY 18 REPAIR FACILITIES: no REMARKS: This harbor is unprotected from southeast winds. There are no garbage or waste oil facilities available. Vessels must retain all waste material.

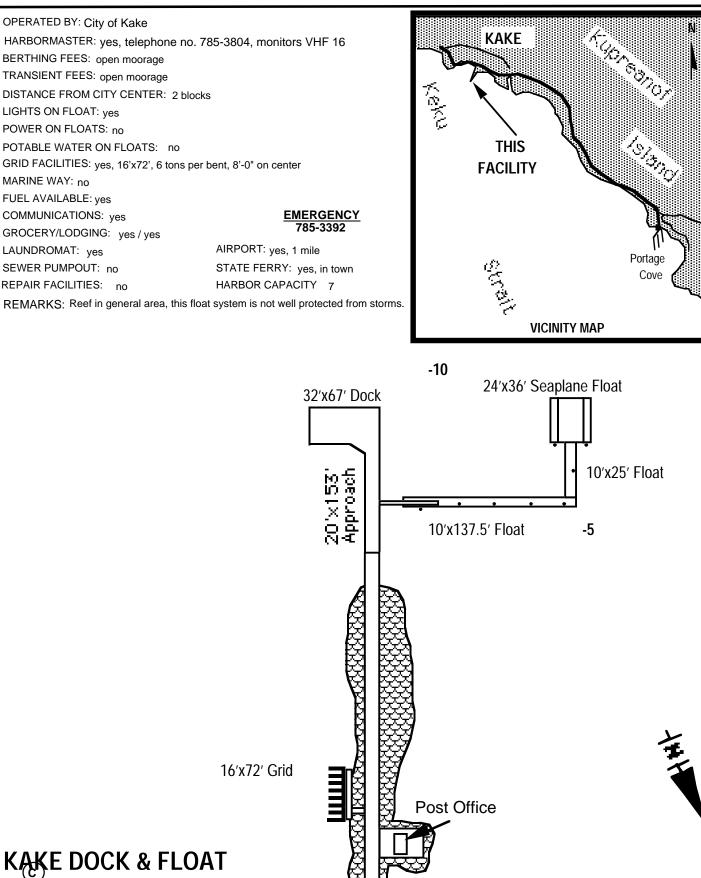






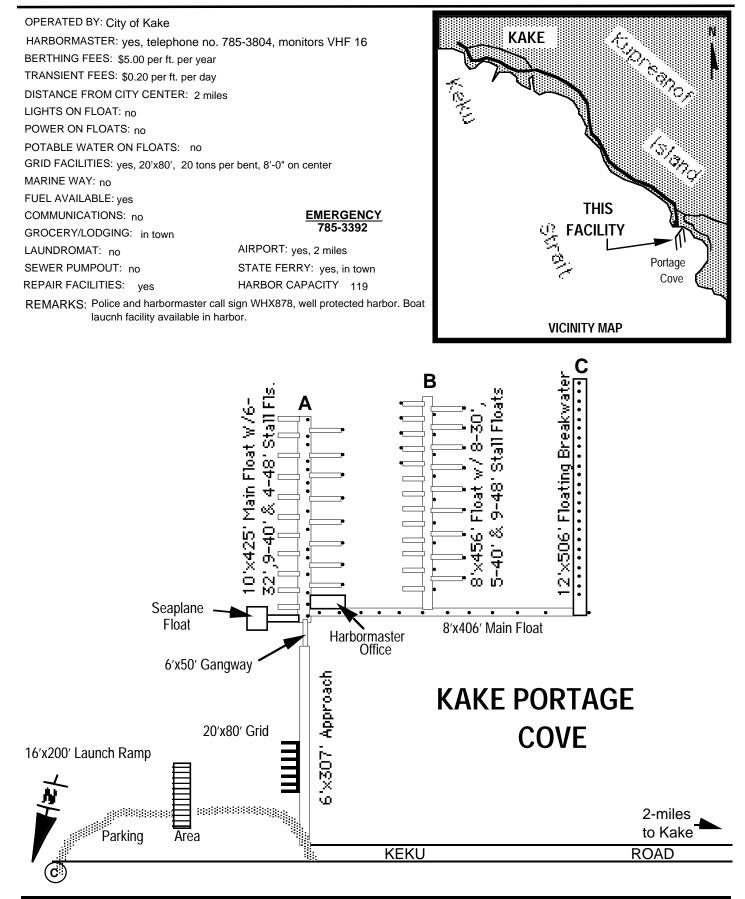
KAKE DOCK AND FLOAT

Latitude 56-58.352N Longitude 133-56.735W



THE ALASKA HARBOR DIRECTORY KAKE PORTAGE COVE HARBOR

Latitude 56-56.780N Longitude 133-53.826W

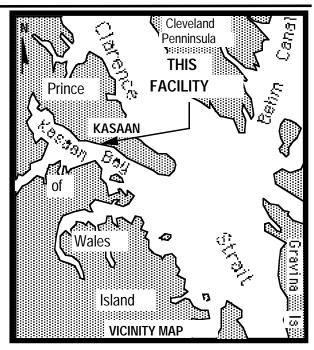


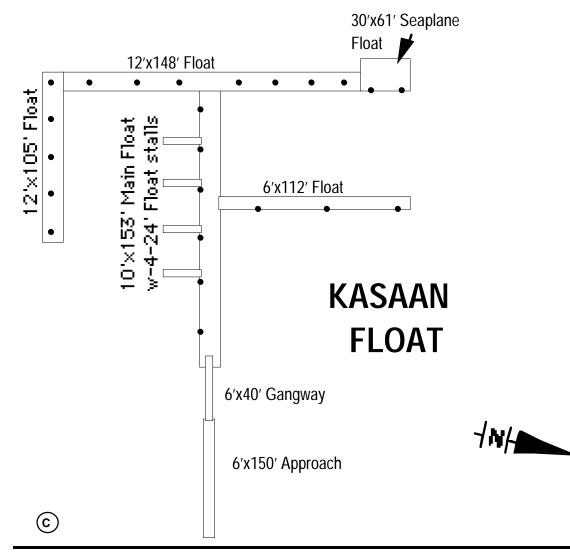
KASAAN FLOAT

Latitude 55-32.217N Longitude 132-23.910W

OPERATED BY: State of Alaska DOT&PF, telephone no. 465-1781 HARBORMASTER: no, community monitors VHF 16 & 68 BERTHING FEES: \$1 per month vessels under 30'; \$3 30' to 50'; and \$5 over 50' TRANSIENT FEES: \$10 per day vessels under 50'; \$20 over 50' DISTANCE FROM CITY CENTER: at city center LIGHTS ON FLOAT: no POWER ON FLOATS: no POTABLE WATER ON FLOATS: no GRID FACILITIES: no MARINE WAY: no FUEL AVAILABLE: no EMERGENCY COMMUNICATIONS: no 542-2233 GROCERY/LODGING: ves LAUNDROMAT: no AIRPORT: seaplane float at harbor SEWER PUMPOUT: no STATE FERRY: no REPAIR FACILITIES: no HARBOR CAPACITY 10

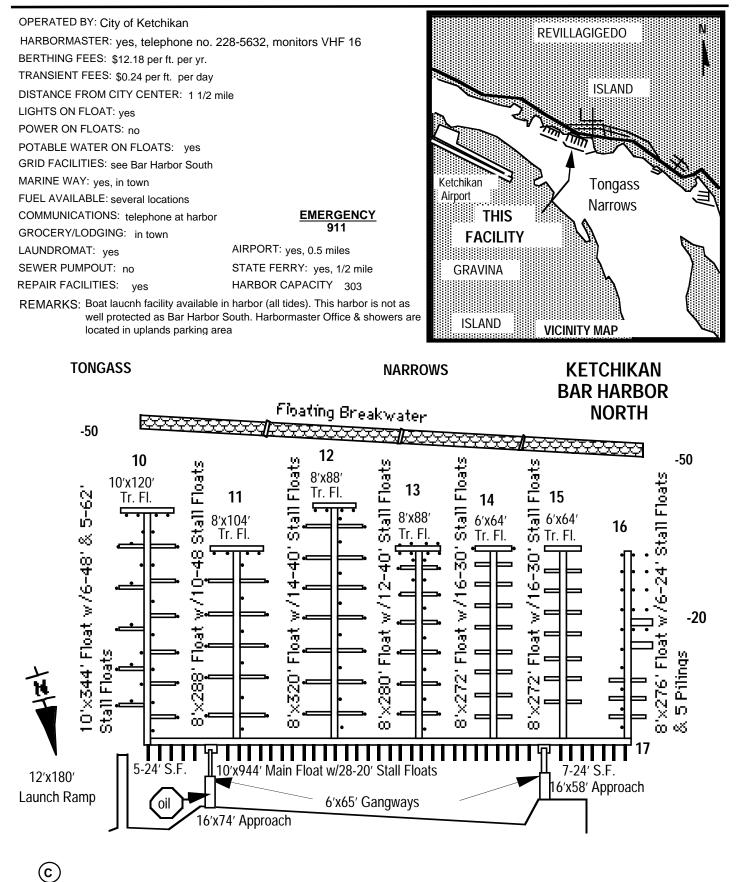
REMARKS: This facility is exposed to southwesterly winds. A floating concrete breakwater float provides some protection.





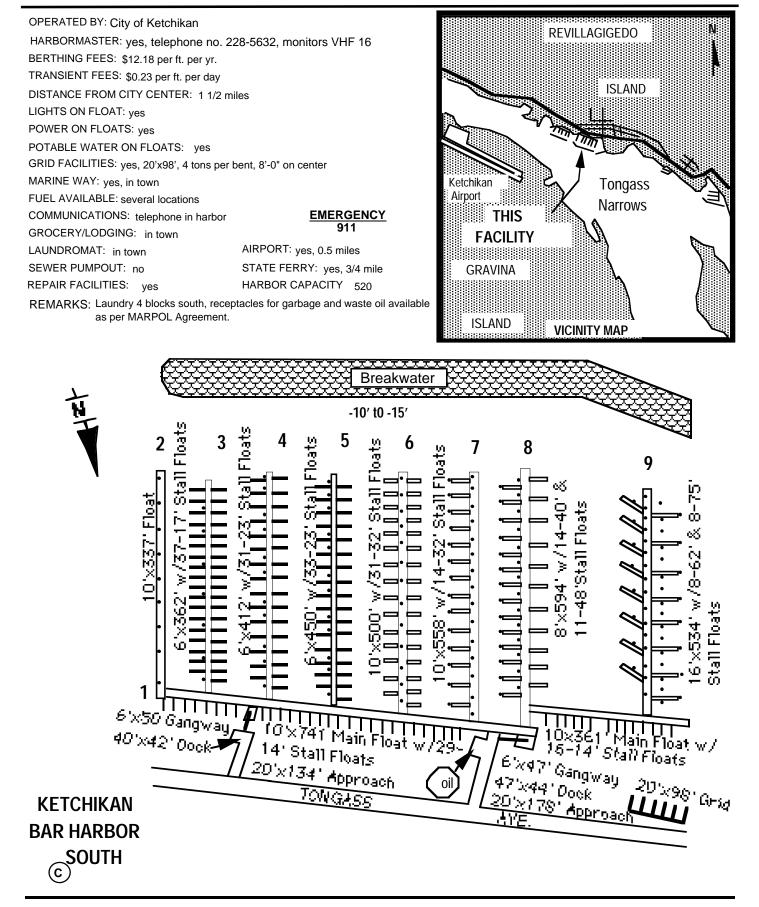
THE ALASKA HARBOR DIRECTORY KETCHIKAN BAR HARBOR NORTH

Latitude 55-20.979N Longitude 131-41.082



KETCHIKAN BAR HARBOR SOUTH

Latitude 55-20.979N Longitude 131-41.082W



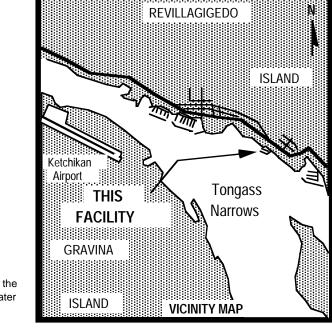
KETCHIKAN CITY FLOAT

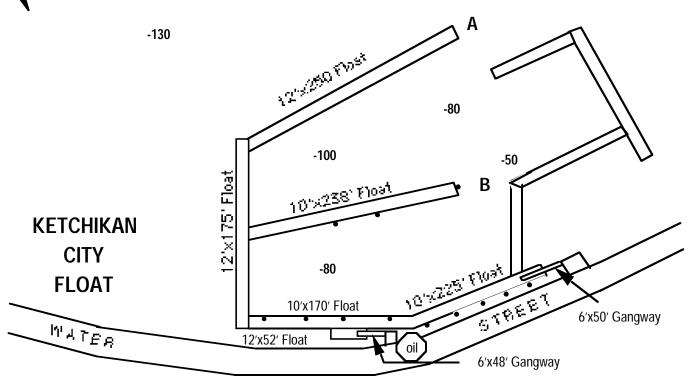
OPERATED BY: Owned and Operated by City of Ketchikan HARBORMASTER: yes, telephone no. 228-5632, monitors VHF 16 BERTHING FEES: \$12.18 per ft. per yr. TRANSIENT FEES: \$0.24 per ft. per day DISTANCE FROM CITY CENTER: 1/2 mile LIGHTS ON FLOAT: yes POWER ON FLOATS: ves POTABLE WATER ON FLOATS: yes GRID FACILITIES: see Thomas Basin or Bar Harbor MARINE WAY: yes, Refuge Cove FUEL AVAILABLE: several locations EMERGENCY COMMUNICATIONS: telephone at harbor 911 GROCERY/LODGING: in town LAUNDROMAT: in town AIRPORT: yes 1.8 miles SEWER PUMPOUT: yes STATE FERRY: yes, 1.5 miles REPAIR FACILITIES: ves HARBOR CAPACITY 45

REMARKS: This is primaryily a transient facility. Receptacles are available for the disposal of garbage and waste oil. This is an unprotected deep water facility. Vessels must contact harbormaster.

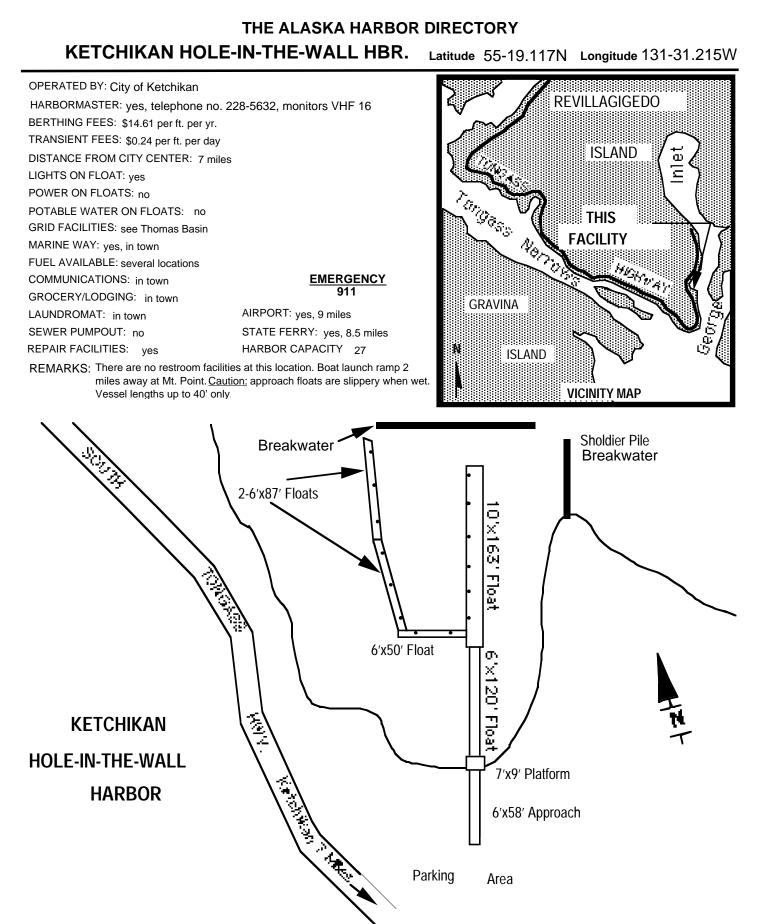
THE REAL PROPERTY AND A DECEMBER OF A DECEMB

 \odot





Latitude 55-20.597N Longitude 131-39.119W



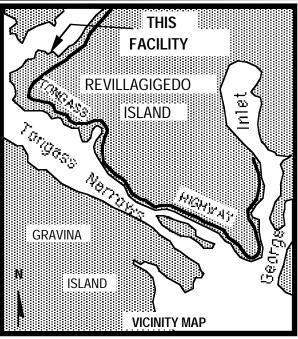
45

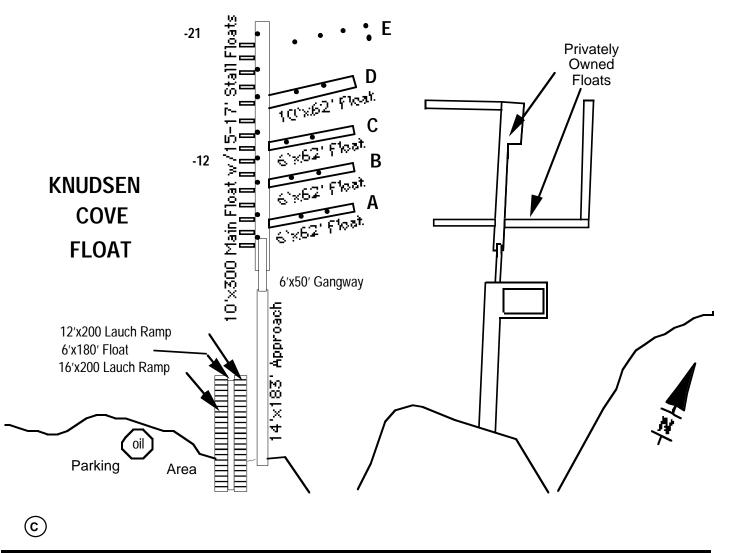
 \odot

THE ALASKA HARBOR DIRECTORY KETCHIKAN KNUDSEN COVE HARBOR Latitude 55-28,385N Longitude 131-47.929W

OPERATED BY: City of Ketchikan HARBORMASTER: yes, telephone no. 228-5632, monitors VHF 16 BERTHING FEES: \$14.61 per ft. per yr. TRANSIENT FEES: \$0.24 per ft. per day DISTANCE FROM CITY CENTER: 14 miles LIGHTS ON FLOAT: yes POWER ON FLOATS: no POTABLE WATER ON FLOATS: no GRID FACILITIES: see Bar Harbor South MARINE WAY: in town FUEL AVAILABLE: several locations EMERGENCY COMMUNICATIONS: in town 911 GROCERY/LODGING: in town LAUNDROMAT: in town AIRPORT: 14 miles SEWER PUMPOUT: no STATE FERRY: yes, 13.5 miles REPAIR FACILITIES: ves HARBOR CAPACITY 54

REMARKS: Launch ramp facility available in harbor (all tides). large uplands parking are for vehicles and boat trailers. Vessels up to 40' only.





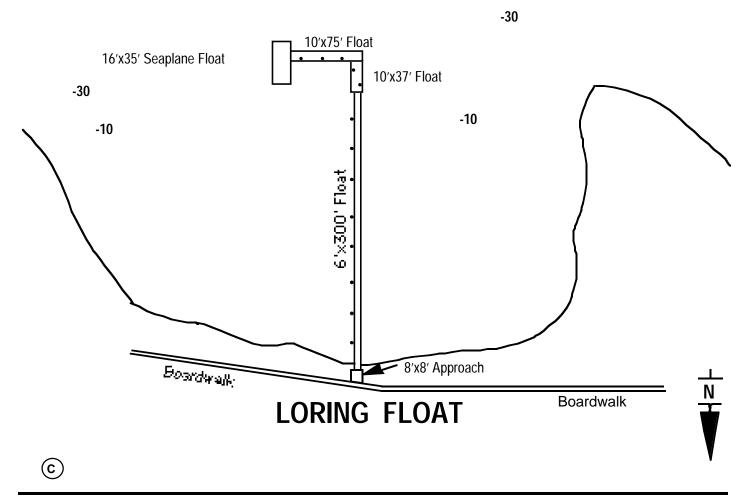
KETCHIKAN LORING FLOAT

OPERATED BY: State of Alaska DOT&PF, telephone no. 465-1781 HARBORMASTER: no BERTHING FEES: open moorage TRANSIENT FEES: open moorage DISTANCE FROM CITY CENTER: at city center LIGHTS ON FLOAT: no POWER ON FLOATS: no POTABLE WATER ON FLOATS: no GRID FACILITIES: no MARINE WAY: no FUEL AVAILABLE: no EMERGENCY COMMUNICATIONS: no no GROCERY/LODGING: no LAUNDROMAT: no AIRPORT: no SEWER PUMPOUT: no STATE FERRY: no HARBOR CAPACITY 10 REPAIR FACILITIES: no

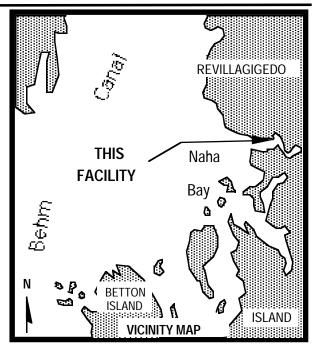
REMARKS: Float exposed to high seas during southwesterly winds. There are no garbage or waste oil facilities available. Vessels must retain all waste materials.

NAHA

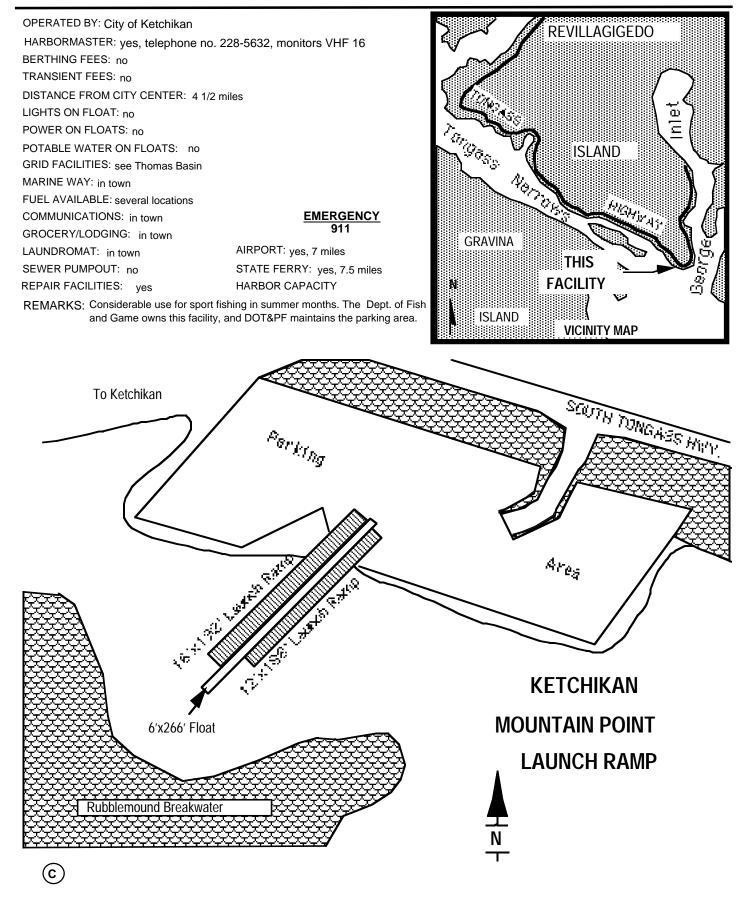
BAY



Latitude 55-35.982N Longitude 131-38.000W







KETCHIKAN RYUS FLOAT

OPERATED BY: City of Ketchikan HARBORMASTER: yes, telephone no. 228-5632, monitors VHF 16 BERTHING FEES: no permenant moorage TRANSIENT FEES: \$0.24 per ft. per day DISTANCE FROM CITY CENTER: at city center LIGHTS ON FLOAT: yes POWER ON FLOATS: no POTABLE WATER ON FLOATS: no GRID FACILITIES: see Thomas Basin MARINE WAY: in town FUEL AVAILABLE: several locations COMMUNICATIONS: telephone near float EMERGENCY 911 GROCERY/LODGING: in town LAUNDROMAT: in town AIRPORT: yes, 1.8 miles SEWER PUMPOUT: no STATE FERRY: yes, 1.5 miles REPAIR FACILITIES: yes HARBOR CAPACITY

REMARKS: Rest room facilities avialable at business district.

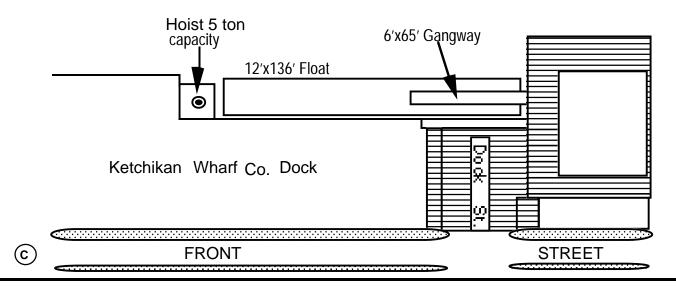


Ketchikan Airport Tongass THIS Narrows FACILITY GRAVINA ISLAND VICINITY MAP **KETCHIKAN**

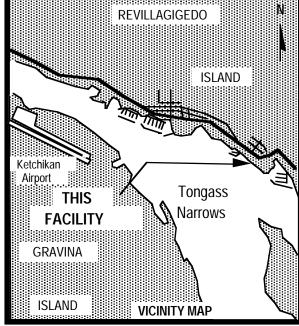
RYUS FLOAT

TONGASS

NARROWS



Latitude 55-20.49N Longitude 131-38.875W



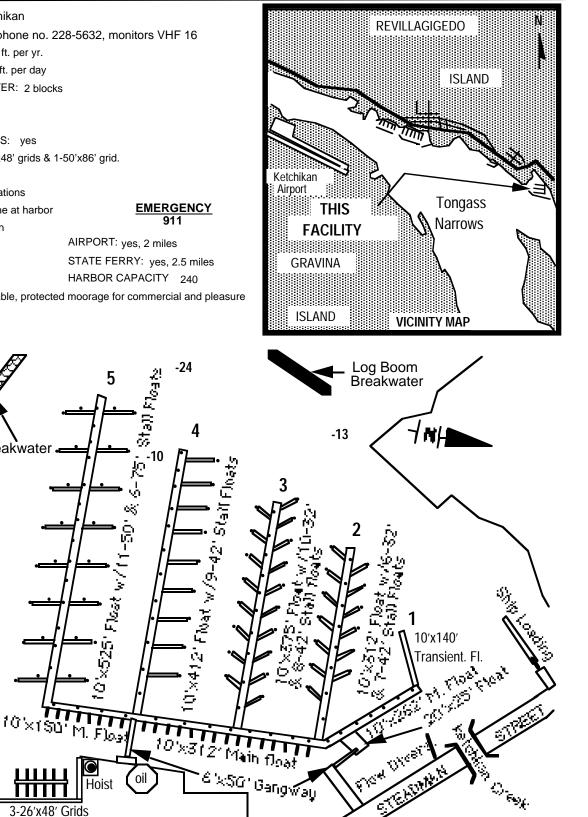
KETCHIKAN THOMAS BASIN

OPERATED BY: City of Ketchikan HARBORMASTER: yes, telephone no. 228-5632, monitors VHF 16 BERTHING FEES: \$12.18 per ft. per yr. TRANSIENT FEES: \$0.24 per ft. per day DISTANCE FROM CITY CENTER: 2 blocks LIGHTS ON FLOAT: Yes POWER ON FLOATS: ves POTABLE WATER ON FLOATS: yes GRID FACILITIES: yes, 2-26'x48' grids & 1-50'x86' grid. MARINE WAY: in town FUEL AVAILABLE: several locations EMERGENCY COMMUNICATIONS: telephone at harbor 911 GROCERY/LODGING: in town LAUNDROMAT: in town AIRPORT: yes, 2 miles SEWER PUMPOUT: no STATE FERRY: yes, 2.5 miles REPAIR FACILITIES: ves

REMARKS: 2 ton hoist available, protected moorage for commercial and pleasure craft.

Breakwater

Latitude 55-20,306N Longitude 131-38.584W



 \odot

KETCHIKAN

HARBOR

50'x86' Grid

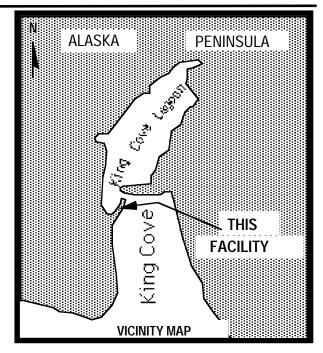
3-26'x48' Grids

THOMAS BASIN

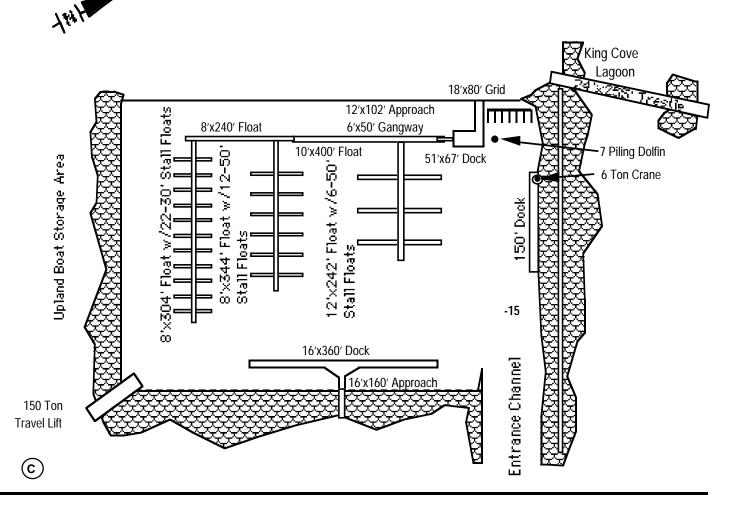
THE ALASKA HARBOR DIRECTORY KING COVE BOAT HARBOR

Latitude 55-03.519N Longitude 162-19.367W

OPERATED BY: owned and operated by City of King Cove HARBORMASTER: yes, telephone no. 497-2237, monitors VHF 6 & 16, CB BERTHING FEES: \$0.735 per ft per yr TRANSIENT FEES: 0' to 99' vessels \$0.22 per ft per day; 100' & over \$0.23 DISTANCE FROM CITY CENTER: at city center LIGHTS ON FLOAT: yes POWER ON FLOATS: ves POTABLE WATER ON FLOATS: yes GRID FACILITIES: yes, 18'x80' MARINE WAY: \$13 per short ton; capacity150 ton travel lift FUEL AVAILABLE: in town EMERGENCY 497-2211 COMMUNICATIONS: in town GROCERY/LODGING: in town AIRPORT: yes, 5 miles LAUNDROMAT: in town SEWER PUMPOUT: no STATE FERRY: yes REPAIR FACILITIES: yes HARBOR CAPACITY 97 REMARKS: Refer to NOAA navigation chart "Alaska Peninsula" No. 16549.



KING COVE HARBOR



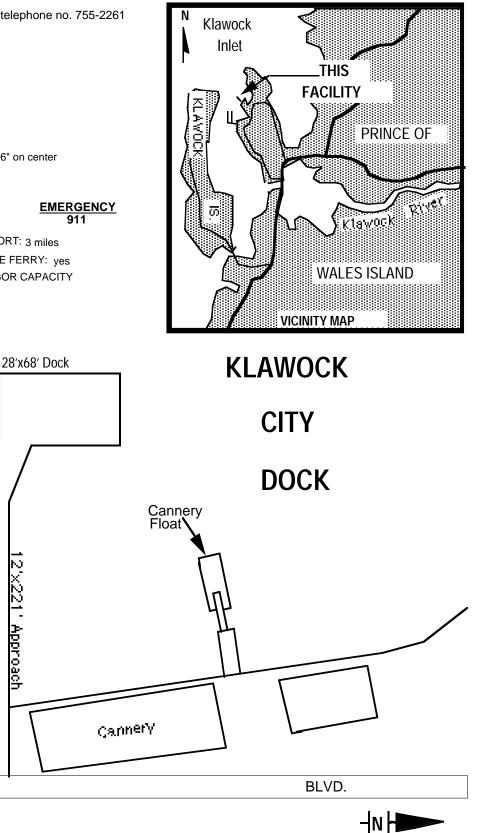
KLAWOCK DOCK

OPERATED BY: Owned by the City of Klawock telephone no. 755-2261 HARBORMASTER: ves BERTHING FEES: n/a TRANSIENT FEES: n/a DISTANCE FROM CITY CENTER: 1/4 mile LIGHTS ON FLOAT: yes POWER ON FLOATS: yes POTABLE WATER ON FLOATS: yes GRID FACILITIES: yes, 18'x68', 4 tons per bent, 8'-6" on center MARINE WAY: no FUEL AVAILABLE: yes COMMUNICATIONS: in town EMERGENCY 911 GROCERY/LODGING: in town LAUNDROMAT: in town AIRPORT: 3 miles SEWER PUMPOUT: no STATE FERRY: yes REPAIR FACILITIES: no HARBOR CAPACITY **REMARKS**:

18'x68' Grid

BAYVIEW

Latitude 55-32.417N Longitude 133-06.490W

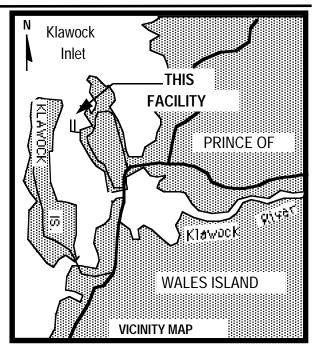


©

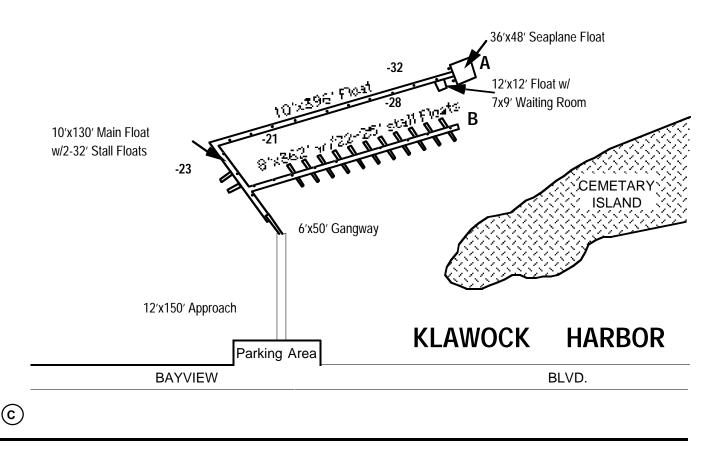
KLAWOCK HARBOR

OPERATED BY: City of Klawock, telephone no. 755-2235 HARBORMASTER: ves BERTHING FEES: \$7 per ft. per yr. TRANSIENT FEES: \$8.00 per day DISTANCE FROM CITY CENTER: at city center LIGHTS ON FLOAT: yes POWER ON FLOATS: ves POTABLE WATER ON FLOATS: yes GRID FACILITIES: see Klawock Dock MARINE WAY: no FUEL AVAILABLE: in town COMMUNICATIONS: in town EMERGENCY 911 GROCERY/LODGING: in town LAUNDROMAT: in town AIRPORT: yes 3 miles SEWER PUMPOUT: no STATE FERRY: yes, 20 miles at Hollis REPAIR FACILITIES: yes HARBOR CAPACITY 45 REMARKS: Seaplane facility at harbor. Ice flows come into the harbor in winter.

Latitude 55-33.282N Longitude 133-06.125W

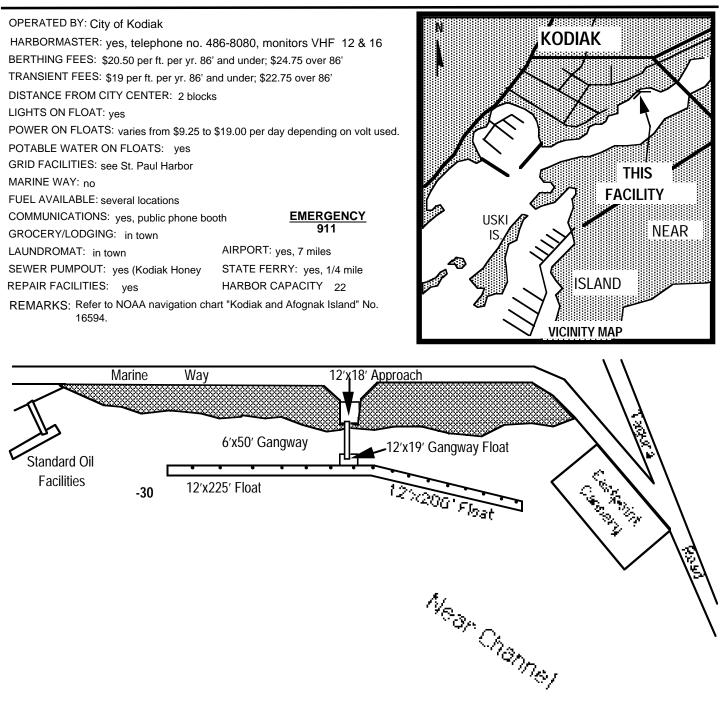






KODIAK CITY FLOAT

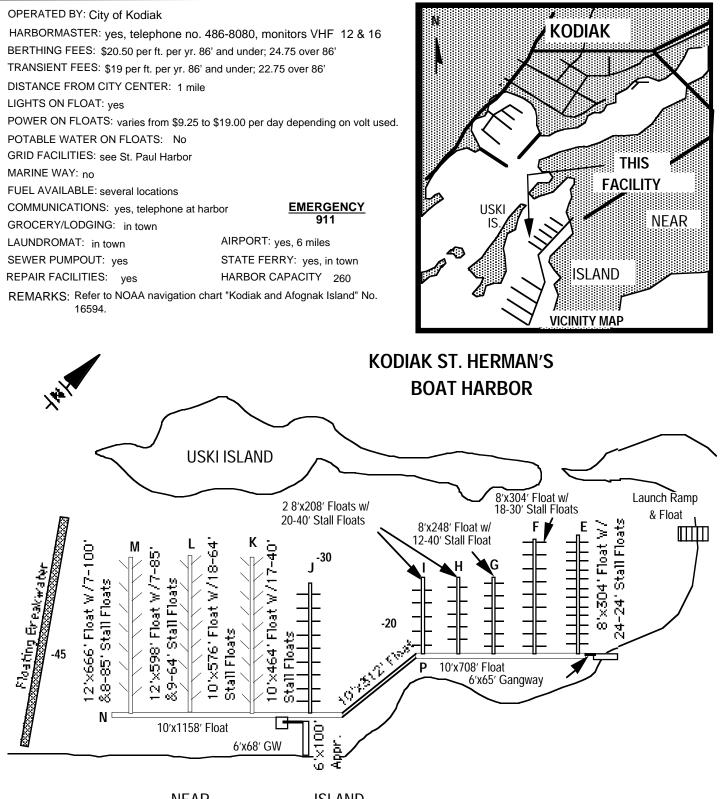
Latitude 57-47.287N Longitude 152-24.014





©

THE ALASKA HARBOR DIRECTORY KODIAK ST. HERMAN'S BOAT HARBOR Latitude 57-46.422N Longitude 152-25.116W



NEAR

ISLAND

 \bigcirc

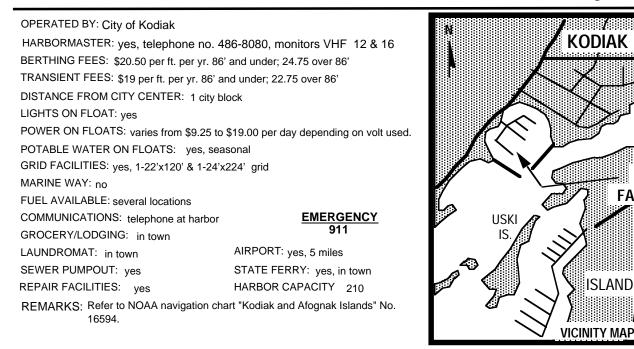
THE ALASKA HARBOR DIRECTORY KODIAK ST. PAUL BOAT HARBOR

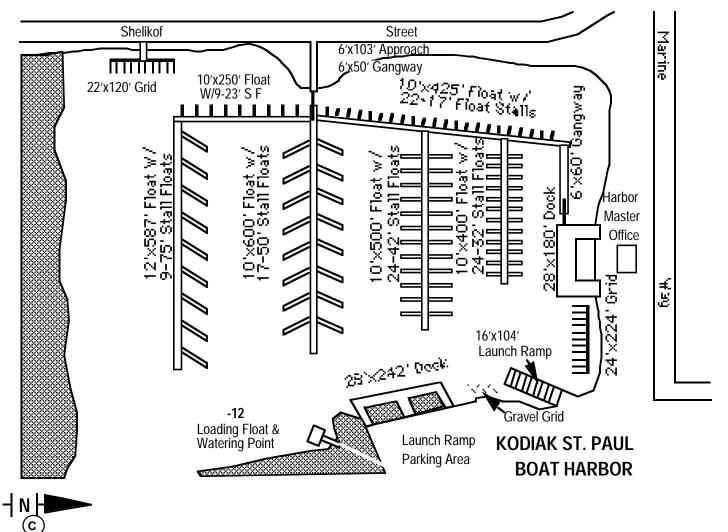
Latitude 57-47.118N Longitude 152-24.569N

THIS

FACILITY

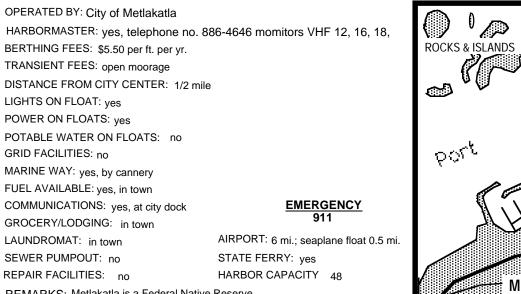
NEAR



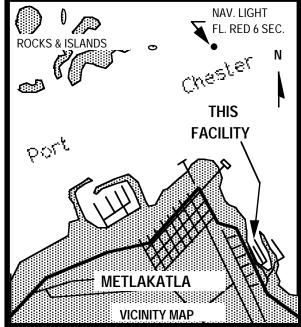


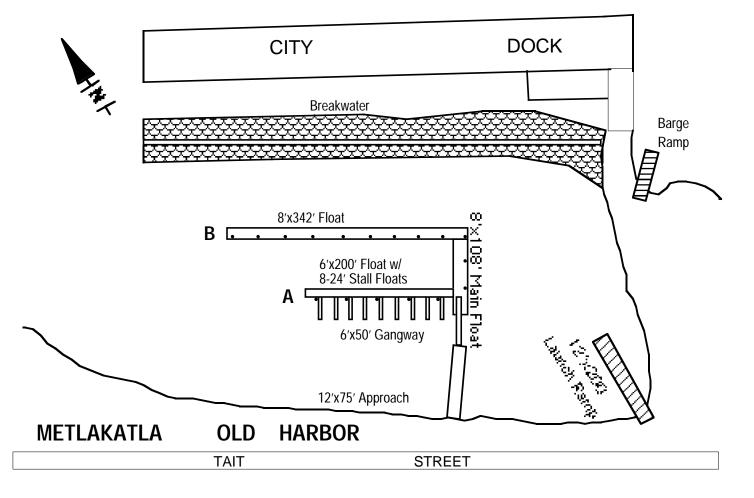
THE ALASKA HARBOR DIRECTORY METLAKATLA CITY FLOAT

Latitude 55-07.731N Longitude 131-34.249W



REMARKS: Metlakatla is a Federal Native Reserve.





 \bigcirc

METLAKATLA HARBOR

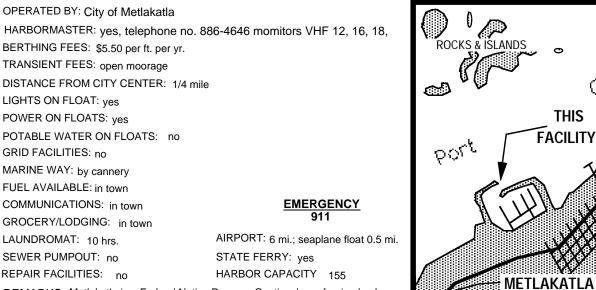
Latitude 55-07.856N Longitude 131-35.098W

NAV. LIGHT

Chester

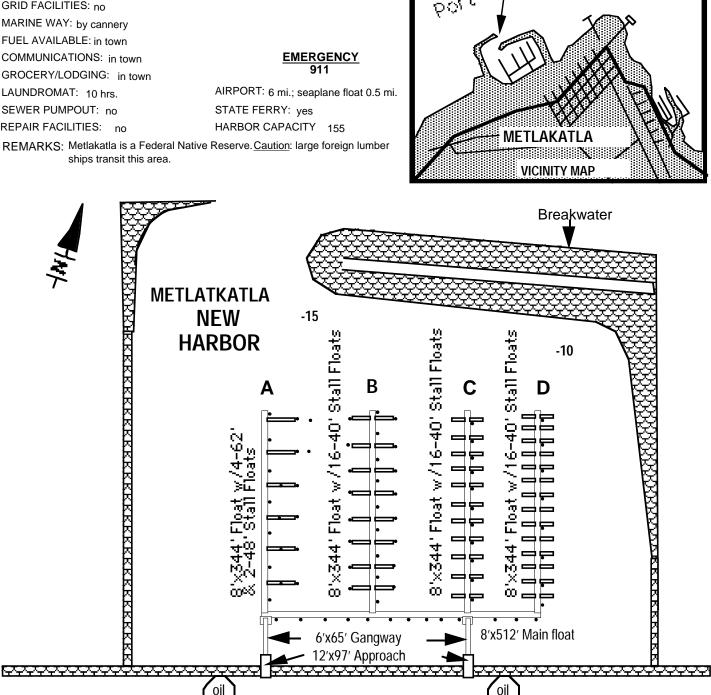
FL. RED 6 SEC.

Ν



ships transit this area.

 \odot

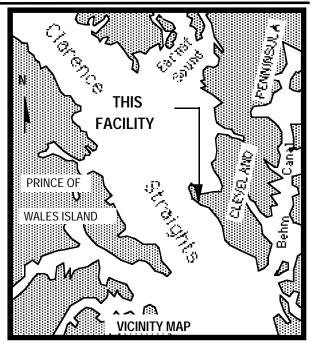


MEYERS CHUCK HARBOR

OPERATED BY: State of Alaska DOT&PF, telephone no. 465-1781 HARBORMASTER: no BERTHING FEES: open moorage TRANSIENT FEES: open moorage DISTANCE FROM CITY CENTER: at city center LIGHTS ON FLOAT: no POWER ON FLOATS: no POTABLE WATER ON FLOATS: no GRID FACILITIES: yes, 16'x56', 6 tons per bent, 8'-0" on center MARINE WAY: no FUEL AVAILABLE: no COMMUNICATIONS: no EMERGENCY no GROCERY/LODGING: no LAUNDROMAT: no AIRPORT: no SEWER PUMPOUT: no STATE FERRY: no HARBOR CAPACITY 20 REPAIR FACILITIES: no REMARKS: U.S. Post Office at grocery store, seasonal.

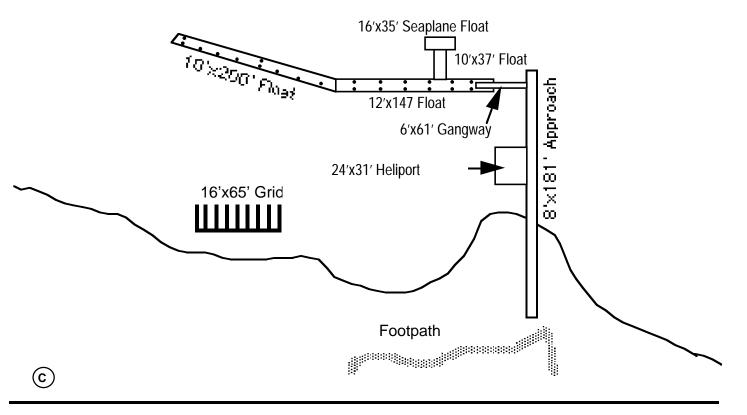
Latitude 55-44.4N

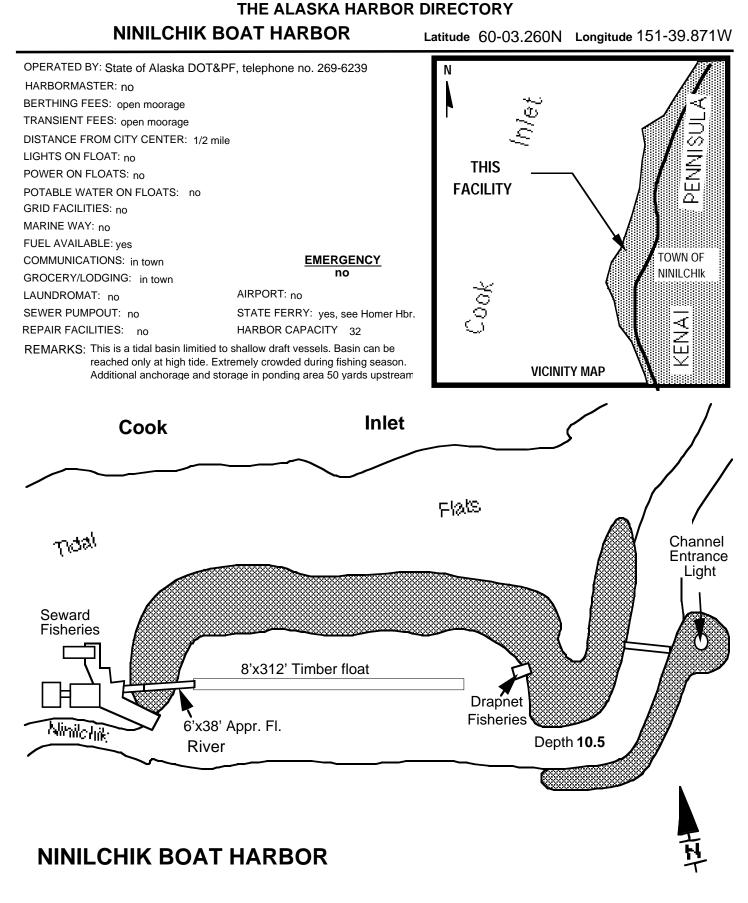
Longitude 132-15.5W



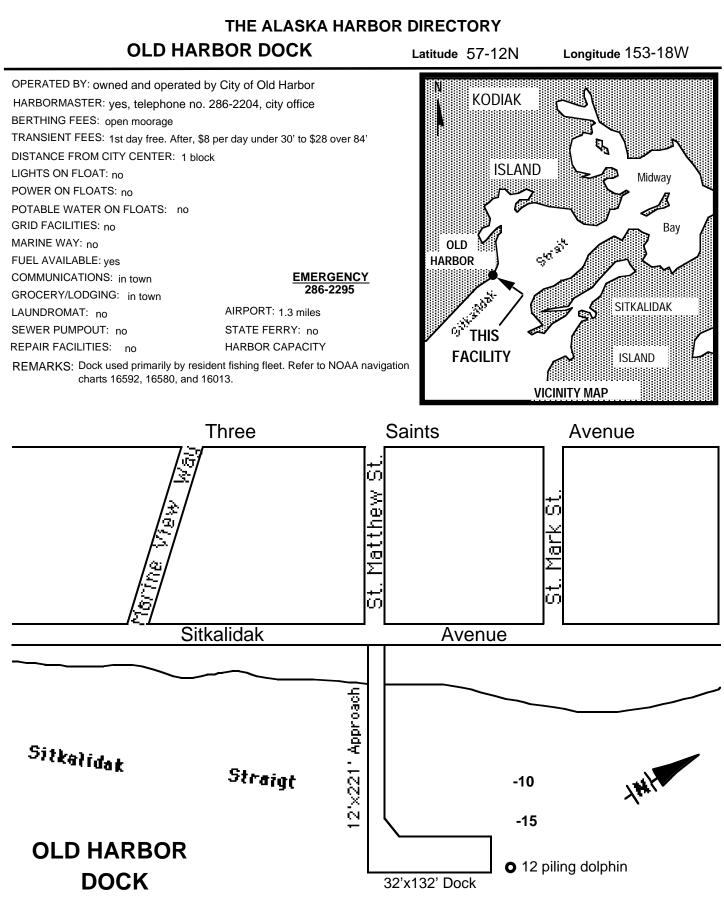
MEYERS CHUCK FLOAT







©



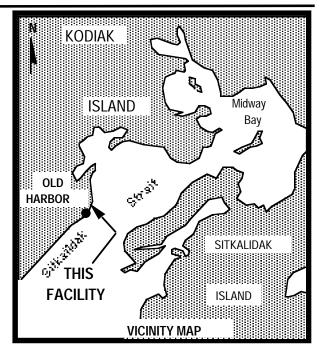
©

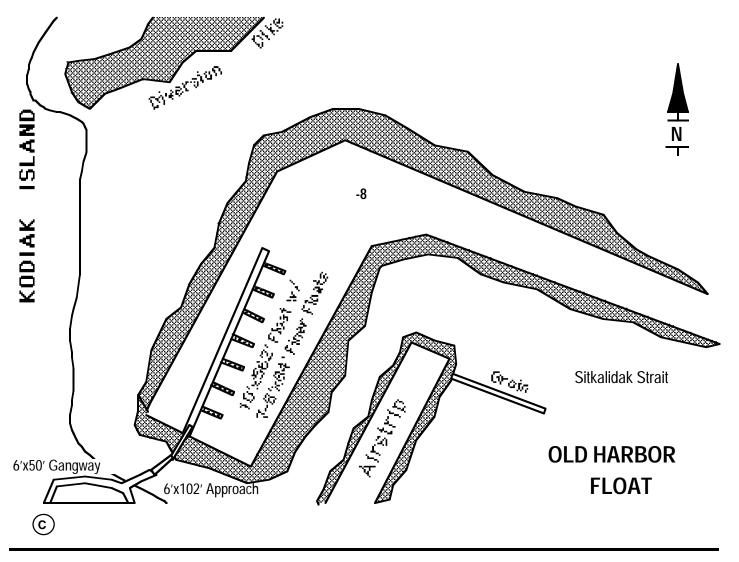
THE ALASKA HARBOR DIRECTORY OLD HARBOR FLOAT Latitude 57-11

OPERATED BY: Owned and operated by City of Old Harbor HARBORMASTER: yes, telephone no. 286-2204, monitors VHF 14 BERTHING FEES: \$0.20 per sq. ft. per yr.under 50', over \$0.50 per sq. ft. per yr. TRANSIENT FEES: varies \$8 per day under 30', to \$28 84' to 104' per day DISTANCE FROM CITY CENTER: 1/4 mile LIGHTS ON FLOAT: no POWER ON FLOATS: no POTABLE WATER ON FLOATS: no GRID FACILITIES: no MARINE WAY: no FUEL AVAILABLE: yes EMERGENCY COMMUNICATIONS: in town 286-2295 GROCERY/LODGING: in town LAUNDROMAT: no AIRPORT: 1 mi/e SEWER PUMPOUT: no STATE FERRY: no REPAIR FACILITIES: no HARBOR CAPACITY 40

REMARKS: Refer to NOAA navigation charts 16592, 16580, and 16013.

Latitude 57-11.945N Longitude 153-18.148W

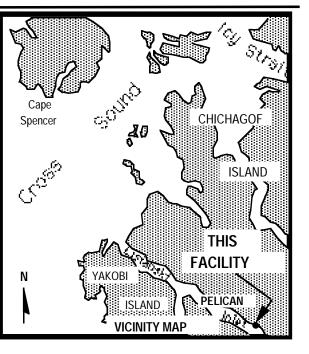




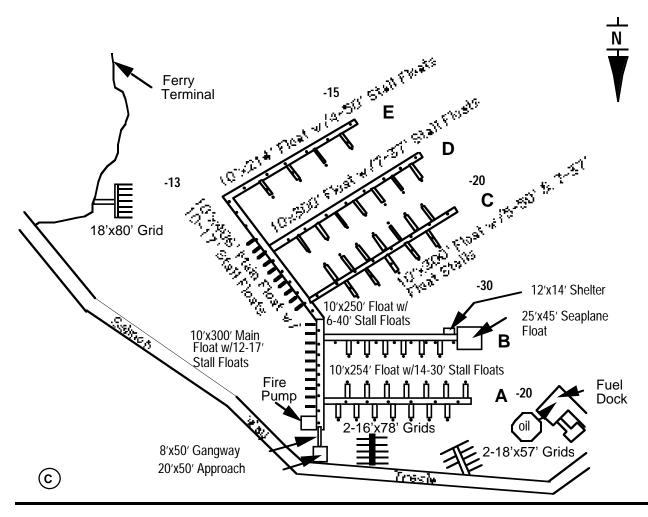
PELICAN HARBOR

Latitude 57-57.517N Longitude 136-13.727W

OPERATED BY: City of Pelican HARBORMASTER: yes, Telephone no. 735-2212, monitors VHF 16 BERTHING FEES: \$0.75 per ft. per mo. TRANSIENT FEES: \$0.20 per ft. per day DISTANCE FROM CITY CENTER: at city center LIGHTS ON FLOAT: yes POWER ON FLOATS: no POTABLE WATER ON FLOATS: yes GRID FACILITIES: yes, 2-18'x54', 2-16'x78' & 1-18'x80' grids MARINE WAY: no FUEL AVAILABLE: yes COMMUNICATIONS: yes, top of gangway EMERGENCY 735-2212 GROCERY/LODGING: in town LAUNDROMAT: in town AIRPORT: no, seaplane float in harbor STATE FERRY: yes, 1/2 mile SEWER PUMPOUT: no REPAIR FACILITIES: ves HARBOR CAPACITY 92 **REMARKS:**

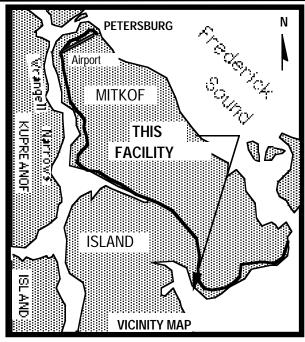


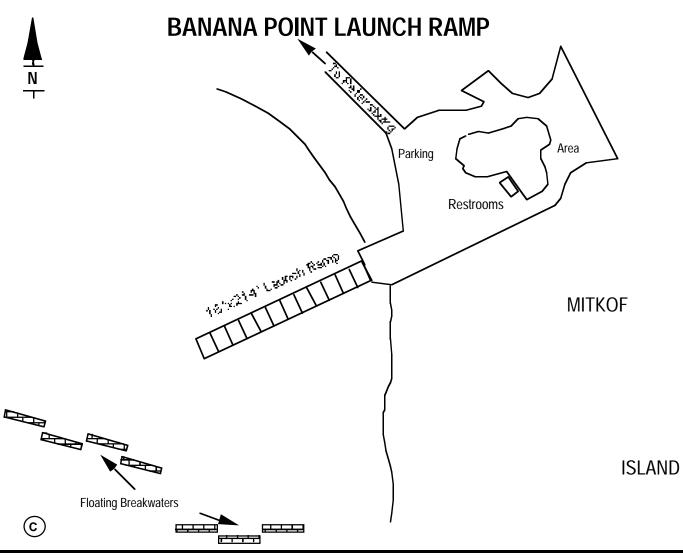
PELICAN HARBOR



THE ALASKA HARBOR DIRECTORY PETERSBURG BANANA POINT L. R. Latitude 56-32 236N L

OPERATED BY: City of Petersburg; owned by Dept. of F & G HARBORMASTER: telephone no. 772-4688, monitors VHF 9, 16, 68 BERTHING FEES: n/a TRANSIENT FEES: n/a DISTANCE FROM CITY CENTER: 30 miles north of Petersburg LIGHTS ON FLOAT: no POWER ON FLOATS: no POTABLE WATER ON FLOATS: no GRID FACILITIES: see South Harbor MARINE WAY: in town FUEL AVAILABLE: in town COMMUNICATIONS: in town EMERGENCY 772-3838 GROCERY/LODGING: in town LAUNDROMAT: in town AIRPORT: yes, 30 miles SEWER PUMPOUT: see Sout Cove Hbr. STATE FERRY: yes, in town REPAIR FACILITIES: in town HARBOR CAPACITY REMARKS: There are no launch ramp fees charged for the use of these facilities. Latitude 56-32.236N Longitude 132-43.449W



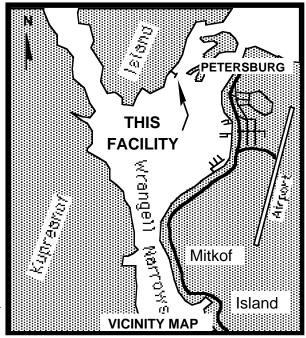


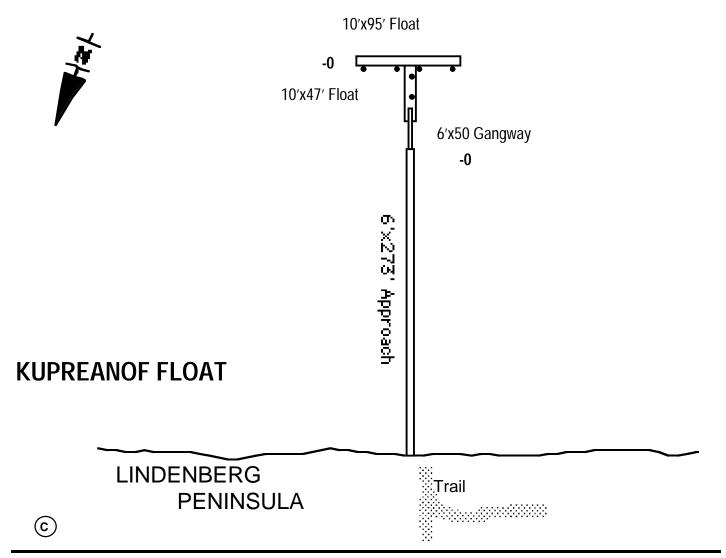
THE ALASKA HARBOR DIRECTORY PETERSBURG KUPREANOF FLOAT

OPERATED BY: State of Alaska DOT&PF, telephone no. 465-1781 HARBORMASTER: no BERTHING FEES: open moorage TRANSIENT FEES: open moorage DISTANCE FROM CITY CENTER: across Wrangell Narrows from Petersburg LIGHTS ON FLOAT: no POWER ON FLOATS: no POTABLE WATER ON FLOATS: no GRID FACILITIES: no MARINE WAY: no FUEL AVAILABLE: no COMMUNICATIONS: no EMERGENCY no GROCERY/LODGING: no AIRPORT: in Petersburg LAUNDROMAT: no SEWER PUMPOUT: no STATE FERRY: in Petersburg REPAIR FACILITIES: no HARBOR CAPACITY 8

REMARKS: This float serves residents in the Kupreanof area. No roadways connect this area with the City of Petersburg. The face of the float is reserved for the school boat. All basic services are in Petersburg

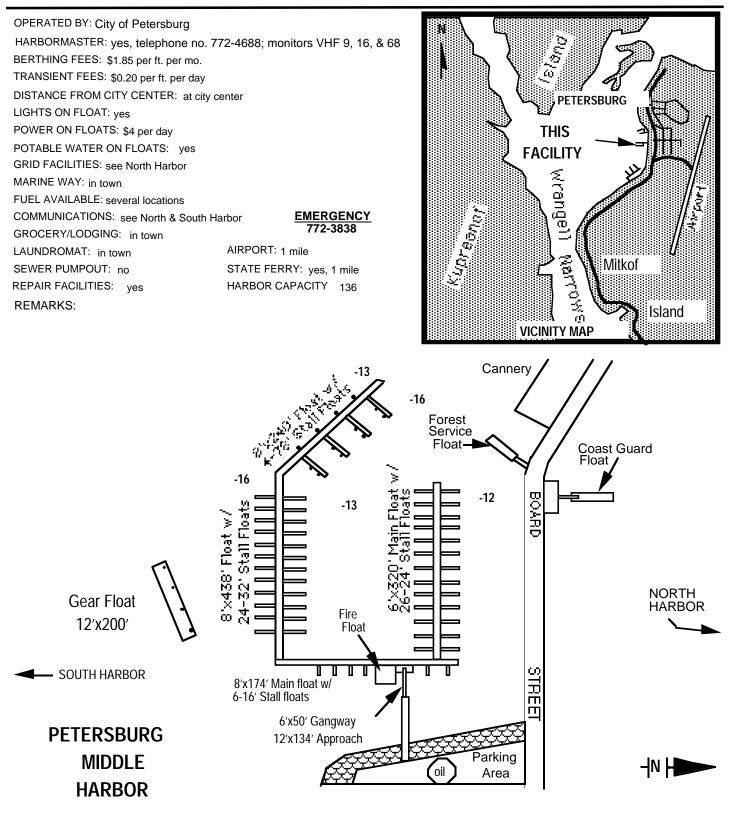
Latitude 56-48.844N Longitude 132-58.728W





THE ALASKA HARBOR DIRECTORY PETERSBURG MIDDLE HARBOR

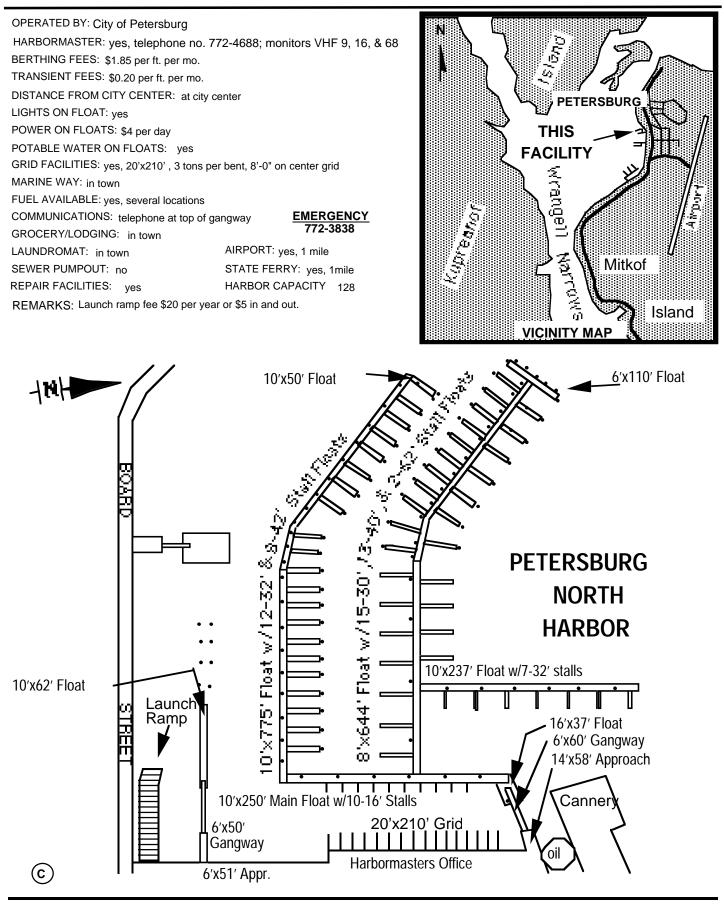
Latitude 56-48.713N Longitude 132-57.867W



©

THE ALASKA HARBOR DIRECTORY PETERSBURG NORTH HARBOR

Latitude 56-48.833N Longitude 132-57.729W



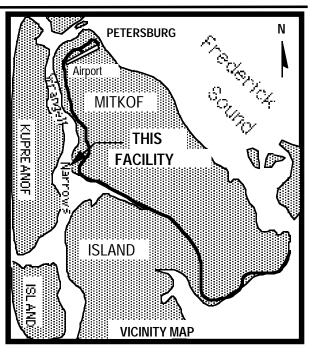
THE ALASKA HARBOR DIRECTORY PETERSBURG PAPKE'S LANDING

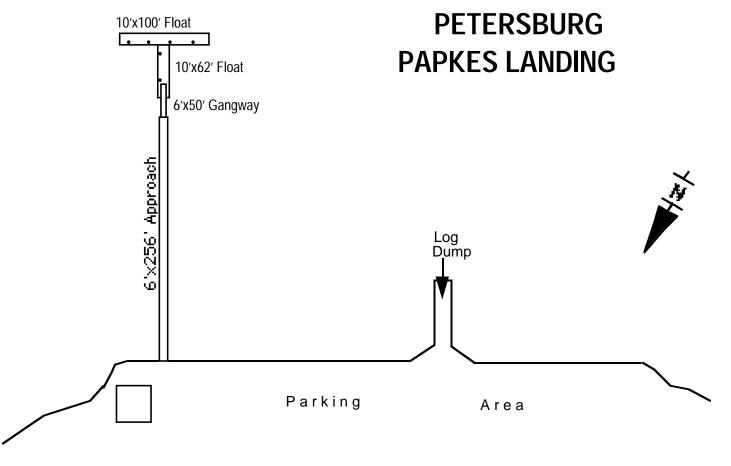
OPERATED BY: State of Alaska DOT&PF, telephone no. 465-1781 HARBORMASTER: no BERTHING FEES: open moorage TRANSIENT FEES: open moorage DISTANCE FROM CITY CENTER: 13 miles LIGHTS ON FLOAT: no POWER ON FLOATS: no POTABLE WATER ON FLOATS: no GRID FACILITIES: see South Harbor MARINE WAY: in town FUEL AVAILABLE: in town EMERGENCY COMMUNICATIONS: in town 772-3838 GROCERY/LODGING: in town LAUNDROMAT: in town AIRPORT: yes, 13 miles SEWER PUMPOUT: no STATE FERRY: yes, 12 miles REPAIR FACILITIES: in town HARBOR CAPACITY 9

REMARKS: All marine services and supply outlets are located in Petersburg.

 \odot

Latitude 56-40.659N Longitude 132-56.129W

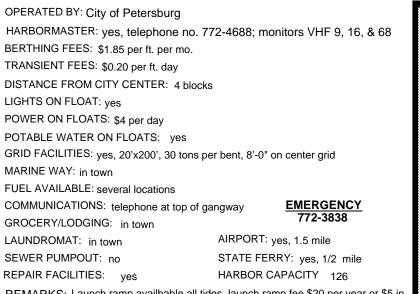




68

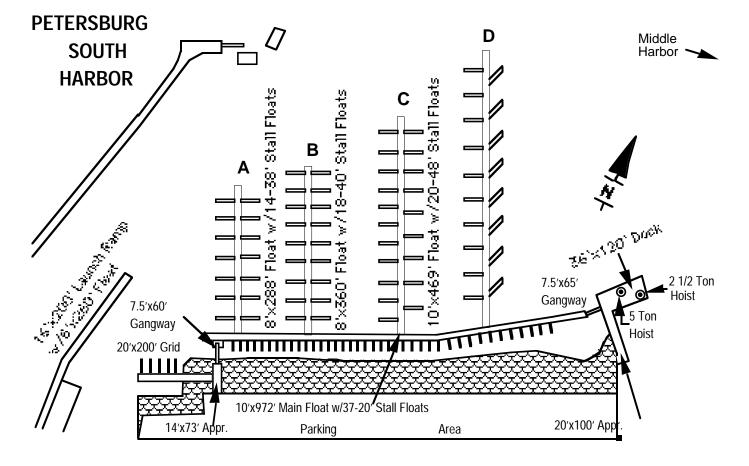
THE ALASKA HARBOR DIRECTORY PETERSBURG SOUTH HARBOR Latitude 56-48

Latitude 56-48.674N Longitude 132-57.882W



REMARKS: Launch ramp availbable all tides. launch ramp fee \$20 per year or \$5 in and out.

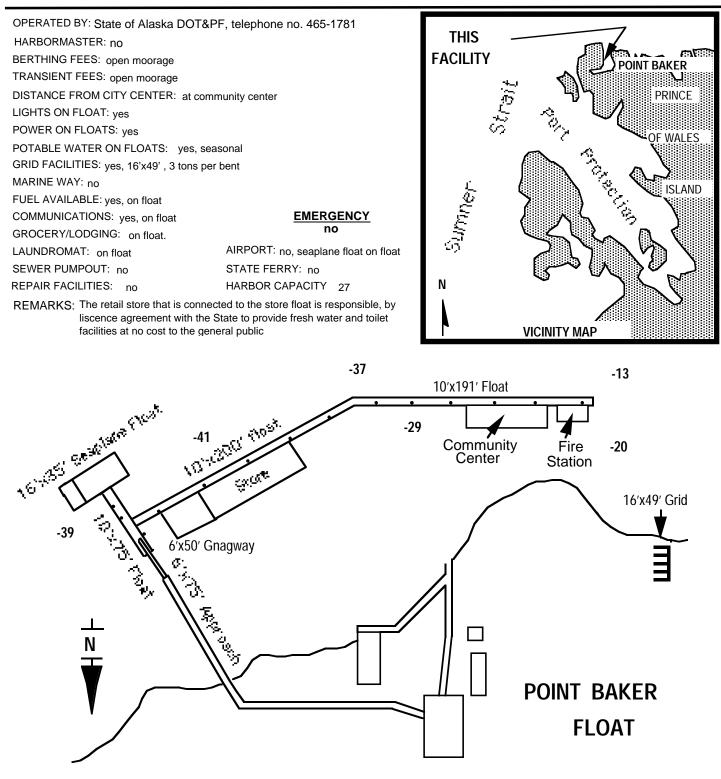
N PETERSBURG THIS FACILITY LOUGE LOUGE



 \odot

POINT BAKER FLOAT

Latitude 56-21.209N Longitude 133-37.243W

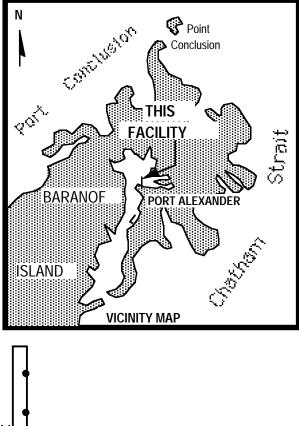


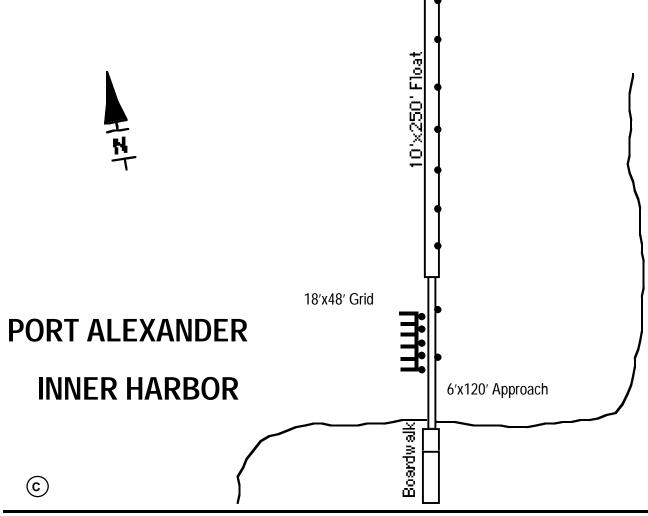
 \odot

PORT ALEXANDER INNER HARBOR

OPERATED BY: State of Alaska DOT&PF, telephone no. 465-1781 HARBORMASTER: 586-2243 BERTHING FEES: open moorage TRANSIENT FEES: open moorage DISTANCE FROM CITY CENTER: 1/4 mile LIGHTS ON FLOAT: no POWER ON FLOATS: none POTABLE WATER ON FLOATS: no GRID FACILITIES: yes, 18'x48', 5 tons per bent, 8'-0" on center MARINE WAY: none FUEL AVAILABLE: summer season EMERGENCY COMMUNICATIONS: in town no GROCERY/LODGING: in town LAUNDROMAT: no AIRPORT: no, see Outer Harbor SEWER PUMPOUT: no STATE FERRY: no REPAIR FACILITIES: no HARBOR CAPACITY 15 REMARKS: The end skiff float is owned and maintained by the Port Alexander community.

Latitude 56-15.089N Longitude 134-38.832W



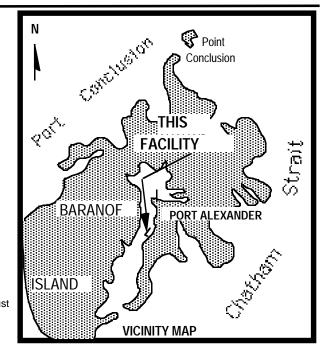


PORT ALEXANDER OUTER HARBOR

OPERATED BY: State of Alaska DOT&PF, telephone no. 465-1781 HARBORMASTER: no BERTHING FEES: open management TRANSIENT FEES: open management DISTANCE FROM CITY CENTER: at city center LIGHTS ON FLOAT: no POWER ON FLOATS: none POTABLE WATER ON FLOATS: yes, at head of float GRID FACILITIES: yes, see Inner Harbor MARINE WAY: none FUEL AVAILABLE: summer season COMMUNICATIONS: yes, at head of approach EMERGENCY no GROCERY/LODGING: in town LAUNDROMAT: no AIRPORT: no, seaplane float on float SEWER PUMPOUT: no STATE FERRY: no REPAIR FACILITIES: no HARBOR CAPACITY 24 REMARKS: Anchorage at middle harbor area i snot recommended, seaplanes must land and taxi in the same area. Port Alexander community center

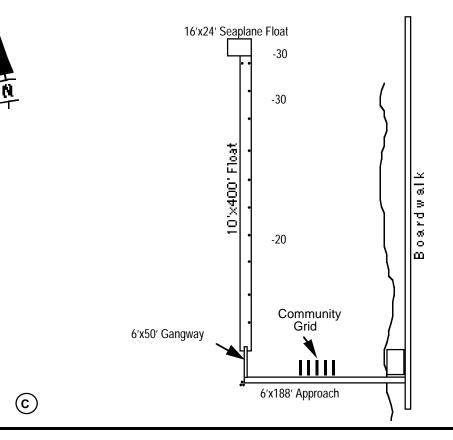
telephone no. 568-2211

Latitude 56-14.799N Longitude 134-38.911W



REF. TO N.O.A.A. CHART NO. 17331

OUTER HARBOR



THE ALASKA HARBOR DIRECTORY PORT LIONS SMALL BOAT HARBOR Latitude 57-52

OPERATED BY: State of Alaska DOT&PF, telephone no. 269-6239 HARBORMASTER: yes, telephone no. 454-2477; monitors VHF 16 & CB 11 BERTHING FEES: \$9 per ft per yr vessels under 48'; \$13 48' and over TRANSIENT FEES: varies, \$8 per day vessels under 30' to \$255 vessel 210' and DISTANCE FROM CITY CENTER: 1/2 mile LIGHTS ON FLOAT: yes POWER ON FLOATS: yes, provide K.E.A. POTABLE WATER ON FLOATS: no GRID FACILITIES: yes, 16'x80' w/ 12'x40' appr. MARINE WAY: no FUEL AVAILABLE: Ferry dock Port Wakefield side EMERGENCY COMMUNICATIONS: yes, harbormaster office 911 GROCERY/LODGING: no LAUNDROMAT: no AIRPORT: yes, 2 miles SEWER PUMPOUT: no STATE FERRY: yes, 4 miles from REPAIR FACILITIES: no HARBOR CAPACITY 119

REMARKS: 4.5 ton capacity hydraulic crane on dock. Outer stall on transient float may experience significant wave conditions during high wind events.

24'x67' Dock

20'x100'

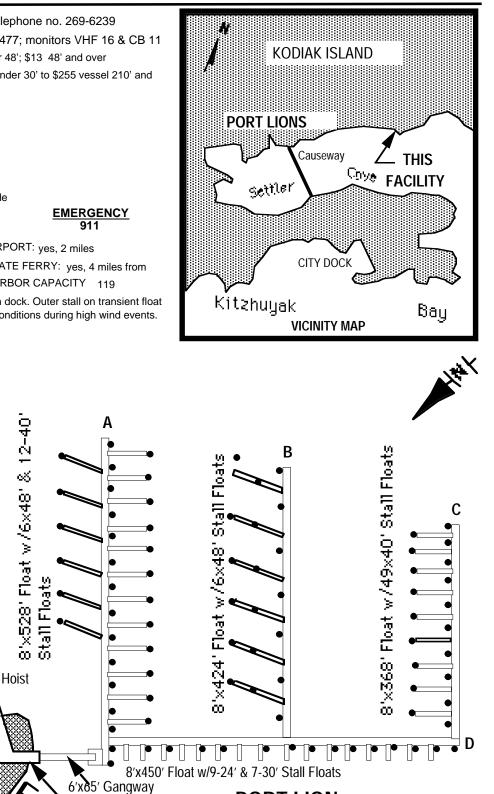
Appr.

 \odot

 o_{io_k}

Ć

Latitude 57-52.327N Longitude 152-51.813W



SMALL BOAT HARBOR

PORT LION

73

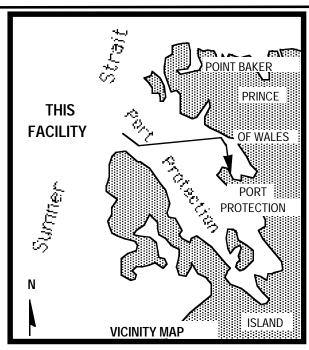
12'x20' Appr.

25'180' Grid

PORT PROTECTION REFUGE FLOATS

OPERATED BY: State of Alaska DOT&PF, telephone no. 465-1781 HARBORMASTER: no BERTHING FEES: open moorage TRANSIENT FEES: open moorage DISTANCE FROM CITY CENTER: at community center LIGHTS ON FLOAT: no POWER ON FLOATS: no POTABLE WATER ON FLOATS: no GRID FACILITIES: yes, 32'x48', 7.5 tons per bent, 8'-0" on center MARINE WAY: no FUEL AVAILABLE: no COMMUNICATIONS: no EMERGENCY no GROCERY/LODGING: no LAUNDROMAT: no AIRPORT: no, seaplane float SEWER PUMPOUT: no STATE FERRY: no HARBOR CAPACITY 15 REPAIR FACILITIES: no

REMARKS: There are no garbage or waste oil receptacles avialable. Vessels must retain all waste materials.

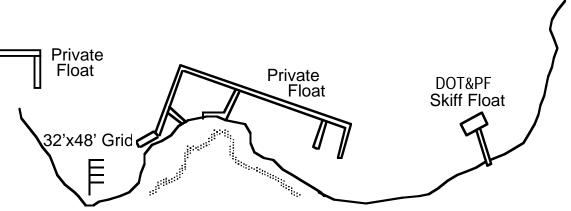


10,×220, Float

 \odot

16'x24' Seaplane Float

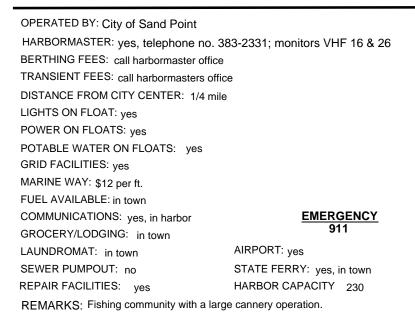
PORT PROTECTION HARBOR

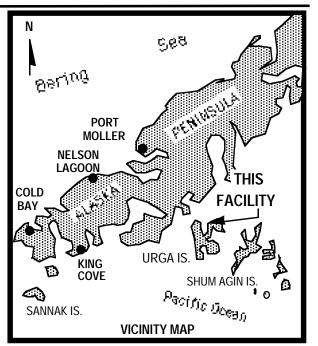


Latitude 56-19.348N Longitude 133-36.805W

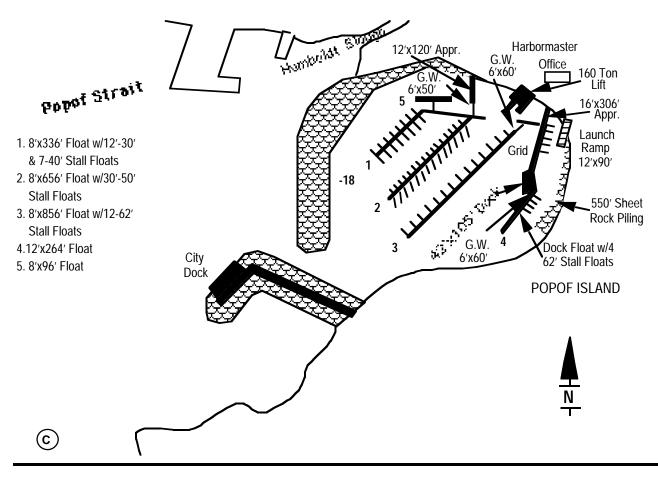
THE ALASKA HARBOR DIRECTORY SAND POINT BOAT HARBOR

Latitude 55-19.933N Longitude 160-30.086W



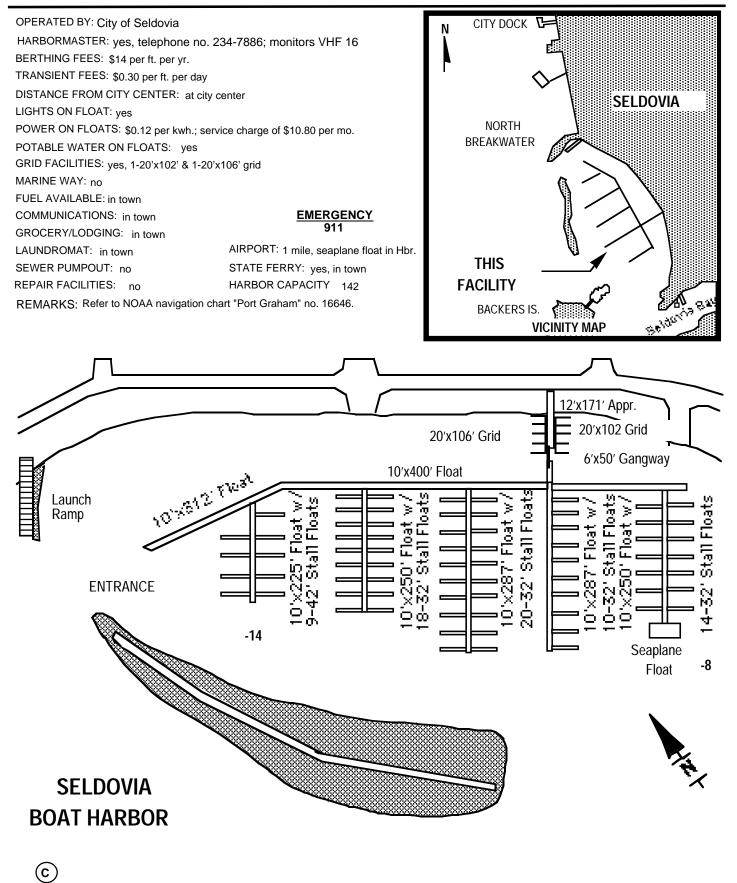


SAND POINT BOAT HARBOR



SELDOVIA BOAT HARBOR

Latitude 59-26.275N Longitude 151-43.112W



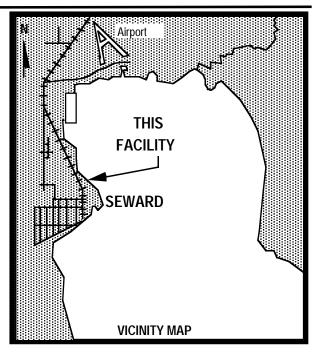
76

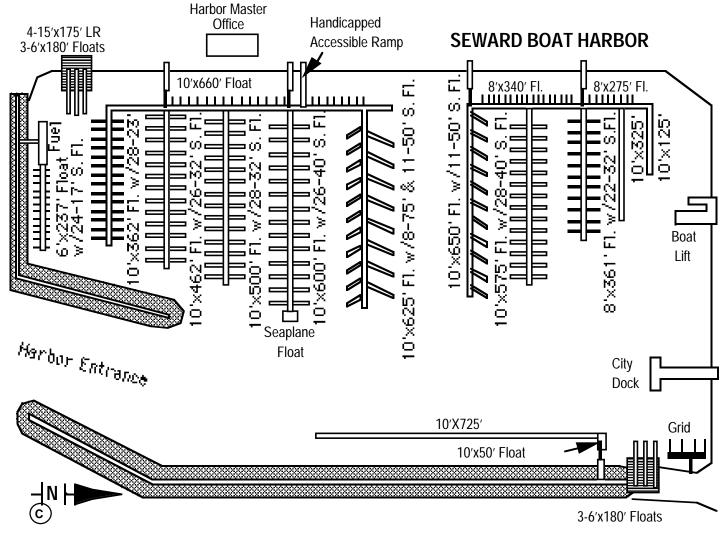
SEWARD BOAT HARBOR

OPERATED BY: City of Seward HARBORMASTER: channel 16 BERTHING FEES: \$32.56 per ft per yr. under 31' to \$29.67 over 40'. TRANSIENT FEES: \$5 per day vessels 19' or less to \$53.43 vessels over 162'. DISTANCE FROM CITY CENTER: 9 blocks LIGHTS ON FLOAT: yes POWER ON FLOATS: most areas POTABLE WATER ON FLOATS: yes, summer only GRID FACILITIES: yes, one grid MARINE WAY: yes; 50 ton in hbr., 250 ton & 5,280 long ton capacity nearby FUEL AVAILABLE: yes, in harbor COMMUNICATIONS: yes, harbormaster officer EMERGENCY 911 GROCERY/LODGING: one block LAUNDROMAT: 2 blocks AIRPORT: 1 miles STATE FERRY: yes, in town SEWER PUMPOUT: yes REPAIR FACILITIES: yes HARBOR CAPACITY 540

REMARKS: Refer to NOAA navigation charts 16682, 16680 and 16013.

Latitude 60-06.932N Longitude 149-26.090W

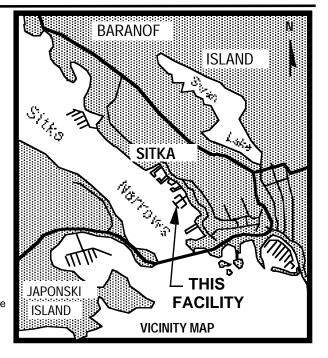




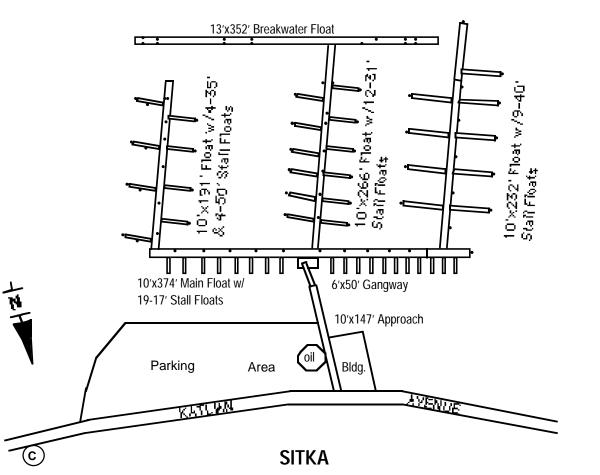
SITKA ANB FLOAT

OPERATED BY: owned and operated by the City and Borough of Sitka HARBORMASTER: yes, telephone no. 747-3439; monitors VHF 16 BERTHING FEES: \$0.80 per ft. per mo. TRANSIENT FEES: \$0.24 per ft. per day DISTANCE FROM CITY CENTER: 2 blocks LIGHTS ON FLOAT: yes POWER ON FLOATS: yes, \$5 per day POTABLE WATER ON FLOATS: yes GRID FACILITIES: yes, see Sitka City Grids MARINE WAY: in town FUEL AVAILABLE: yes, several locations COMMUNICATIONS: telephone at top of gangway EMERGENCY 911 GROCERY/LODGING: in town LAUNDROMAT: in town AIRPORT: 1 miles SEWER PUMPOUT: yes STATE FERRY: yes, 5 miles HARBOR CAPACITY 107 REPAIR FACILITIES: yes REMARKS: Commercial vessels normally use this harbor. Receptiacles for garbage and waste oil are available per MARPOL Agreement.

Latitude 57-02.998N Longitude 135-20.577W



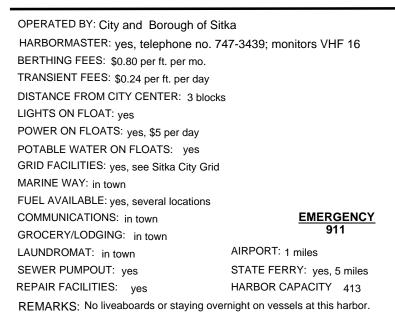
REF. TO N.O.A.A. CHART NO. 17324

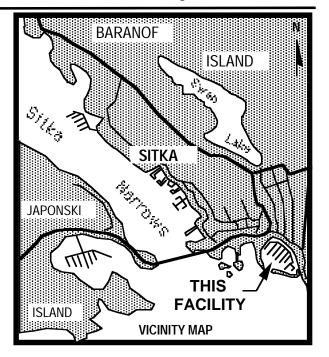


ANB FLOAT

THE ALASKA HARBOR DIRECTORY SITKA CRESCENT HARBOR

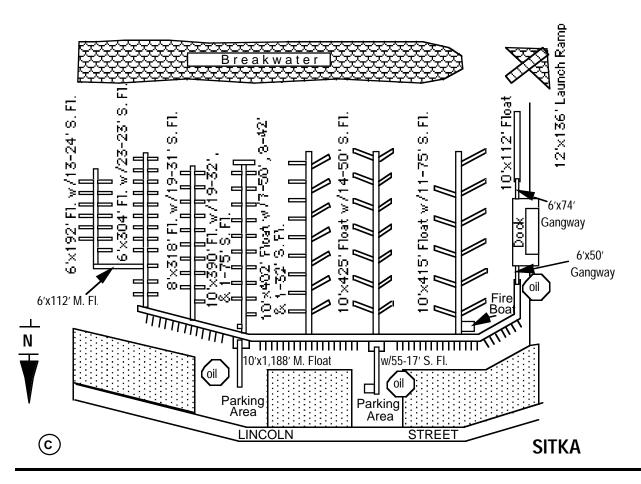
Latitude 57-02.935N Longitude 135-19.831W





REF. TO N.O.A.A. CHART NO. 17324




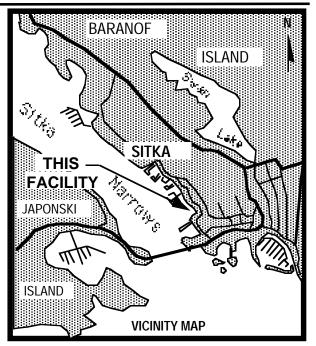


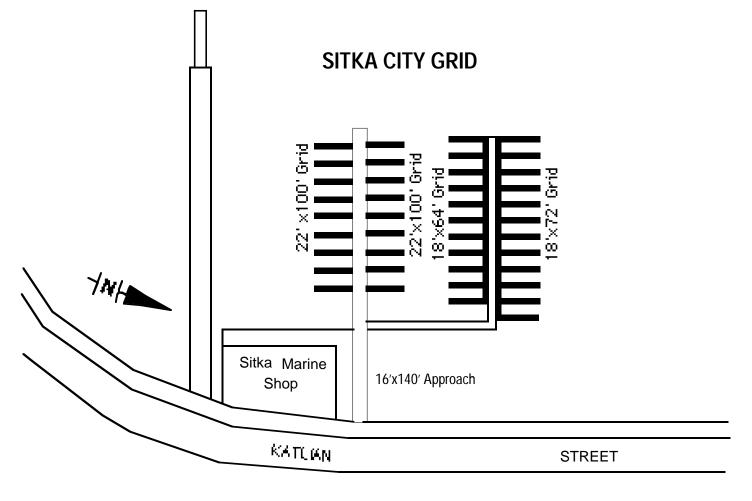
SITKA CITY GRID

Latitude 57-02N

Longitude 135-20W





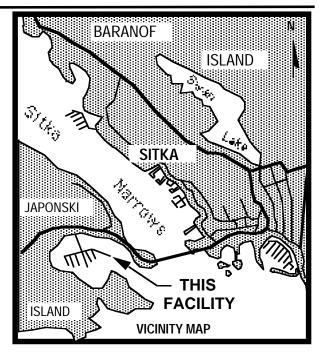


©

THE ALASKA HARBOR DIRECTORY SITKA SEALING COVE HARBOR

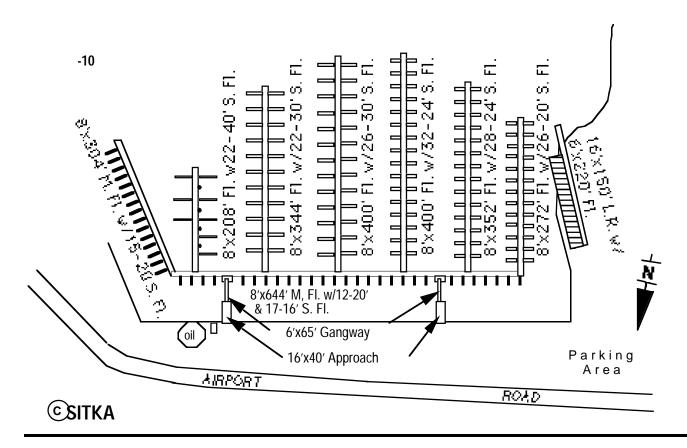
OPERATED BY: City and Borough of Sitka HARBORMASTER: yes, telephone no. 747-3439; monitors VHF 16 BERTHING FEES: \$0.80 per ft. per mo. TRANSIENT FEES: \$0.24 per ft. per day DISTANCE FROM CITY CENTER: 1 1/4 miles LIGHTS ON FLOAT: yes POWER ON FLOATS: yes, \$2 per day POTABLE WATER ON FLOATS: yes GRID FACILITIES: yes, see Sitka City Grids MARINE WAY: in town FUEL AVAILABLE: yes, several locations COMMUNICATIONS: telephone at bottom of gangway EMERGENCY 911 GROCERY/LODGING: in town AIRPORT: 1/2 mile LAUNDROMAT: in town SEWER PUMPOUT: no STATE FERRY: yes, 5 miles REPAIR FACILITIES: yes HARBOR CAPACITY 398 **REMARKS**:

Latitude 57-02.820N Longitude 135-20.783W



REF. TO N.O.A.A. CHART NO. 17324

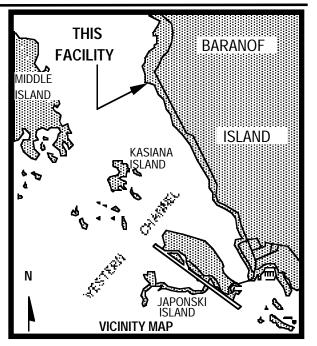
SEALING COVE

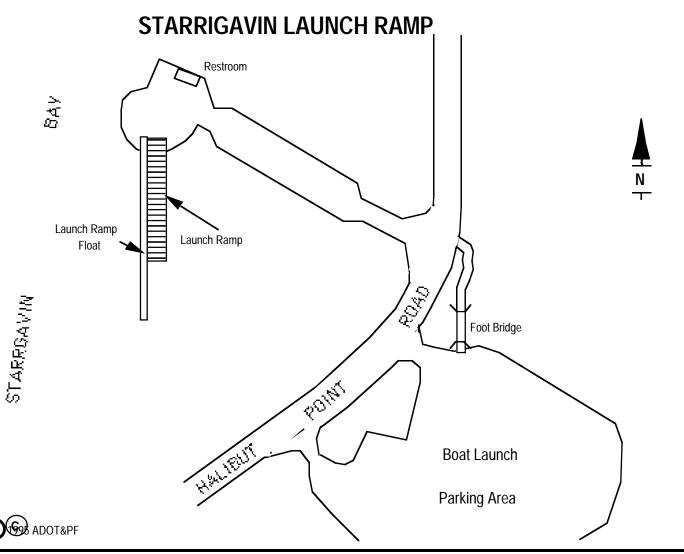


SITKA STARRIGAVIN L R

Latitude 57-08.081N Longitude 135-22.408W

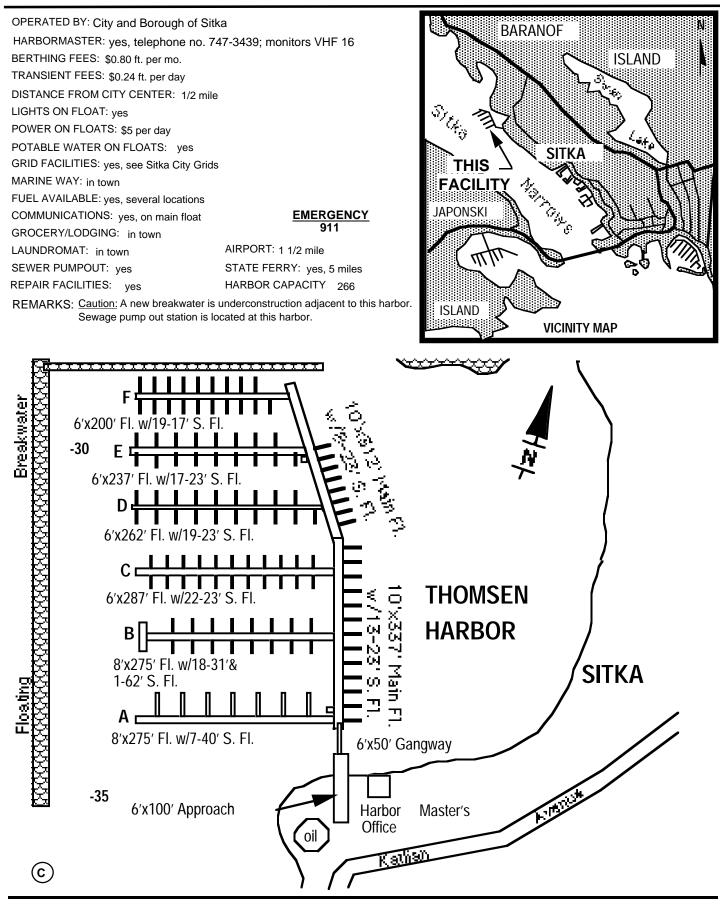
OPERATED BY: City of Sitka, owned by Dept. of F&G HARBORMASTER: yes, telephone no. 747-3493; monitors VHF 16 BERTHING FEES: n/a TRANSIENT FEES: n/a DISTANCE FROM CITY CENTER: 7 miles north LIGHTS ON FLOAT: no POWER ON FLOATS: no POTABLE WATER ON FLOATS: no GRID FACILITIES: see Sitka Grid MARINE WAY: in town FUEL AVAILABLE: several locations COMMUNICATIONS: in town EMERGENCY 911 GROCERY/LODGING: in town LAUNDROMAT: in town AIRPORT: yes, 8 miles SEWER PUMPOUT: See Thompson Hbr. STATE FERRY: 1 mile REPAIR FACILITIES: in town HARBOR CAPACITY **REMARKS**:





SITKA THOMSEN HARBOR

Latitude 57-03.344N Longitude 135-21.065W

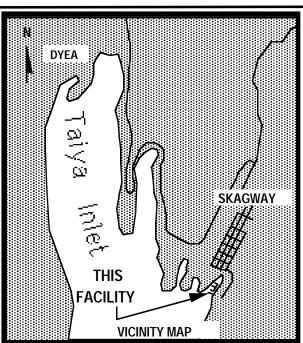


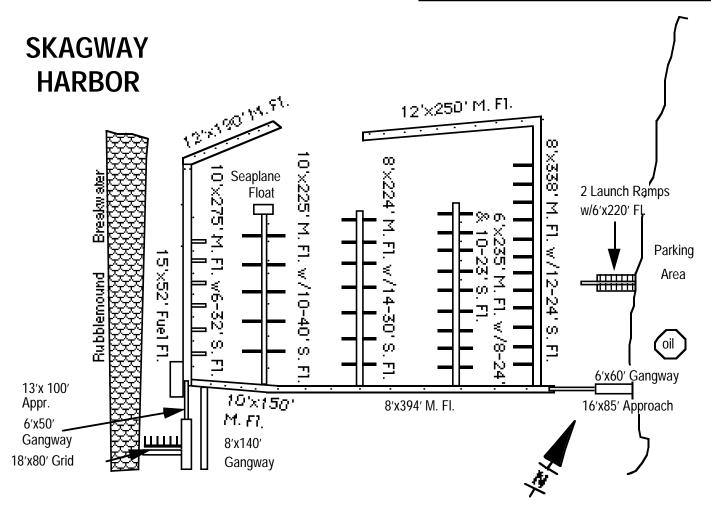
SKAGWAY HARBOR

Latitude 59-26.938N Longitude 135-19.317

OPERATED BY: City of Skagway HARBORMASTER: yes, telephone no. 983-2628; monitors VHF 16 BERTHING FEES: \$7.50 per ft. per yr. TRANSIENT FEES: \$0.20 per ft. per day or \$\$2.00 per ft. per mo. DISTANCE FROM CITY CENTER: 1/2 mile LIGHTS ON FLOAT: yes POWER ON FLOATS: \$5 per dayD POTABLE WATER ON FLOATS: yes GRID FACILITIES: yes, 1-18'x80' MARINE WAY: yes, \$150.00 in and out FUEL AVAILABLE: at harbor EMERGENCY COMMUNICATIONS: yes, Harbormaster Office 911 GROCERY/LODGING: in town AIRPORT: 1 mile; seaplane float in Hbr. LAUNDROMAT: in town SEWER PUMPOUT: yes STATE FERRY: yes, adjacent to Hbr. REPAIR FACILITIES: yes HARBOR CAPACITY 165 REMARKS: The Pullen Creek Shoreline Park and a R/V park are located near the

REMARKS: The Pullen Creek Shoreline Park and a R/V park are located near the launch ramp. Shower and Restrooms available at harbor.





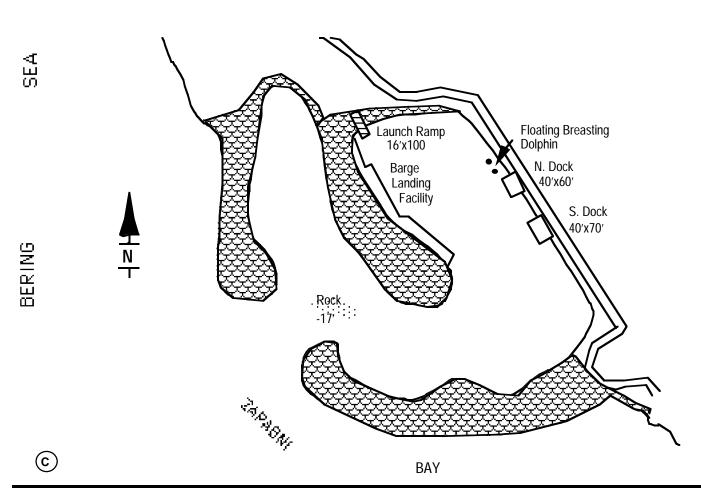
 \odot

ST. GEORGE HARBOR

Latitude 56-34.204N Longitude 169-40.217W

OPERATED BY: HARBORMASTER: 859-2263 monitors VHF channel 12 & 16 BERTHING FEES: TRANSIENT FEES: DISTANCE FROM CITY CENTER: LIGHTS ON FLOAT: POWER ON FLOATS: POTABLE WATER ON FLOATS: GRID FACILITIES: MARINE WAY: FUEL AVAILABLE: yes EMERGENCY 859-2415 COMMUNICATIONS: yes GROCERY/LODGING: yes LAUNDROMAT: no AIRPORT: yes, 1/4 mile SEWER PUMPOUT: no STATE FERRY: no REPAIR FACILITIES: no HARBOR CAPACITY **REMARKS**:

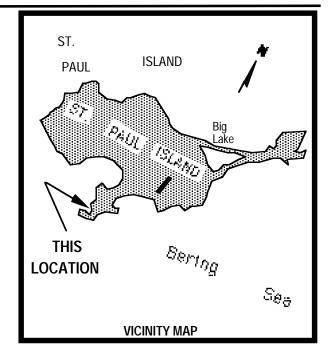
ST. GEORGE HARBOR



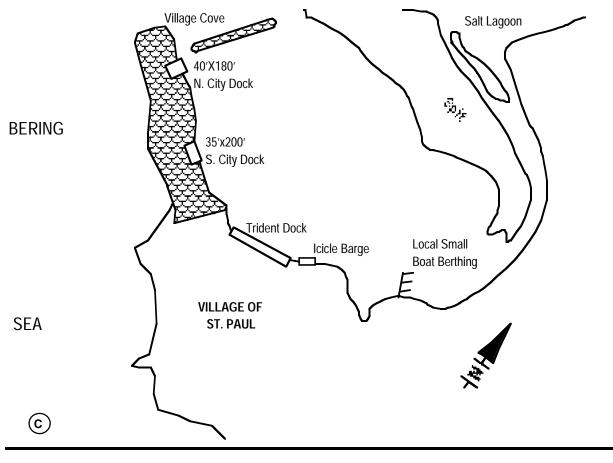
ST. PAUL HARBOR

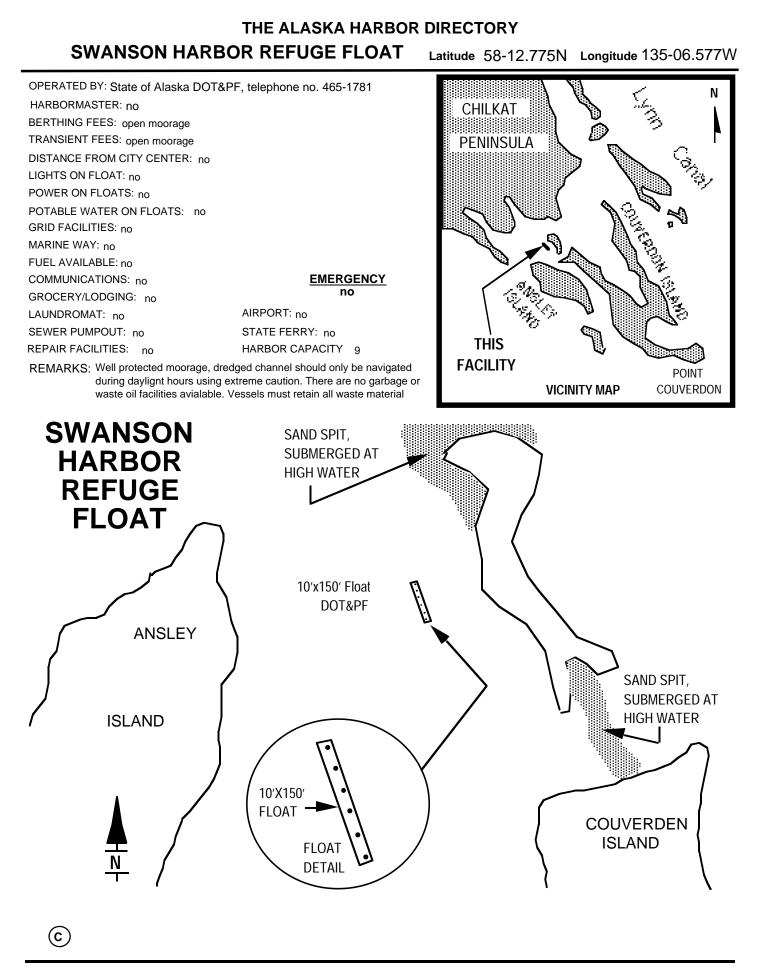
OPERATED BY: owned and operated by the City of St. Paul HARBORMASTER: yes, telephone no. 546-3140; monitors VHF 16 BERTHING FEES: none TRANSIENT FEES: \$1.50 per ft per 12 hr. uner 150', \$1.70 over 150' DISTANCE FROM CITY CENTER: 1/2 mile LIGHTS ON FLOAT: no POWER ON FLOATS: POTABLE WATER ON FLOATS: yes GRID FACILITIES: no MARINE WAY: FUEL AVAILABLE: in town EMERGENCY 546-3130 COMMUNICATIONS: yes GROCERY/LODGING: yes AIRPORT: yes LAUNDROMAT: yes SEWER PUMPOUT: no STATE FERRY: no REPAIR FACILITIES: no HARBOR CAPACITY **REMARKS**:

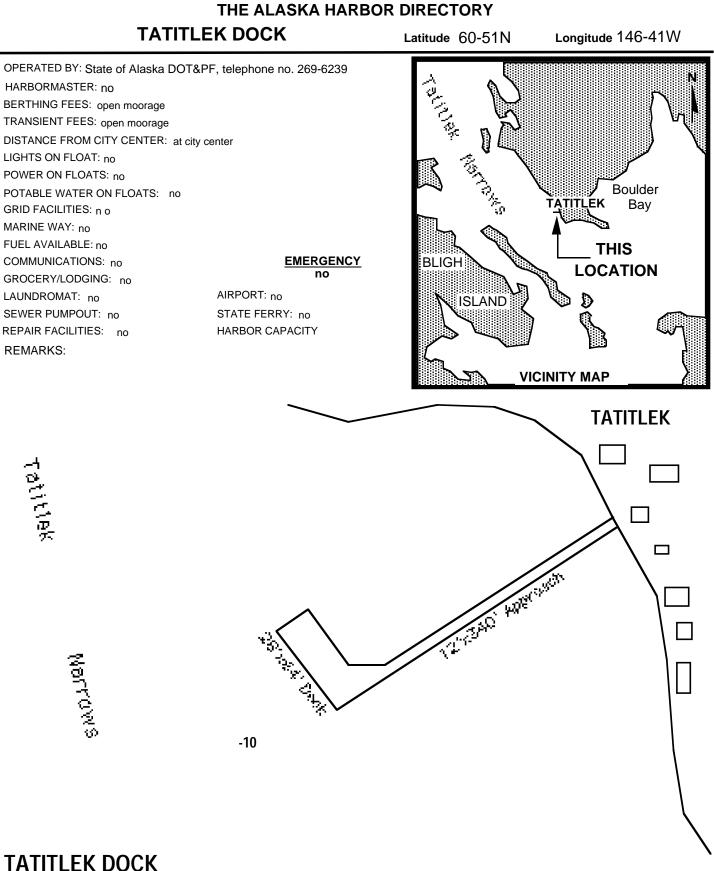
Latitude 57-07.743N Longitude 170-17.058W



ST. PAUL HARBOR






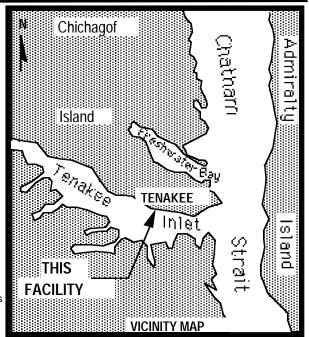


©

TENAKEE SPRINGS HARBOR

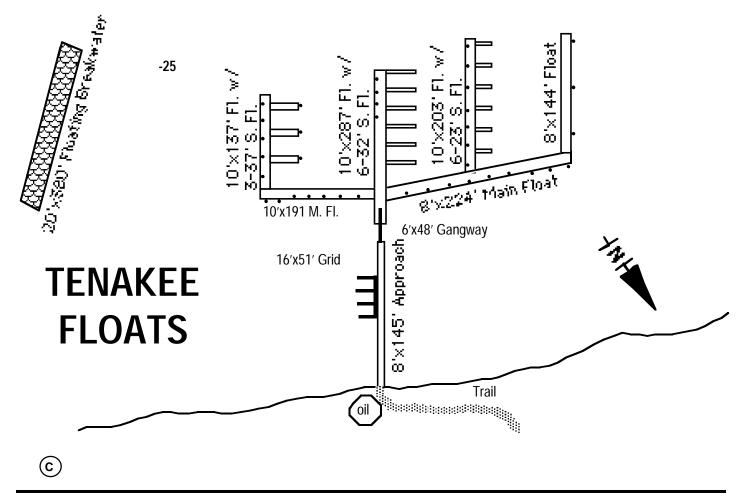
Latitude 57-46.686N Longitude 135-09.587





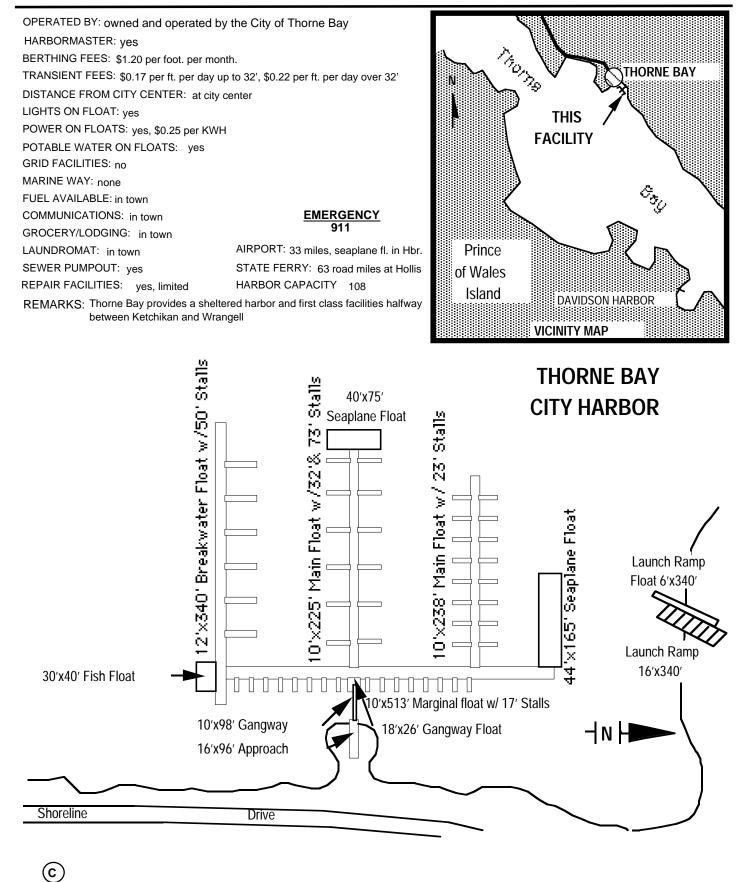
-50

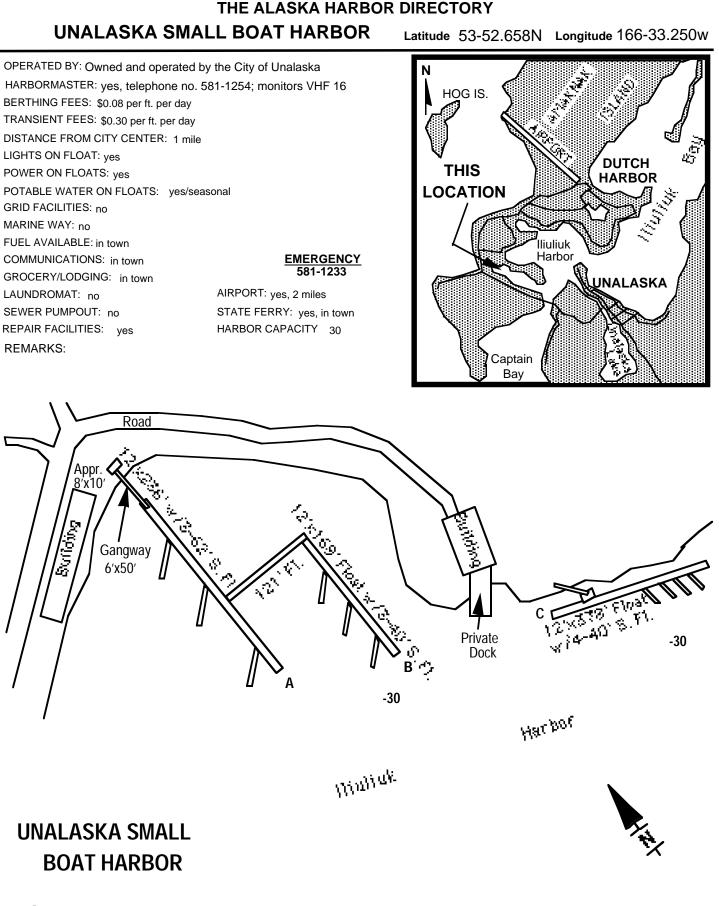
40'×320' Floating Breakwater



THORNE BAY CITY HARBOR

Latitude 55-40.974N Longitude 132-31.447W

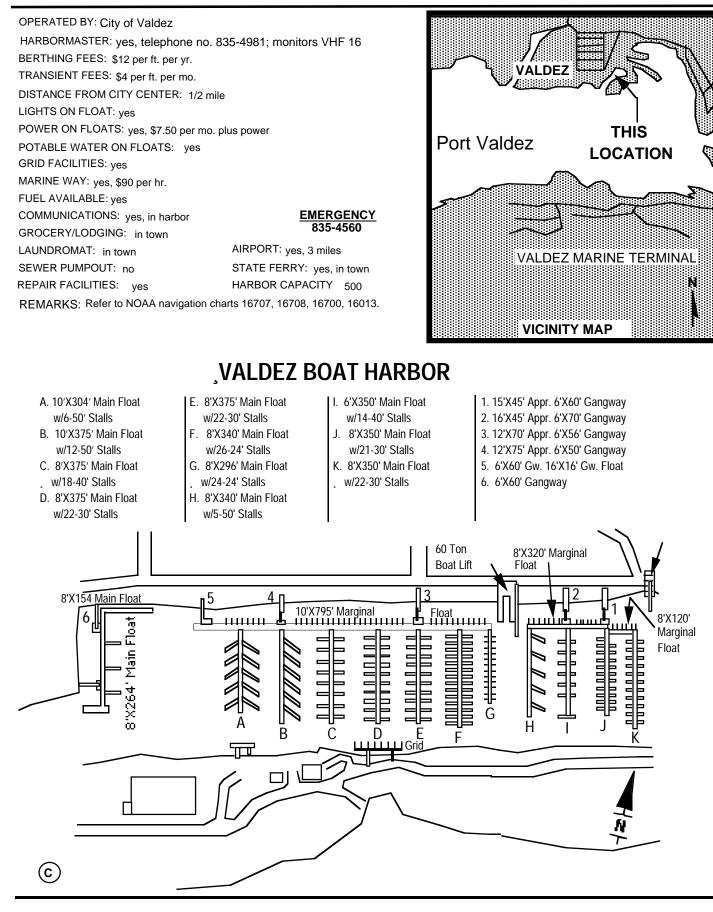




 \odot


VALDEZ HARBOR

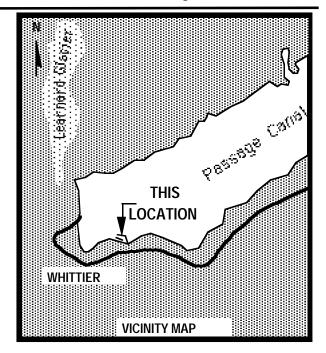
Latitude 61-07.372N Longitude 146-21.272W



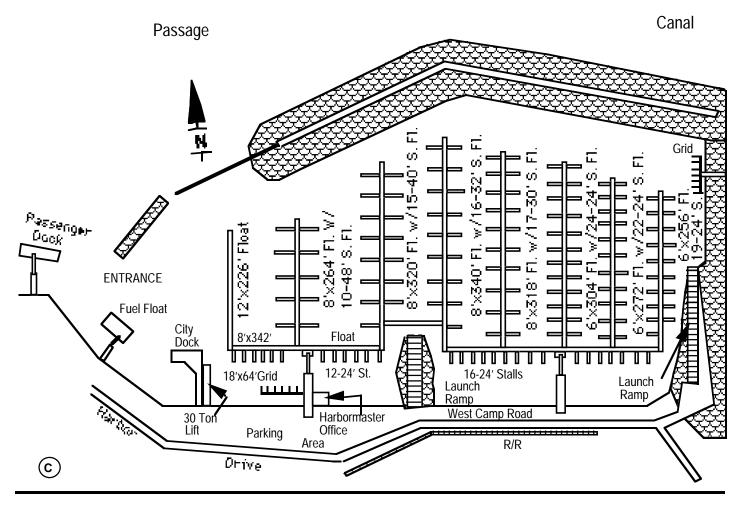
WHITTIER BOAT HARBOR

Latitude 60-46.682N Longitude 148-41.485W





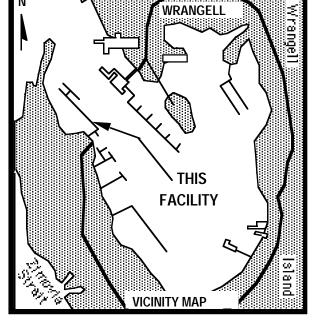
WHITTIER HARBOR

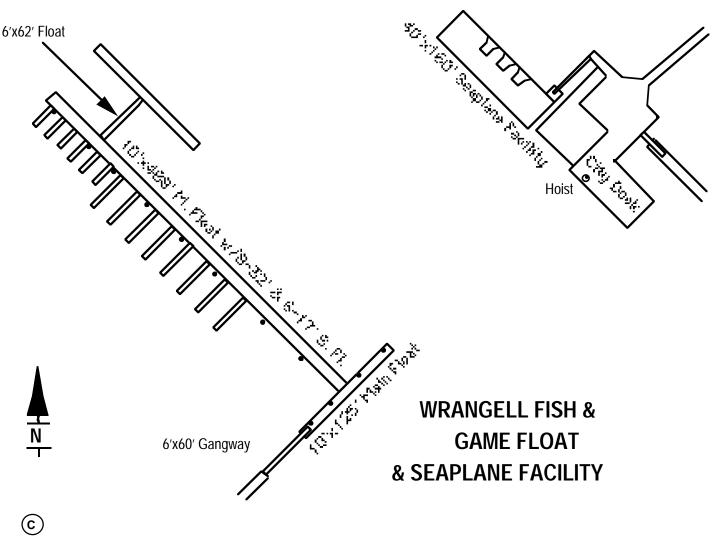


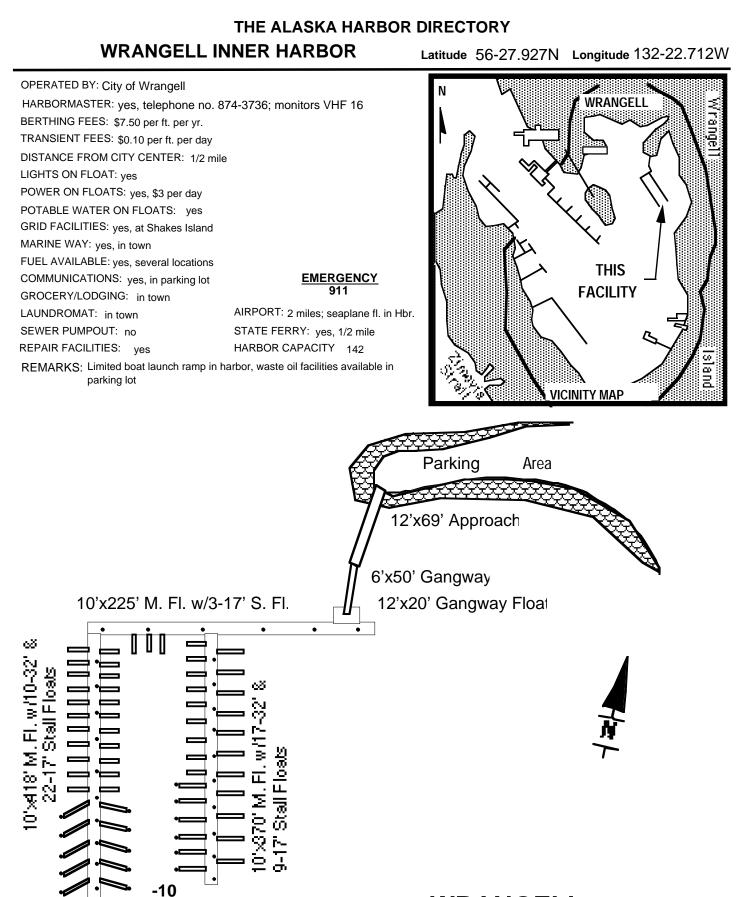
THE ALASKA HARBOR DIRECTORY WRANGELL FISH AND GAME FLOAT

Latitude 56-28.000N Longitude 132-23.109W

OPERATED BY: City of Wrangell HARBORMASTER: yes, telephone no. 874-3736; monitors VHF 16 BERTHING FEES: \$7.50 per ft. per yr. TRANSIENT FEES: \$0.10 per ft. per day DISTANCE FROM CITY CENTER: 1.25 miles LIGHTS ON FLOAT: yes POWER ON FLOATS: yes, \$3 per day POTABLE WATER ON FLOATS: yes GRID FACILITIES: yes, at Shakes Island MARINE WAY: in town FUEL AVAILABLE: yes, several locations COMMUNICATIONS: yes, top of gangway EMERGENCY 911 GROCERY/LODGING: in town LAUNDROMAT: in town AIRPORT: 2 miles; seaplane fl. in Hbr. SEWER PUMPOUT: no STATE FERRY: yes, 1.5 miles REPAIR FACILITIES: yes HARBOR CAPACITY 36 REMARKS: Waste oil disposal facilities only avialable at Standard Oil and Union Docks only.





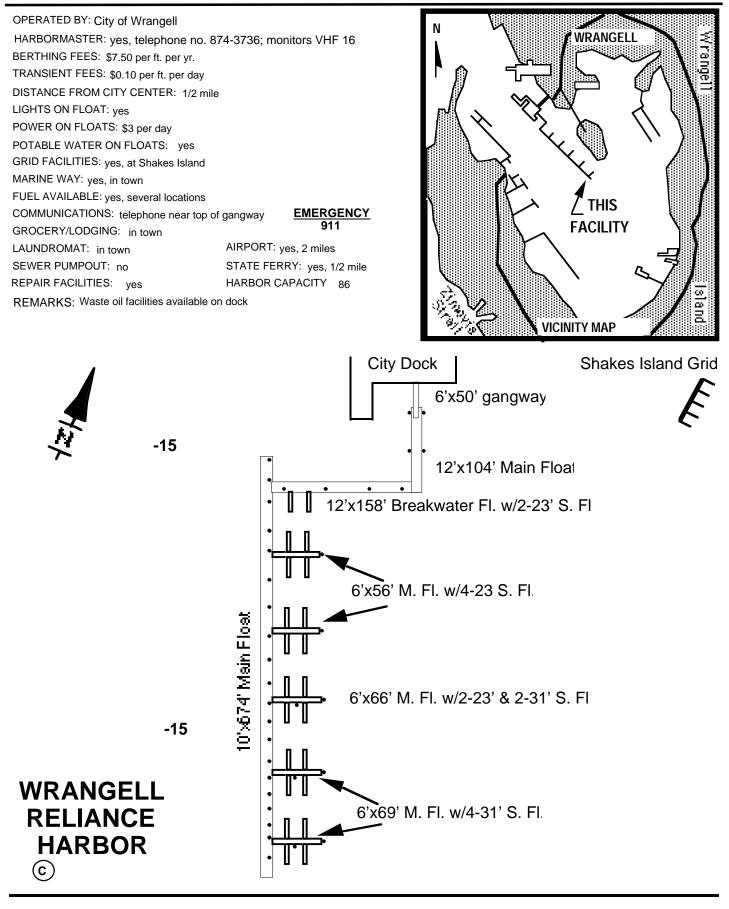


WRANGELL INNER HARBOR

C

THE ALASKA HARBOR DIRECTORY WRANGELL RELIANCE HARBOR

Latitude 56-27.942N Longitude 132-22.958W



THE ALASKA HARBOR DIRECTORY WRANGELL SHOEMAKER BAY HARBOR Latitude 56-25.013N Longitude 132-21.165W

anger,

WRANGELL

THIS

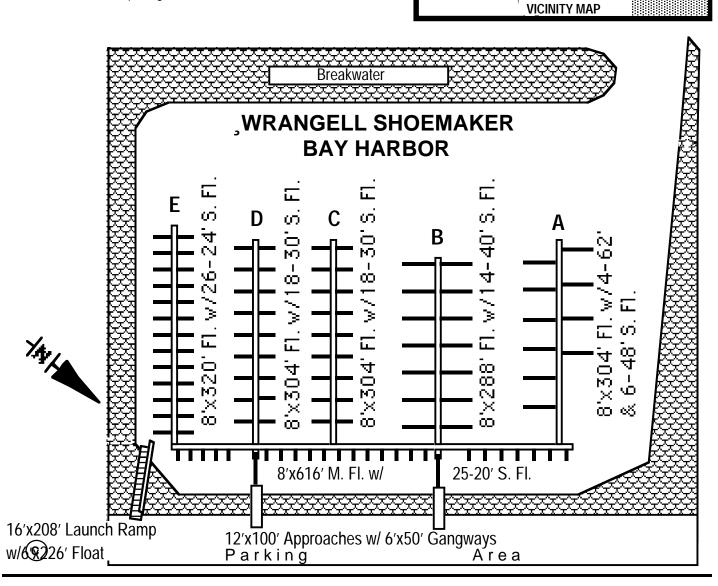
FACILITY

ISLAND

Eastern

and and a second

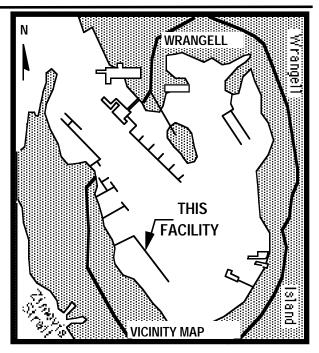
OPERATED BY: City of wrangell WRANGELL HARBORMASTER: yes, telephone no. 874-3736; monitors VHF 16 BERTHING FEES: \$7.50 per ft. per yr. INGUNB TRANSIENT FEES: \$0.10 per ft. per day DISTANCE FROM CITY CENTER: 5 1/2 miles LIGHTS ON FLOAT: yes POWER ON FLOATS: \$3 per day POTABLE WATER ON FLOATS: no ETOLIN GRID FACILITIES: no MARINE WAY: yes, in town FUEL AVAILABLE: yes, several locations EMERGENCY COMMUNICATIONS: in town 911 GROCERY/LODGING: in town LAUNDROMAT: in town AIRPORT: 5 miles Strant SEWER PUMPOUT: no STATE FERRY: yes, 5.5 miles REPAIR FACILITIES: ves HARBOR CAPACITY 259 REMARKS: Boat launch ramp available, all tides, waste oil disposal facilities available in parking lot.

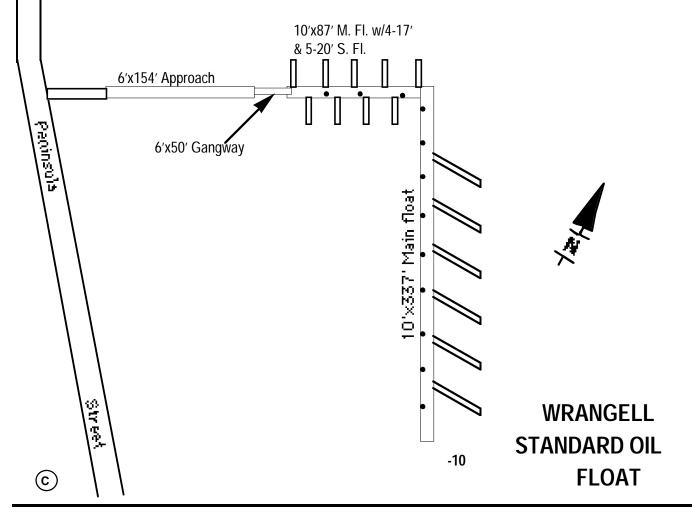


THE ALASKA HARBOR DIRECTORY WRANGELL STANDARD OIL FLOAT

Latitude 56-27.841N Longitude 132-22.928W

OPERATED BY: City of Wrangell HARBORMASTER: yes, telephone no. 874-3736; monitors VHF 16 BERTHING FEES: \$7.50 per ft. per yr. TRANSIENT FEES: \$0.10 per ft. per day DISTANCE FROM CITY CENTER: 1 mile LIGHTS ON FLOAT: yes POWER ON FLOATS: yes, \$3 per day POTABLE WATER ON FLOATS: yes GRID FACILITIES: yes, at Shakes Island MARINE WAY: yes, in town FUEL AVAILABLE: yes, several locations COMMUNICATIONS: telephone at head of approach EMERGENCY 911 GROCERY/LODGING: in town LAUNDROMAT: in town AIRPORT: 2 miles, seaplane fl. in Hbr. SEWER PUMPOUT: no STATE FERRY: yes REPAIR FACILITIES: yes HARBOR CAPACITY 48 REMARKS: Waste oil disposal facilities available at Standard Oil and Unocal Fuel Dock only.





YAKUTAT HARBOR

Latitude 59-34.049N Longitude 139-43.135W

