

USKH

GLACIER HIGHWAY AND BACK LOOP ROAD Intersection Safety Improvements (Project # 69003)

FRITZ COVE ROAD TO SEAVIEW AVENUE (Project #NH-0933(39)/68471)



### **GLACIER HIGHWAY IMPROVEMENT PROJECTS**



#### **Meeting Purpose**



The purpose of this meeting is to present the current planned improvements, answer questions, and take your comments. Your feedback will help us shape the design.



## Projects' Purpose



- Provide for future traffic growth
- Improve safety for vehicles, pedestrians and bicyclists



#### What's included?



- 6' sidewalks on both sides of the road
- 8' shoulders on both sides of the road
- Center turn lane from Back Loop Road to Seaview Avenue
- Left turn lane at Auke Bay Lab
- Improved lighting
- Intersection improvements at Fritz Cove Road and Back Loop Road

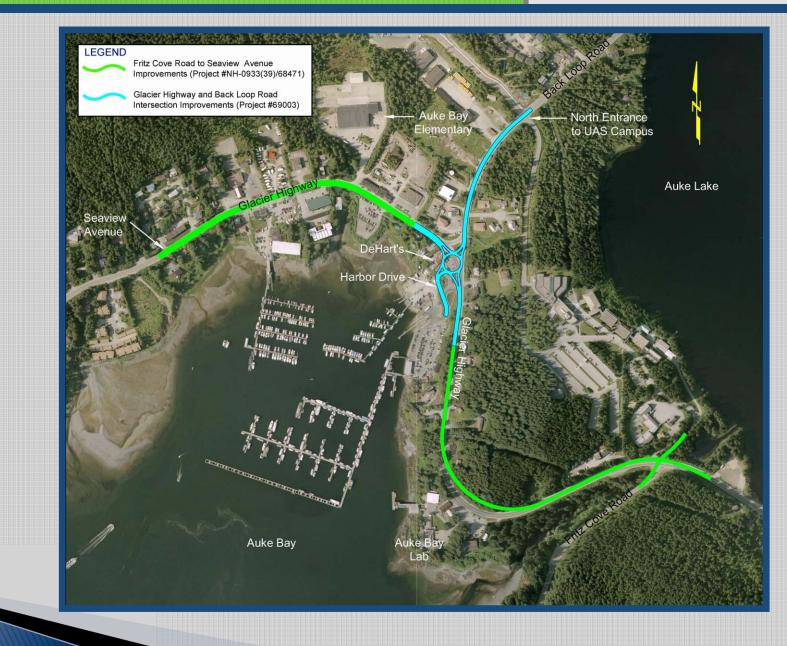


## **Two Projects**

USKH







## **Environmental Review Process**



#### National Environmental Policy Act (NEPA)

- Federally funded projects
- Potential impacts to the environment
- Process for coordination with public and agencies

#### State Project Environmental Form

- DOT&PF projects with state funds
- Evaluates same environmental factors as NEPA
- Process is less complicated



## **Environmental Review –**



ENT

Your input is appreciated! •Auke Bay Elementary traffic •Auke Bay Lab curve •Roundabout at Fritz Cove

#### Scoping

- Introduced project
- Gathered ideas/information from public and agencies

NFPΔ

Developed, refined range of alternatives

#### Alternatives

- Evaluated different project options
- Present proposed improvements
- Solicit comments from public and agencies
- Environmental Documents
  - Analyze environmental effects of alternatives
  - Describe proposed improvements, dismissed alternatives
  - Permits



## **Environmental Review – NEPA**



#### Scoping

- Introduced project
- Gathered ideas/information free Your input is wanted!
- Developed, refined range of al

#### Alternatives

- Evaluated different project options
- Present proposed improvements
- Solicit comments from public and agencies
- Environmental Documents
  - Analyze environmental effects of alternatives
  - Describe proposed improvements, dismissed alternatives
  - Permits



Your input is wanted! •Design refinement •Impact assessment

# **Environmental Review – NEPA**



#### Scoping

- Introduced project
- Gathered ideas/information from public and agencies
- Developed, refined range of

#### Alternatives

- Evaluated different project
- Present proposed improvem.
- Solicit comments from public a

#### Environmental Documents

- Analyze environmental effects of alternatives
- Describe proposed improvements, dismissed alternatives
- Permits



USKH

Documentation of how community's feedback was incorporated in the project development.

#### agencies

## **Environmental Review Process**



#### What environmental factors are considered?



JSKH







#### Cultural/Historical Resources

### What we heard....



- Mixed support for roundabouts
- Support for pedestrian improvements
- Concern about right of way needed for realignment of Auke Lab curve
- Concern about grade of Back Loop Road
- Desire to improve circulation at school




## What we've been up to



- Updated traffic projections
- Evaluated alternatives to roundabout at Fritz
  Cove Road intersection
- Reexamined Auke Bay Lab curve
- Considered realignment of Back Loop Roundabout
- Extended Fritz Cove Road to Seaview Avenue project limits
- Working with affected property owners

## **Fritz Cove Road Intersection**





- What are the problems?
  - Less than desirable sight distance
  - Exceeds DOT standards for delay





### Fritz Cove Road Intersection

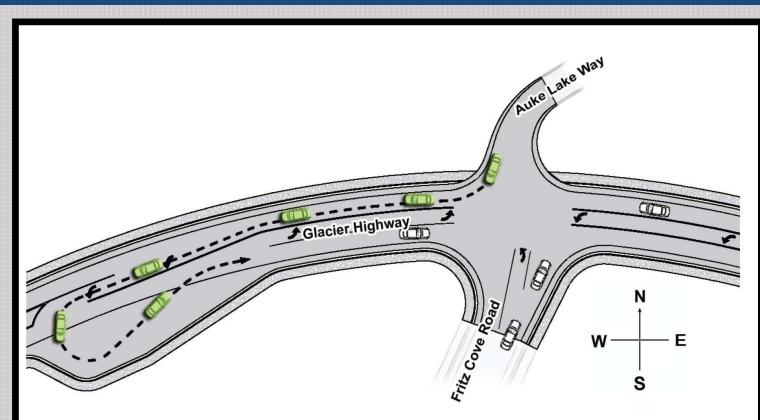






## **Fritz Cove Intersection**





#### What is an indirect left turn?

Drivers will have the option of making the indirect left turn OR turning left directly onto Glacier Highway. Indirect left turns are a way to improve capacity and safety at intersections. Traffic wishing to make a left turn would instead turn right and make a U-turn slightly down the road. These two turns are actually safer and more efficient than waiting for a large gap in traffic to make the left turn.

## **Fritz Cove Intersection**








## Auke Bay Lab Curve







#### • What are the problems?

- Curve does not meet current design standards
  - Radius
  - **Superelevation**
- Turning at Lab causes traffic to back up





#### Auke Bay Lab Curve



GLACIER HIGHWAY IMPROVEMENT PROJECTS



## Auke Bay Lab Curve







## **Improved School Circulation**



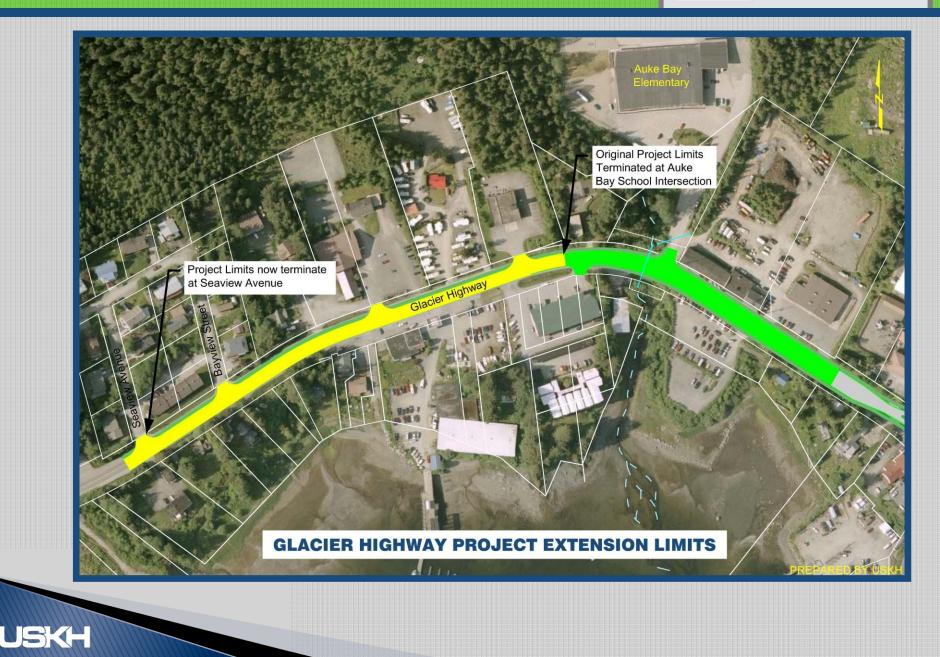




JSKH

#### **Project Limits—Extended to Seaview Avenue**







#### Back Loop Road/UAS Intersection



GLACIER HIGHWAY IMPROVEMENT PROJECTS




## **Back Loop Road Intersection**





#### What are the problems?

- Above average crash rates
- Non-standard layout
- Delay will exceed DOT standards





#### **Back Loop Road Roundabout**





## **Back Loop Road Roundabout**



- How to improve design?
  - Longer, flatter landings to make it safer for pedestrians and vehicles
  - Larger diameter
  - Include access to harbor



#### **Back Loop Road Roundabout**





## **DeHart's Appraisal & Acquisition**



- DOT&PF has started the appraisal process with property owners
- Process takes several months
- Acquisition process is established by law to ensure it is fair to both DOT&PF and the property owner

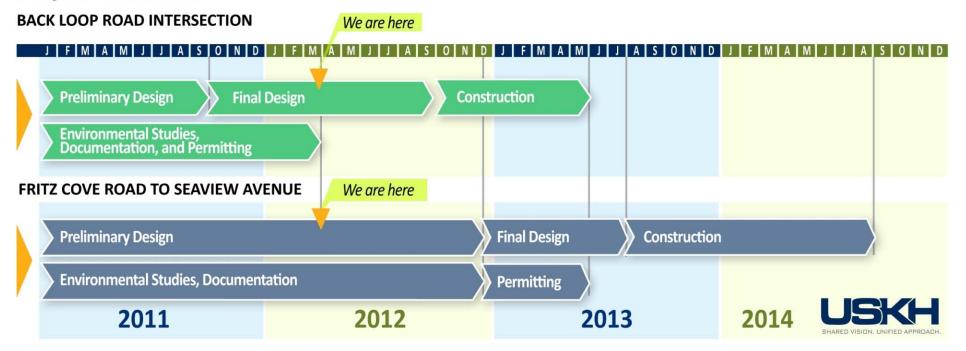


#### Schedule



#### **Project Schedule**

USKH







- Consider Public and Agency Input
- Refine Designs
- Assemble Environmental Documentation
- Complete the final designs
- See DOT&PF website for updates!
   <u>www.dot.state.ak.us</u>
   Go to Southeast Region Project Information
   Then click on Auke Bay Corridor Study







Greg Lockwood DOT&PF Project Manager 465-2393 greg.lockwood@alaska.gov

Nathan Leigh USKH Project Manager 790-2901

Please submit comments by May 12, 2012 glacierhwy@uskh.com







## **Proposed Typical Section**



