

# State of Alaska Department of Transportation & Public Facilities

2020-2023

**Statewide Transportation Improvement Program (STIP)** 

Approved June 29, 2023

### **Amendment 8**

To incorporate AMATS 2023-2026 TIP

Amendment 1

and Incorporated Administrative Modifications and Technical

Corrections



"Keep Alaska Moving through service and infrastructure."

# **How to Reach Us**

### **STIP Contact Information**

### **Division of Program Development**

P.O. Box 112500

3132 Channel Drive, Suite 200

Juneau, AK 99811-2500

PHONE: (907) 465-4070 (in Juneau) FAX: (907) 465-6984 (in Juneau)

TTY: (907) 465-3652

EMAIL: dot.stip@alaska.gov

INTERNET: http://www.dot.state.ak.us

### Prudhoe Bay Kotzebue Circle Gambell Fairbanks Tok Kotlik McGrath Talkeetna Holy Cross Glennallen Scammon Bay Anchorage Valdez Toksook Bay Bethel Cordova Homer Dillingham King Salmon

Barrow

### **Northern Region Planning**

Skagway

Yakutat

Phone: (907) 451-2385 Fax: (907) 451-2313 Sara.Lucey@alaska.gov

### **Central Region Planning**

Phone: (907) 269-0520 Fax: (907) 269-0521 David.Post@alaska.gov

Scammon Bay
Crooked C
Toksook Bay
Bethel

Dilling
Saint Paul

Ki

Unalaska

### **Southcoast Region Planning**

Phone: (907) 465-4477 Fax: (907) 465-2016

Kodiak

Marie.Heidemann@alaska.gov

## Anchorage Metropolitan Area Transportation Solutions

Adak

AMATS Planning Manager Municipality of Anchorage

P.O. Box 196650

Anchorage, AK 99519-6650 PHONE: (907) 343-8254 FAX: (907) 343-7998

aaron.jongenelen@anchorageak.gov

### Fairbanks Metropolitan Area Transportation System

FMATS MPO Coordinator City of Fairbanks

800 Cushman Street

Fairbanks, AK 99701-4615 PHONE: (907) 459-6786

FAX: (907) 459-6783 jackson.fox@fmats.us

DOT&PF Anchorage Area Planner

P.O. Box 196900

Anchorage, AK 99519-6900 PHONE: (907) 269-0507 FAX: (907) 269-0521

james.starzec@alaska.gov

DOT&PF Fairbanks Area Planner

2301 Peger Road

Fairbanks, AK 99709-5316 PHONE: (907) 451-2386 FAX: (907) 451-2313 randi.bailey@alaska.gov



### **U.S. DEPARTMENT OF TRANSPORTATION**

FEDERAL HIGHWAY ADMINISTRATION ALASKA DIVISION 709 W, 9<sup>TH</sup> STREET, ROOM 851 P.O. BOX 21648 JUNEAU, ALASKA 99802-1648

FEDERAL TRANSIT ADMINISTRATION 915 SECOND AVENUE, SUITE 3142 SEATTLE, WASHINGTON 98174

June 29, 2023

Mr. Ryan Anderson, P.E., Commissioner Alaska Department of Transportation and Public Facilities P.O. Box 112500 3132 Channel Drive Juneau, AK 99811

Subject: Federal Actions:

- 1) Approval of Air Quality Conformity Finding for AMATS 2023-2026 Transportation Improvement Program (TIP)
- 2) Approval of 2020-2023 Alaska Statewide Transportation Improvement Program (STIP) Amendment 8 to incorporate the AMATS 2023-2026 TIP Amendment 1

### Dear Mr. Anderson:

The Federal Highway Administration (FHWA) and Federal Transit Administration (FTA) have received Amendment 8 of the 2020-2023 Statewide Transportation Improvement Program (STIP) for review and approval to incorporate the AMATS 2023-2026 Transportation Improvement Program (TIP) Amendment 1. In addition, your submittal includes the regional Air Quality Conformity Analysis for the AMATS 2023-2026 TIP which the AMATS Policy Board approved on May 25, 2023. We are advised that the MPO TIP public review period satisfied the requirements for public review for this STIP Amendment 8.

In accordance with 23 CFR 450.220, the FHWA and FTA, based on the certification of the Statewide and metropolitan transportation planning process for and within the State of Alaska, hereby find that the actions described in the STIP Amendment are based on a transportation planning process that substantially meets the requirements of 23 CFR Part 450 Subparts A, B, C; 49 U.S.C. Sections 5303-5304; and 23 U.S.C. Sections 134 and 135. Therefore, the amendment is approved.

Approval of the STIP and amendments are not construed as a Federal-aid eligibility determination. Each project must satisfy the specific requirements of the program from which

the federal funds are solicited, as well as the other federal requirements before federal funds are authorized.

If you have any questions concerning our joint action of this STIP amendment, please contact Julie Jenkins, FHWA Finance Manager (907) 586- 7476, or Ned Conroy, FTA Community Planner at (206) 220-4318.

Sincerely,

GERALD L VARNEY Digitally signed by GERALD L VARNEY Date: 2023.06.30 07:13:16 -08'00'

Sandra A. Garcia-Aline Division Administrator Federal Highway Administration NED P CONROY Digitally signed by NED P CONROY Date: 2023.06.29 15:24:23 -07'00'

Susan Fletcher Acting Regional Administrator Federal Transit Administration

Electronically cc:

James Marks, Director, Program Development, DOT&PF
Adam Moser, Programming Manager, Program Development, DOT&PF
Judy Chapman, Northern Region Planning Chief, DOT&PF
Maren Brantner, STIP Manager, DOT&PF
James Starzec, AMATS Area Transportation Planner, DOT&PF
Aaron Jongenelen, AMATS Coordinator
Ned Conroy, Community Planner, FTA
Julie Jenkins, Finance Manager, FHWA

### 2020-2023 Alaska Statewide Transportation Improvement Program

Alaska Department of Transportation & Public Facilities

Division of Program Development and Statewide Planning

### Introduction to the STIP

The Alaska Statewide Transportation Improvement Program (STIP) is the state's four-year program for transportation system preservation and development. Federal statutes (23 USC 135) require that in order to use federal transportation funding, the state must develop a STIP. The STIP must cover all surface transportation improvements for which partial or full federal funding is approved and that are expected to take place during the four-year duration of the STIP. Alaska's surface transportation program is mostly driven by federal funds and requirements. It includes: interstate, state and some local highways, bridges, ferries, and public transportation.

There are many projects that are not required to be in the STIP. The STIP does not include aviation projects because Federal Aviation Administration (FAA) has its own similar system of project evaluation and funds distribution. Ports and harbors projects are not included in the STIP since financial assistance for ports and harbors is provided through the state-funded Municipal Harbor Facility Grant Program. Also, it is not required for the STIP to include wholly state-funded projects, or other projects that do not require action from the U.S. Department of Transportation.

### Overview

This document is the 2020-2023 STIP. It meets the requirements of Title 23 United States Code, Title 23 Code of Federal Regulations, and Title 17 of the Alaska Administrative Code. It is fiscally constrained based upon reasonably expected funding. Staff reviews projects in the STIP for consistency with local land-use and transportation plans, as well as with applicable state policies and plans including the Statewide Long Range Transportation Plan (SLRTP), the Highway Safety Improvement Plan (HSIP), the Alaska Statewide Active Transportation Plan, including regional transportation plans and others.

Projects in the STIP are consistent with, and implement, the policies of the SLRTP *Let's Keep Moving 2036: Policy Plan.* Following a risk-based analytical approach, the plan articulates policies for new facilities, modernization, system preservation, system management and operations, economic development, safety and security, livability, community and environment, and transportation system performance. It identifies action steps for each of the policy areas and identifies transportation performance measures. Plan documents include a Policy Plan, a Trends and System Analysis, and a Freight Element. The SLRTP is available on the DOT&PF website at <a href="http://dot.alaska.gov/stwdplng/areaplans/">http://dot.alaska.gov/stwdplng/areaplans/</a>.

The STIP is consistent with other planning efforts including: DOT&PF's HSIP, approved regional transportation plans (components of the SLRTP), Transportation Improvement Programs (TIPs) prepared by Metropolitan

Planning Organizations (MPO) in both Anchorage and Fairbanks, municipal comprehensive plans, and tribal transportation plans. The STIP also reflects the goals of the state administration to support economic development, and seeks opportunities to link resource-rich areas to the state's highway, port, and rail systems.

### **STIP Revisions**

STIP projects do not always proceed on schedule, so in order to maximize the state's ability to use its federal spending authority, projects not ready to advance at a critical time may yield their place in the schedule to other projects that are ready to go. Such changes require amendments to the STIP using procedures established in state and federal law and, except for minor or administrative changes, require a public notice and comment period. All revisions to the STIP have specific approval, review, and public notice requirements; all of which are reviewed, tracked, and approved by Alaska DOT&PF, Federal Highway Administration (FHWA), and Federal Transit Administration (FTA). There are three main types of STIP revisions: an amendment, an administrative modification, and an incorporation by reference.

Amendment (AMD): An amendment is a formal, publically noticed revision of the STIP required when making certain types of changes. Amendments are not complete until they are approved by FHWA and FTA. The department provides notice of a proposed amendment by publication of a notice in a newspaper of general circulation and by written notice informing MPO's, tribes, and others affected by the amendment. The notice describes the amendment and the effect of the amendment on the STIP, solicits comments, and provides for a comment period of 30 days following publication of the notice. An amendment is required when adding or removing a project from the STIP, when making changes to a project that have a significant increase or decrease in funding amount, a major change in fund scheduling, when adding a phase to a project, or when making major changes to the description and/or title of a project.

**Administrative Modification (AM):** An administrative modification is an informal revision of the STIP where the changes are minor and public notification is not required. An administrative modification may not affect fiscal constraint. Administrative modifications do not require FHWA or FTA approval.

**Incorporation by Reference (INC):** Transportation Improvement Programs (TIPs) are incorporated into the STIP by reference. Typically, the STIP will incorporate TIPs from MPOs, (see "Metropolitan Areas" below) and Federal agencies such as Western Federal Lands (WFL), and the Bureau of Indian Affairs (BIA).

### **Public Involvement**

Federal regulation, state regulation, state statute, and department policies and procedures govern public involvement in the transportation planning process. These laws and procedures guide the consultation and coordination required with tribes, MPO's, other (non-MPO) municipalities, and communities. DOT&PF solicits and evaluates public involvement during the project nomination period, during the public review period of the Draft STIP,

and when amending an approved STIP. Interested parties may submit comments via the internet at <a href="https://www.dot.alaska.gov/stip">www.dot.alaska.gov/stip</a> or to the planners in Anchorage, Fairbanks, or Juneau. A Regional Area Planner map can be found at the STIP website.

The department updates the STIP website often, making it the best place to check the dates for online meetings and public comment opportunities. <a href="http://www.dot.alaska.gov/stip">http://www.dot.alaska.gov/stip</a>.

### Fixing America's Surface Transportation (FAST) Act

On December 4, 2015, President Obama signed the Fixing America's Surface Transportation (FAST) Act (Pub. L. No. 114-94) into law – the first federal law in over a decade to provide long-term funding certainty for surface transportation infrastructure planning and investment. The FAST Act authorizes \$305 billion over federal fiscal years 2016 through 2020 for highway, highway and motor vehicle safety, public transportation, motor carrier safety, hazardous materials safety, rail, research, technology, and statistics programs. As this STIP includes years beyond the Fast Act, it is assumed that available funding will continue to increase at a rate of 2% annually beyond the FAST Act years.

### FFY20 FAST Act Funding for Alaska



The FAST Act maintains performance-based multimodal programs and reforms established under the Moving Ahead for Progress in the 21st Century (MAP-21) Act by focusing on safety, maintaining infrastructure condition, reducing traffic congestion, improving efficiency of the system and freight movement, protecting the environment, reducing delays in project delivery and, for the first time, providing a dedicated source of funding for freight projects.

The FAST Act provides for a predictable, long-term funding certainty for surface transportation infrastructure planning and investment through core formula programs such as:

- National Highway Performance Program (NHPP),
- Surface Transportation Block Grant Program (STBGP),
- Congestion Mitigation and Air Quality Improvement Program (CMAQ),
- Highway Safety Improvement Program (HSIP),
- Railway-Highway Crossings (set-aside from HSIP),
- Metropolitan Planning,
- National Highway Freight Program (NHFP), and the
- Ferry Boat Formula Program.

For more detailed information regarding the FAST Act, please visit the web site: http://www.fhwa.dot.gov/fastact/

### **Other Project Categories**

**Highway and Transit Maintenance and Operations (M&O)** - After a project is completed and opened to public use, it is included in the department's routine maintenance schedule. Federal planning regulations require the STIP demonstrate that appropriate funds are available to adequately maintain and operate the surface transportation system as a whole. Most of the funds used to pay for maintenance and operations are state funds in the annual state operating budget.

Maintenance and operation forces are organized geographically into regions, with field offices in Fairbanks, Anchorage, and Juneau. The field offices manage highway maintenance stations distributed along the highway system and at key airports. Each region is staffed to adequately operate and maintain Alaska's highways. Maintenance is the responsibility of the state or local agencies that own and operate the roads and typically is not eligible for federal funding assistance, although certain types of preventive maintenance activities are eligible for federal funding.

Maintenance and operation responsibilities include all the activities to keep our state highways, bridges, airports, buildings, and harbors in good condition and safe for the traveling public. These include pavement repair, snowplowing, snow hauling, brush cutting, guardrail repair, sign maintenance, street/traffic light repair, drainage structures, fence maintenance, airport light repair, airport safety, security, and facility repairs.

**Metropolitan Planning Organizations (MPOs)** - Federal regulation requires that each state transportation department develop a STIP for all areas of the state outside of MPOs. For metropolitan areas, the MPOs develop their own TIPs, which are approved by the Governor or his/her delegate and are incorporated by reference into the STIP. Alaska has two MPOs: Anchorage Metropolitan Area Transportation Solutions (AMATS), and Fairbanks Area Surface Transportation (FAST). Each TIP and all amendments are incorporated by reference into the STIP and are linked to the STIP website at <a href="https://www.dot.alaska.gov/stip">www.dot.alaska.gov/stip</a>.

Public and Human Service Transportation (Transit) projects in the STIP - The Federal Transit Administration (FTA) administers several public and human services transportation grant programs that provide financial assistance to develop new transit systems and to improve, maintain, and operate existing systems. Like highway federal-aid programs, each public transportation program has different requirements intended to meet specific needs as determined by Congress. While some funds flow directly from FTA to designated recipients with the legal authority to receive and dispense federal funds, such as cities, towns, regional governments, Alaska railroad, or transit authorities, DOT&PF administers many of the grant programs in Alaska according to the specific requirements of each.

### EPA Air Quality Issues and Congestion Mitigation and Air Quality (CMAQ) Projects

Alaska has air quality nonattainment areas and maintenance areas. "Nonattainment" areas are those areas that fall below air quality standards. "Maintenance areas" are those that now meet air quality standards, but need funds to maintain the improvements and programs that brought their air quality up to acceptable standards.

- Portions of Anchorage and the Fairbanks North Star Borough are classified as maintenance areas for carbon monoxide (CO).
- Juneau's Mendenhall Valley and portions of Eagle River are currently classified as coarse particulate matter (PM-10) maintenance areas.
- A portion of the Fairbanks North Star Borough has been classified as a nonattainment area for fine particulate matter (PM-2.5).

While the air quality of Alaska cities has improved dramatically for CO and PM-10 since the early 1980s, Anchorage, Fairbanks, and Juneau are required to continue to measure air quality impacts of transportation projects under the federal Clean Air Act. These communities, with assistance from the Alaska Department of Environmental Conservation (ADEC), must periodically prepare updates to the State Implementation Plan (SIP) that demonstrates maintenance of CO and PM air quality standards.

The Clean Air Act prohibits federal actions that could cause new air quality violations or otherwise jeopardize attainment of air quality standards. This policy requires a review of all planned transportation projects in Alaska's nonattainment and maintenance areas to ensure they will not lead to decreased air quality. This analysis, known

as "transportation conformity," requires a demonstration that highway and transit projects are consistent with the most recently approved maintenance SIP emissions budget for CO and/or PM, now and in the future.

Metropolitan Transportation Plans (MTP) and TIP projects proposed for construction within air quality nonattainment and maintenance areas must undergo regional and project-level analysis to make sure they conform to the SIP. Regional analysis looks at the combined emission impacts of all projects in an area for each year within the TIP timeframe, an approximately twenty-year period. The regional analysis must consider all transportation projects, regardless of funding source. Project-level analysis looks at the emission impacts at the project location to ensure no new localized "hot-spot" violations of the air quality standards will result.

Air Quality Emission Caps - In nonattainment and maintenance areas air quality emission budgets are required as part of approved SIPs for communities. These approved conformity caps or air emission 'budgets' cannot be exceeded in future years. Conformity is a requirement where the TIPS and MTPs are shown to not exceed the emission budgets or that projects will not cause or increase any air quality problems. Federal rules require that conformity determinations on TIPs and MTPs be updated within 18 months of any newly approved emission budget. Federal rules also require that conformity determinations on TIPS and MTPs are updated every 4 years to incorporate the latest planning assumptions, growth projections, vehicle miles travelled (VMT), and fiscal constraint. Additionally, conformity determinations are required when changes or amendments to TIPS and MTPs trigger the requirement. Limited maintenance plans, such as those for carbon monoxide in Anchorage and Fairbanks, and particulate matter (PM10) in Eagle River and Juneau, do not require the emission budget test, but they still require a conformity determination.

**Rural Particulate Matter -** Recent air monitoring in rural areas of Alaska indicates that some areas experience high concentrations of particulate, mostly dust. One source of the particulate matter in these communities is the road dust from the use of vehicles (cars, trucks, and four-wheelers) on unpaved roads. DOT&PF and ADEC are working together to identify possible solutions to the problem. Community outreach is underway in some areas to bring local ideas into the process:

- watering roads during dry periods,
- use of chemical additives (salts) mixed with water to alleviate dust,
- speed limits and limiting mechanized travel,
- rerouting traffic away from elder's homes or schools (areas with sensitive people: elders and children), and
- road paving.

All control options have both advantages and disadvantages. In order to find a practical option for each area, it will likely be necessary to tailor a specific solution to that area.

### **Project Programming in the STIP**

The STIP is made up of projects, divided into phases, scheduled according to the time estimated to accomplish each phase and the funding needed to complete it. Each funding source has different requirements or objectives, so the final selection of projects for the STIP depends on the available funding.

**Multi-Phase**, **Phase 0 –** This phase identifies programs that have multiple projects and for individual projects where the phases of work required for the improvements have yet to be defined. Examples include;

- Anchorage Metropolitan Area Transportation Solutions (AMATS) and the Fairbanks Area Surface Transportation (FAST) Community Transportation Program Allocations,
- · Recreational Trails Program,
- Transportation Alternative Program,
- · Pavement and Bridge Rehabilitation Program,
- Highway Safety Improvement Program, and the
- Alaska Railroad and Public Transit System Programs.

**Miscellaneous/Other, Phase 9 –** This phase identifies projects which do not result in <u>physical</u> construction. Examples of projects include bridge inspections, workforce development, safety education programs, inventory and condition surveys, information technology, and planning activities not funded directly with dedicated planning funding.

**Statewide Planning and Research, Phase 8 –** This phase is used for planning and research, development, and technology transfer (RD&T) activities funded with dedicated planning funding.

Design (Preliminary Engineering), Phase 2 - The design or preliminary engineering phase outlines a project and through increasingly detailed steps refines the project to develop highly specific project plans that construction contractors use to guide their work. A larger or more complex project may include a reconnaissance study to outline the issues involved, identify and analyze alternative solutions, and provide comparisons of the alternatives. Every project will entail some level of environmental review; the more complex or controversial projects may need detailed environmental impact studies, while simpler, routine projects may qualify for categorical exclusions. During the environmental review, design staff develops practicable or reasonable alternatives to the extent necessary to evaluate environmental impacts and estimate costs. Not all costs can be identified at this point, however, that will come as the project is further developed.

The design process also includes preliminary right of way and utility identification and, if needed, detailed right of way and utility phases. Some projects may warrant a project-specific public involvement plan (PIP) to inform the public and to ensure that all reasonable alternatives are identified and that public and agency concerns are considered and addressed before committing to a preferred action. Support groups such as bridge,

geotechnical/materials, hydrology, traffic, right-of-way, surveying, and utilities will also prepare specific studies, reports and design documents as needed as the project progresses.

**Right of Way, Phase 3** - During the design phase the right-of-way (ROW) staff review the preliminary plans for each alternative under consideration in the environmental process. The staff prepares base maps and estimates of the probable number of parcels for each alternative and their acquisition and relocation costs. Each alternative is also assessed in terms of the number and socio-economic effects of residential and business relocations it causes. The results are included in the project's environmental document.

After the design of the project is completed and approval is given to move ahead, the ROW staff appraise the fair market value of land needed, including affected improvements, negotiate property acquisitions, relocate any displaced persons or businesses, and certify the department's ownership or land interest. They also are charged with controlling encroachments and disposing of lands no longer needed for public use.

Construction, Phase 4 - The construction phase includes all activities involved in building or altering an existing road or structure, including clearing land, demolition, excavation, moving material to establish curve and grade, drainage, fill, pavement, erection of bridges, guardrails, traffic signals, lighting, culverts, and traffic control. Depending on the project and location, it may also include temporary detours, steps to prevent or mitigate environmental problems and landscaping. Construction may take anywhere from a few days or weeks to several years to complete.

**Utilities, Phase 7 -** For each alternative under consideration in the design phase, the utilities engineer reviews preliminary plans that show line, grade, slope limits, and clear zone widths, and the plans are shared with the affected utility companies. The utility determines the adjustments and relocations necessary to avoid conflict with the project (which may warrant revising design plans), designs the changes to its facilities, and prepares plans and cost estimates to support the relocation agreement. In some cases, DOT&PF or a consultant performs the utility relocation design for relocation work to be included in the contract. The utilities engineer will verify adjustments or relocations necessary for each alternative and rough cost estimates. If additional right-of-way is necessary to accommodate utility relocation, these requirements will be shared with the ROW section for inclusion into the ROW cost estimates. After the design is completed and the project is approved to proceed, utility relocations may begin. Relocation may be performed by the utility company, by a contractor managed by utility or the department, or as part of the department's highway contract.

Each of these phases may involve anywhere from a few months to many years to complete. Some projects require all of these phases, while others may need only design and construction phases. In addition, depending on the complexity of the project, each phase may consist of a number of intermediate stages. The life of a project, from identification to completion may range from a few months (rare) to many years.

# Transportation Performance Management and Performance Based Planning and Programming (TPM and PBPP)

Transportation Performance Management (TPM) is a strategic approach that uses system information to make investment and policy decisions to achieve national performance goals.

In short, Transportation Performance Management:

- Is systematically applied, a regular ongoing process.
- Provides key information to help decision makers allowing them to understand the consequences of investment decisions across transportation assets or modes.
- Improves communications between decision makers, stakeholders and the traveling public.
- Ensures targets and measures are developed in cooperative partnerships and based on data and objective information.

When implemented effectively, performance management can improve project and program delivery, inform investment decisions, focus staff on leadership priorities, and provide greater transparency and accountability.

### **Federal Regulations**

The Federal Transportation Acts, MAP-21 and the FAST, set forth seven national goals for the Federal-aid highway program (23 USC 150 (b)) and identified seven performance measure areas.

The national goals outlined in 23 USC 150 (b) are:

- (1) Safety: To achieve a significant reduction in traffic fatalities and serious injuries on all public roads.
- (2) Infrastructure condition: To maintain the highway infrastructure asset system in a state of good repair.
- (3) Congestion reduction: To achieve a significant reduction in congestion on the National Highway System.
- (4) System reliability: To improve the efficiency of the surface transportation system.
- (5) Freight movement and economic vitality: To improve the National Highway Freight Network, strengthen the ability of rural communities to access national and international trade markets, and support regional economic development.
- (6) Environmental sustainability: To enhance the performance of the transportation system while protecting and enhancing the natural environment.
- (7) Reduced project delivery delays: To reduce project costs, promote jobs and the economy, and expedite the movement of people and goods by accelerating project completion through eliminating delays in the project development and delivery process, including reducing regulatory burdens and improving agencies' work practices.

The performance measure areas outlined in 23 USC 150(c) are:

- (1) Pavement condition on the Interstate System and on remainder of the National Highway System
- (2) Performance of the Interstate System and the remainder of the NHS

- (3) Bridge condition on the NHS
- (4) Fatalities and serious injuries both number and rate per vehicle mile traveled on all public roads
- (5) Traffic Congestion
- (6) On-road mobile source emissions
- (7) Freight movement on the Interstate System

### **DOT&PF Performance Management**

Per 23 USC 150 (d) the DOT&PF has set performance targets in support of national performance measures. The DOT&PF collaborated with Metropolitan Planning Organizations (MPOs) and other stakeholders to finalize targets. All targets have been sent to FHWA. With the exception of the safety and on-road mobile source emissions, performance measure and targets are focused on the National Highway System.

This 2020-2023 STIP helps to implement the Alaska Long Range Transportation Policy Plan and the Transportation Asset Management Plan. This STIP includes projects that will help Alaska meet performance targets and make progress toward national goals and performance measures. These include a variety of projects focused on improving pavements, rehabilitating or replacing deficient bridges, and reducing fatalities and injuries.

Alaska DOT&PF is actively working toward linking plans and programs with a performance based planning and programming approach. Below is a description of current project selection processes that are in place for the National Highway Performance Program, National Highway Freight Program, Highway Safety Improvement Program, Congestion Mitigation and Air Quality Program and Alaska Community Transit Program. These are the programs that have the most impact on performance measure and target attainment; therefore, project selection processes for these programs should prioritize projects which will help the State to meet performance targets. There are other projects and programs that may minimally contribute. For example, the Community Transportation Program (funded with Surface Transportation Program funding) funds road improvements for non-NHS roads, but often provide safety improvements that help the state to meet safety targets.

### **National Highway Performance Program**

Preliminary criteria have been developed for ranking projects using a performance-based planning approach. The following criteria were established: safety, pavement condition, bridge condition, traffic (AADT), and unique benefits. The NHS projects in the STIP have been through the ranking process as a trial; however, most projects were already initiated and the ranking did not drive individual project selection and programming. The ranking process is now being applied to all new projects starts.

The process is still in the beginning stages leaving room for improvement, especially regarding data collection and comparison of disparate project data, including project cost, readiness, geographic factors, and other unknown factors. Additional research and work is necessary to refine the process. Recently, a research project has begun to

evaluate the current criteria and process used, using a prominent research firm and a Technical Advisory Committee to guide and assist with the process. While the ranking process is not yet fully developed and implemented, the NHPP projects in this STIP are anticipated to help the state meet targets by addressing safety concerns, deficient bridges, and poor pavement conditions. Alaska is currently meeting and on track to continue to meet targets for the National Highway System.

### **National Highway Freight Program**

Alaska has developed a Statewide Freight Plan consistent with federal guidance as specified in the Fixing America's Surface Transportation (FAST) Act. The FAST Act calls for State Freight Plans to identify the intended use of National Highway Freight Program funds; the LRTP does not contain projects, so this information is presented in separate Freight Investment Element Implementation Guidance. This document can be found at <a href="http://dot.alaska.gov/stwdplng/areaplans/modal\_system/freightplan.shtml">http://dot.alaska.gov/stwdplng/areaplans/modal\_system/freightplan.shtml</a>.

A list of potential NHFP projects was developed by Alaska DOT&PF, which requested input (through the Plan's Freight Working Group) from a diverse range of stakeholder including AMATS, FAST, the Alaska Railroad Corporation (ARRC), Fairbanks International Airport, Ted Stevens Anchorage International Airport, and the Port of Anchorage. While only a limited number of these projects can be funded through the NHFP, it is important to recognize the full list of opportunities, many of which may be advanced through other means. The "long list" of projects was reviewed with the proposing agencies. Based on their input, and on Alaska DOT&PF's goal of balancing investments across geographies, modes, and freight activities to address the needs and opportunities identified in the LRTP Freight Element, a plan for utilizing Alaska's NHFP funds was developed.

### **Congestion Mitigation and Air Quality Improvement Program**

CMAQ projects are chosen using emissions data and other congestion and traffic and emission modeling tools. Projects which will reduce mobile source emissions with quantitative results, especially in nonattainment areas, rank highest. Many projects can be hard to rank, due to difficulty in measuring emission reductions relative to project improvements.

### **Highway Safety Improvement Program**

Regional Traffic and Safety Engineers in Alaska's three regions (Northern, Central, and Southcoast) screen crash data and consider other information to identify projects. Projects can be either ranked or non-ranked. Ranked projects are implemented at locations with high crash history and are ranked by analyzing the benefit cost of specific safety-related improvements using estimated crash reduction factors and improvement costs. Non-ranked projects are implemented at locations with potential for severe crashes identified in State Highway Safety Program (SHSP) strategies and may be spot or system-wide improvements. System-wide, or systemic, improvement projects are implemented to reduce potential for fatal and serious injuries by mitigating road conditions or characteristics associated with specific crash types.

The regions conduct follow-up studies to determine the effectiveness of completed projects. HQ Traffic and Safety summarizes the overall effectiveness of the statewide program in the annual HSIP Report. The HSIP Handbook provides additional detail: <a href="http://dot.alaska.gov/stwddes/dcstraffic/pop\_hsip.shtml">http://dot.alaska.gov/stwddes/dcstraffic/pop\_hsip.shtml</a>

### **Alaska Community Transit Program**

Alaska's goals and objectives for rural transit systems are:

- Goal 1: Reduce the number of vehicles that have passed their ULB life by 3% annually.
  - Prioritize the replacement of vehicles that have passed their ULB.
- Goal 2: Reduce the number of vehicles not in a SGR by 3% by 2020.
  - Dispose of vehicles that pose an irreparable unacceptable safety risk or provide the necessary repairs and/or refurbishment to place the vehicles back in SGR status.

Grant applications for the purchase of transit vehicles and facilities are accepted by DOT&PF annually. The following are considered when prioritizing investments:

- Availability of match funds
- Replacement capital takes precedent over expansion capital
- Location of the public transit system. Buses are more difficult to maintain in rural and landlocked areas. In addition, it takes longer for delivery of a vehicle, as much as 9 to 12 additional months
- Vehicle minimum age standard is met or exceeded
- Vehicle minimum mileage standard has been met or exceeded
- Potential of refurbishment
- Spare ratio

The Federal Transit Administration (FTA) also accepts applications twice a year. Once for Bus and Bus Facilities and the second time for Low or No Emission Vehicles. These applications are considered discretionary and scored by FTA.

### The STIP Website

<u>www.dot.alaska.gov/stip</u> is where you will find the most current information on the STIP and the projects planned for your area.

### **STIP and Project Reporting Tools**

There are several ways to view the current approved STIP and historical STIP documents, all of which are linked to the main STIP website. The official version of the STIP is the PDF version linked to the main site and the most recently approved on the revision summary table. The official version will be a complete packet including contact information, this introduction, project pages, and other relevant information located in the appendices at the end.

Every time the STIP is updated, the details will be added to the revision table along with a link to the approved STIP associated with that revision.

The live search (<a href="http://www.dot.state.ak.us/stwdplng/cip/stip/search.shtml">http://www.dot.state.ak.us/stwdplng/cip/stip/search.shtml</a>) allows users to select STIP project information based on filters they choose. If no filters are chosen, all projects in the STIP will be listed. Using this tool, a user can get a custom list of STIP projects, choose how they are sorted, and decide whether they want a report in Excel or HTML format. It is also possible to search the STIP by program, such as all project that have been awarded through the Community Transportation Program (CTP), or all NHS program projects. If you query a programmatic Need ID, and select "Show IRIS Projects", the individual projects under that program will be identified, and include the status, and project manager. If a user is interested in projects receiving a specific funding type, using the fund class search a report can be generated to show all projects that have the selected funding, such as safety or Surface Transportation Program (STP) funds. You may also search all active Statewide Projects, including state funded projects at <a href="http://dot.alaska.gov/projects-status/">http://dot.alaska.gov/projects-status/</a>. As always, you can also contact area planners with any specific program questions and they will be happy to provide detailed information. Contact information is provided in the STIP introduction and on the STIP website.

If you have trouble accessing information, or want to report an issue, please contact the STIP office for assistance.

### **Alaska Statewide Transportation Improvement Program**

### Procedures for Revisions

### Introduction

The purpose of the State Transportation Improvement Program (STIP) Manual is to set forth definitions and procedures to be used for processing revisions to the Statewide Transportation Improvement Program (STIP) and the process to incorporate Metropolitan Planning Organizations (MPOs) Transportation Improvement Programs (TIPs).

Agencies involved in this process include DOT&PF, the MPOs, the Federal Highway Administration (FHWA), and the Federal Transit Administration (FTA). Alaska has two MPOs: the Anchorage Metropolitan Area Transportation Solutions (AMATS) and Fairbanks Area Surface Transportation Planning (FAST).

Transportation Improvement Programs (TIPs) developed by Metropolitan Planning Organizations (MPOs) are incorporated into the STIP. If the MPOs have definitions outlined within their operating agreements or procedures for TIP administrative modifications and amendments that are in accordance with the provisions of 23 CFR 450, then those definitions may be used. If amendment and administrative modifications definitions are not included, or not in accordance with 23 CFR 450, then the definitions below shall apply to MPO TIPs.

Concerning the TIP, the procedures section of this document covers the procedures only for incorporation of the TIP into the STIP. The MPOs have independent procedures established for the development of the TIP and TIP revisions, including public and committee reviews.

The following criteria have been developed for processing administrative modifications and amendments to the STIP/TIP in accordance with the provisions of 23 CFR 450.

### **Definitions**

Administrative Modification: Per 23 CFR 450.104, Administrative modification means a minor revision to a long-range statewide or metropolitan transportation plan, Transportation Improvement Program (TIP), or Statewide Transportation Improvement Program (STIP) that includes minor changes to project/project phase costs, minor changes to funding sources of previously included projects, and minor changes to project/project phase initiation dates. An administrative modification is a revision that does not require public review and comment, a redemonstration of fiscal constraint, or a conformity determination (in nonattainment and maintenance areas).

Administrative modifications are minor revisions to the STIP/TIP. This type of change does not require public review, demonstration of fiscal constraint, or FHWA/FTA approval. Changes may include:

- Increases to funding amounts of a project or phase of a project where the increase is greater than 10% of the total project cost and within the financial thresholds identified below:
  - The total project cost\* as indicated in the approved STIP/TIP is less than \$3 million; an administrative modification shall be used for an increase in cost between 10% and 50% of the total project cost or \$1 million, whichever is less.
  - The total project cost as indicated in the approved STIP/TIP is greater than \$3 million but less than \$10 million; an administrative modification shall be used for an increase in cost between 10% and 30% of the total project cost.
  - The total project cost as indicated in the approved STIP/TIP is greater than \$10 million; an administrative modification shall be used for an increase in cost between 10% and 20% of the total project cost.
    - \*Total programmed amount in the approved STIP to complete all phases of a project. It includes all sources of funds associated with the project (federal, state, local, match, etc.).

Table 1

Total project cost* of all phases within approved STIP	Administrative Modification	Amendment
Total project cost < \$3,000,000	10% < cost increase ≤ 50% <b>or</b> < \$1,000,000  whichever is less	Cost increase > 50% <b>or</b> > \$1,000,000  whichever is less
\$3,000,000 ≤ total project cost < \$10,000,000	10% < cost increase ≤ 30%	Cost increase > 30%
Total project cost ≥ \$10,000,000	10% < cost increase ≤ 20%	Cost increase > 20%

<sup>\*</sup>Total programmed amount in the approved STIP to complete all phases of a project. It includes all sources of funds associated with the project (federal, state, local, match, etc.).

- Revisions to a project scope that do not:
  - o Result in an air quality conformity reevaluation,
  - Result in a revised total project cost estimate that exceeds the financial thresholds established in this section, or
  - Result in a change in scope on any federally funded project that is significant enough to constitute a new project.

- Shifts project funding between projects, subject to the financial thresholds established in Table 1 of this MOU.
- Splitting up a single project or combining multiple projects.
- Adds a right-of-way phase to a project for incidental right-of-way work that does not exceed the financial thresholds established in this section.
- Adds a utility phase to a project for incidental utility work that does not exceed the financial thresholds established in this section.

Amendment: Per 23 CFR 450.104, Amendment means a revision to a long-range statewide or metropolitan transportation plan, TIP, or STIP that involves a major change to a project included in a metropolitan transportation plan, TIP, or STIP, including the addition or deletion of a project or a major change in project cost, project/project phase initiation dates, or a major change in design concept or design scope (e.g., changing project termini or the number of through traffic lanes or changing the number of stations in the case of fixed guideway transit projects). Changes to projects that are included only for illustrative purposes do not require an amendment. An amendment is a revision that requires public review and comment and a redemonstration of fiscal constraint. If an amendment involves non-exempt projects in nonattainment and maintenance areas, a conformity determination is required.

Amendments are major changes to the STIP that require federal approval, public review, demonstration of fiscal constraint, or an air quality conformity. An amendment is a modification to the STIP that:

- Affects air quality conformity regardless of the cost of the project or the funding source.
- Requires an Air Quality Conformity Evaluation.
- Changes a project cost to a level greater than the financial thresholds established in section 2.1 and Table 1 of this MOU.
- Adds or deletes a project phase other than a right-of-way or utility phase as established in section
   2.1 of this MOU.
- Adds federal funds to a project currently without any federal funds.
- Changes in scope of a project that alters the original project intent.
- Adds or deletes a project. Exceptions are made for emergency repair projects established below in section 2.3 of this MOU.
- Incorporating a TIP or TIP amendment into the STIP is considered a STIP amendment and will follow the procedures listed below.

**Updates that Do Not Require a STIP Change:** The DOT&PF, FHWA, and FTA recognize that some revisions to the STIP require neither an amendment nor an administrative modification. These revisions do not require a formal STIP change and may be subsequently reflected in later updates to the STIP. This list identifies several revisions that do not require a formal STIP change, but it may not be an exhaustive list.

- Increases to funding amounts of a project or phase of a project where the increase is less than 10% of the total project cost.
- Any technical correction and other minor changes such as change in title, project description, implementing agency, or project sponsor.
- Moving existing programmed amounts between phases or years.
- Any changes to projects that are not required to be in the STIP/TIP such as emergency, safety, planning projects, or non-regionally significant projects that do not include federal funding.
- Advances a project schedule in the approved STIP/TIP in lieu of another project.
- Changes the federal funding category (apportionment) programmed for a phase or a project, as this is a funds management action.
- Adds a project for emergency repairs to roadways or bridges, except those involving substantial, functional, location, or capacity changes.
- Funding adjustments to award contracts.

### **Procedures**

### **Approval of STIP Administrative Modifications**

- Administrative modifications will be incorporated into the STIP and no federal action will be required. Approval will be through a memorandum signed by the DOT&PF Statewide Program Development and Planning Director.
- Administrative modification memorandums will be posted to the website and forwarded to FHWA and FTA for their records.
- DOT&PF will update the STIP to include these modifications periodically as full amendments or STIP updates are processed.

### **Approval of STIP Amendments**

- Amendments to the STIP will be developed in accordance with provisions of 23 CFR 450.
- DOT&PF will send draft amendments to FHWA and FTA for review at time of public review.
- FHWA and FTA will provide DOT&PF with any comments during the public review period or within one week of the completion of the public review period.
- Upon approval by the Commissioner, amendment approval requests will be submitted by DOT&PF to FHWA and FTA. The amendment approval request will include a description of the changes, a fiscal constraint analysis, and a certification letter per 23 CFR 450.218.
- FHWA and FTA will strive to approve STIP amendments within two weeks of receipt of the request
  for approval. Amendments which cannot be approved will be returned to DOT&PF within two
  weeks, with a clear explanation of what actions can be taken so that the amendment can be
  approved.

- Upon approval, FHWA and FTA will issue a joint, written response notifying Alaska DOT&PF of their decision.
- Amendments that contain projects specific to only one agency (FHWA or FTA) may be approved
  on behalf of both agencies by the appropriate agency, with a copy of the approval provided to the
  other agency.
- Amendments that contain both transit and highway projects and amendments that trigger an Air
  Quality Conformity Determination require joint approval from both FHWA and FTA. In these cases,
  the procedures for STIP approval and Air Quality Conformity Determinations will be followed.
- Once approved by FHWA and FTA, the amendment will be incorporated into the STIP.

### Incorporation of MPO TIP Administrative Modification into the STIP

- MPO TIP administrative modifications will be submitted to Alaska DOT&PF Statewide Program Development and Planning.
- MPO TIP administrative modifications will be approved through a memorandum signed by the Commissioner of DOT&PF, the statutory designee for all state transportation planning matters.
- Administrative modification memorandums will be posted to the website and forwarded to FHWA and FTA for their records. This action constitutes the incorporation by reference of the TIP revision into the STIP.

### Incorporation of MPO TIPs and TIP Amendments into the STIP

- MPO TIPs and TIP amendments will be submitted to DOT&PF Statewide Program Development and Planning.
- Upon approval by the Commissioner, MPO TIPs and TIP amendments will be submitted by DOT&PF to FHWA and FTA with a request for approval to incorporate the amendment into the STIP. The request will include a description of the changes, a fiscal constraint analysis, and a certification letter per 23 CFR 450.330.
- The requirements for public review will be satisfied by the MPO TIP public review period.
- Upon approval, FHWA and FTA will issue a joint, written response notifying DOT&PF of their decision.
- TIP amendments that contain projects specific to only one agency (FHWA or FTA) may be approved on behalf of both agencies by the appropriate agency, with a copy of the approval provided to the other agency.
- TIP amendments that contain both transit and highway projects and amendments that trigger an
  Air Quality Conformity Determination require joint approval from both FHWA and FTA. In these
  cases, the procedures for Air Quality Conformity Determinations will be followed.
- TIP amendment approval letters will be posted to the website. This action constitutes the incorporation by reference of the TIP revision into the STIP.

### **Dispute Resolution**

If a question arises on the interpretation of the definition of an administrative modification or amendment, DOT&PF, FHWA, and FTA will consult with each other to resolve the question. If after consultation, the parties disagree on the definition of what constitutes an administrative modification or amendment, the final decision rests with FHWA for federal-aid highway funded projects and FTA for community and public transit funded projects.

### Other TIPs Incorporated by Reference

Planning organizations that receive federal funding for transportation projects in Alaska and that have their own federally-required TIPs must also incorporated into the STIP by reference. These TIPs are not displayed in full in the STIP, but links to these TIPs can be found on the STIP Incorporation website.

# Alaska Marine Highway System Projects

The projects in this section are grouped alphabetically by place name then numerically by need ID number. If you have questions about projects in this section, please contact the Marine Transportation Service Manager: Katherine Keith

Phone: (907) 465-3900 Email: Katherine.Keith@alaska.gov

**Need ID: 5985** 

Title: Shoreside Facilities Condition Survey

**Region:** Marine Highways **Place Name:** Statewide

**Project Description:** Conduct and document shoreside

facilities condition surveys. Prepare annual survey

updates.



Phase	Fund	FFY22	FFY23	After2023
Other / Miscellaneous	FBF	100,150	240,000	
Other / Miscellaneous	SM	24,850	60,000	
	Totals:	125,000	300,000	300,000

Program:Alaska Highway SystemSponsor:DOT&PFPrimary Work:PlanningPEB Score:2013 Election District:99 StatewideCriteria:Borough/Census Area:Various BoroughsFunctional Class:PRINCIPAL ARTERIAL - OTHERMunicipal Planning Org. (MPO):non-MPO





**Need ID:** 6413

Title: Fleet Condition Survey Update

**Region:** Marine Highways **Place Name:** Statewide

Project Description: Update AMHS fleet condition

survey.



Phase	Fund	FFY22	FFY23	After2023
Other / Miscellaneous	FBF	400,000	400,000	
Other / Miscellaneous	SM	100,000	100,000	
_	Totals:	500,000	500,000	1,000,000

Program:Alaska Highway SystemSponsor:DOT&PFPrimary Work:PlanningPEB Score:2013 Election District:99 StatewideCriteria:Borough/Census Area:Various BoroughsFunctional Class:PRINCIPAL ARTERIAL - OTHERMunicipal Planning Org. (MPO):non-MPO





**Need ID:** 13883

Title: Skagway Terminal Modifications

**Region:** Marine Highways **Place Name:** Skagway

**Project Description:** Replace existing mooring float and transfer bridge, refurbish existing side berth mooring structures and construct new mooring structures to provide

end berth for Alaska Class Ferry vessels.



Phase	Fund	FFY22	FFY23	After2023
Design	3PF	0	0	
Design	FBF	0	0	
Design	SM	0	0	
Right of Way	3PF	0	0	
Right of Way	FBF	0	0	
Right of Way	SM	0	0	
Construction	3PF	0	0	
Construction	AC	0	0	
Construction	ACC	-8,800,000	-8,800,000	
Construction	FBF	8,800,000	8,800,000	
Construction	SM	0	0	
	Totals:	0	0	

Program:	Alaska Highway System	Sponsor:	ADOT/PF
Primary Work:	Ferry Boats	PEB Score:	
2013 Election District:	33 Downtown Juneau/Douglas/H aines/Skagway	Criteria:	
Borough/Census Area:	Skagway, Municipality and Borough	Functional Class:	PRINCIPAL ARTERIAL - OTHER
Municipal Planning Org. (MPO):	non-MPO		





**Need ID:** 18358

**Title:** Ferry Refurbishment **Region:** Marine Highways **Place Name:** Statewide

**Project Description:** Annual ferry refurbishment, regulatory driven, dry-docking. Address vessel

(MPO):

refurbishment priorities as established in annual AMHS

Fleet Condition Survey Report.



Phase	Fund	FFY22	FFY23	After2023
Multi-Phase Activity	FBF	13,500,000	13,500,000	
Multi-Phase Activity	SM	3,375,000	3,375,000	
	Totals:	16,875,000	16,875,000	33,750,000

 Program:
 Alaska Highway System
 Sponsor:
 ADOT/PF

 Primary Work:
 Ferry Boats
 PEB Score:
 Criteria:

 2013 Election District:
 99 Statewide
 Criteria:
 PRINCIPAL ARTERIAL - OTHER

 Borough/Census Area:
 Various Boroughs
 Functional Class:
 PRINCIPAL ARTERIAL - OTHER

 Municipal Planning Org.
 non-MPO



Need ID: 18359

Title: Design Construct Lease Purchase Ferryboats and

**Terminals** 

**Region:** Marine Highways **Place Name:** Statewide

Project Description: Design/construct/lease/purchase

ferryboats and terminals for AMHS.



Phase	Fund	FFY22	FFY23	After2023
Multi-Phase Activity	FBF	640,000	640,000	
Multi-Phase Activity	SM	160,000	160,000	
	Totals:	800,000	800,000	1,600,000

Program:Alaska Highway SystemSponsor:ADOT/PFPrimary Work:Ferry BoatsPEB Score:2013 Election District:99 StatewideCriteria:Borough/Census Area:Various BoroughsFunctional Class:N/AMunicipal Planning Org.<br/>(MPO):non-MPO





**Need ID: 28789** 

Title: AMHS Gustavus Ferry Terminal Modifications

**Region:** Marine Highways **Place Name:** Gustavus

**Project Description:** Reconfigure existing ferry terminal and multi-use dock facility to accommodate a bridge lift system, improve vehicle access and provide separated ferry terminal and harbor access.



Phase	Fund	FFY22	FFY23	After2023
Construction	FBF	0	0	
Construction	SM	0	0	
Utilities	FBF	0	0	
Utilities	SM	0	0	
	Totals:	0	0	0

Program:Alaska Highway SystemSponsor:

Primary Work: Ferry Boats PEB Score:

2013 Election District: 33 Downtown Juneau/Douglas/H Criteria:

aines/Skagway

Borough/Census Area: Unorganized Borough Functional Class: MAJOR COLLECTOR

Municipal Planning Org. not identified

(MPO):





**Need ID: 29709** 

Title: Auke Bay Ferry Terminal East Berth Mooring

Improvements

**Region:** Marine Highways **Place Name:** Juneau

**Project Description:** Replace deteriorated mooring dolphin structures and install cathodic protection anodes. Design started under NEED ID 18359. FBF is being used

as matching funds.



Phase	Fund	FFY22	FFY23	After2023
Design	FBF	0	500,000	
Design	SM	0	0	
Construction	FBF	0	0	
Construction	SM	0	0	
	Totals:	0	500,000	8,000,000

Program: National Highway System Sponsor:
Primary Work: Ferry Boats PEB Score:
2013 Election District: 34 Mendenhall Valley Criteria:
Borough/Census Area: Juneau, City and Borough of Functional Class: PRINCIPAL ARTERIAL - OTHER

Municipal Planning Org. not identified

(MPO):






Need ID: 30189

Title: AMHS Tustumena Replacement Vessel

**Region:** Marine Highways **Place Name:** Statewide

Project Description: Construct a replacement vessel for

the Tustumena marine vessel.



Phase	Fund	FFY22	FFY23	After2023
Design	EMRK	0	0	
Design	OSF	0	0	
Construction	ILLU	0	238,144,450	
	Totals:	0	238,144,450	0

Program:National Highway SystemSponsor:Primary Work:Ferry BoatsPEB Score:2013 Election District:99 StatewideCriteria:Borough/Census Area:Various BoroughsFunctional Class:PRINCIPAL ARTERIAL - OTHERMunicipal Planning Org. (MPO):non-MPO





Need ID: 30529

Title: AMHS Ferry Terminal Storage Tank Removal

**Region:** Marine Highways **Place Name:** Statewide

Project Description: Remove and replace underground

storage tanks at AMHS ferry terminals.



Phase	Fund	FFY22	FFY23	After2023
Construction	ACC	0	0	
Construction	FBF	0	0	
	Totals:	0	0	0

Program:Alaska Highway SystemSponsor:Primary Work:Ferry BoatsPEB Score:2013 Election District:99 StatewideCriteria:Borough/Census Area:Various BoroughsFunctional Class:PRINCIPAL ARTERIAL - OTHERMunicipal Planning Org.<br/>(MPO):non-MPO





Need ID: 31098

Title: Ketchikan Ferry Terminal Improvements Stage II

**Region:** Marine Highways **Place Name:** Ketchikan

**Project Description:** This project will remedy structural and operational deficiencies at the Ketchikan AMHS Ferry Terminal. This project will replace and refurbish existing vessel mooring and berthing structures, provide a new mooring dolphin structure and construct upland access and terminal building improvements. Stage 1 of 2 stage project (NID 27450)



Phase	Fund	FFY22	FFY23	After2023
Construction	AC	0	0	
Construction	ACC	-1,200,000	-1,200,000	
Construction	FBF	1,200,000	1,200,000	
Construction	SM	0	0	
	Totals:	0	0	0

Primary Work: Reconstruction PEB Score: 2013 Election District: 36 Ketchikan/Wrangell/Metlakatl a/Hydaburg

Borough/Census Area: Ketchikan Gateway Borough Functional Class: PRINCIPAL ARTERIAL - OTHER

Municipal Planning Org. (MPO):



Need ID: 31922

Title: Auke Bay Ferry Terminal Building Refurbishment

**Region:** Marine Highways **Place Name:** Juneau

Project Description: Refurbish the existing Auke Bay

Ferry Terminal building structure.



Phase	Fund	FFY22	FFY23	After2023
Design	FBF	0	0	
Design	SM	0	0	
Construction	FBF	1,600,000	0	
Construction	SM	400,000	0	
_	Totals:	2,000,000	0	0

Program: Required programs and Preventive Maintenance

Primary Work: Reconstruction

2013 Election District: 34 Mendenhall Valley

Borough/Census Area: Juneau, City and Borough of

Municipal Planning Org. (MPO):

Required programs and Plans and Plans and Preventive Maintenance

PEB Score: Criteria:

Functional Class: PRINCIPAL ARTERIAL - OTHER



Need ID: 33883

Title: Angoon Ferry Terminal Modifications

**Region:** Marine Highways **Place Name:** Angoon

Project Description: Install 2 new dolphins to

accommodate the ACF vessel, and upgrade the apron lift

with hydraulic accutators.



Phase	Fund	FFY22	FFY23	After2023
Design	FBF	0	480,000	
Design	SM	0	120,000	
	Totals:	0	600,000	3,500,000

Program: Ports and Harbors Sponsor:
Primary Work: Other PEB Score:

2013 Election District: 35 Sitka/Petersburg Criteria:
Borough/Census Area: Hoonah-Angoon Census Area Functional Class: N/A

Municipal Planning Org. (MPO):



Need ID: 33886

Title: Cordova Ferry Terminal Modifications

**Region:** Marine Highways **Place Name:** Cordova

**Project Description:** Modifications to existing Cordova Ferry terminal to better accomodate Alaska Class Ferry

berthing and home port needs.



Phase	Fund	FFY22	FFY23	After2023
Design	FBF	0	360,000	
Design	SM	0	90,000	
	Totals:	0	450,000	6,330,000

Program: Ports and Harbors Sponsor:
Primary Work: System Preservation PEB Score:
2013 Election District: 32 Kodiak/Cordova/Seldovia Criteria:
Borough/Census Area: Valdez-Cordova Functional Class: N/A

Municipal Planning Org. (MPO):





Need ID: 33887

**Title:** Tatitlek Ferry Terminal Improvements

Region: Marine Highways Place Name: Tatitlek

**Project Description:** Modifications to existing Tatitlek ferry terminal to accommodate Alaska Class Ferry.



Phase	Fund	FFY22	FFY23	After2023
Design	FBF	0	720,000	
Design	SM	0	180,000	
	Totals:	0	900,000	10,900,000

**Program:** Ports and Harbors Sponsor: Primary Work: System Preservation **PEB Score:** 2013 Election District: 32 Kodiak/Cordova/Seldovia Criteria: Borough/Census Area: Valdez-Cordova Functional Class: N/A Municipal Planning Org. non-MPO





Need ID: 33888

Title: Chenega Ferry Terminal Improvement

Region: Marine Highways Place Name: Chenega Bay

Project Description: Modifications to existing Chenega

ferry terminal to accomodate Alaska Class Ferry.



Phase	Fund	FFY22	FFY23	After2023
Design	FBF	720,000	0	
Design	SM	180,000	0	
	Totals:	900,000	0	11,700,000

Primary Work: Transportation Enhancements PEB Score:

2013 Election District: 32 Kodiak/Cordova/Seldovia Criteria:

Borough/Census Area: Unorganized Borough Functional Class: N/A

Municipal Planning Org. non-MPO





Need ID: 33967

**Title:** AMHS System Wide Mooring System Improvements

**Region:** Marine Highways **Place Name:** Various

**Project Description:** Construct area wide mooring improvement at various ferry terminals. Phased projecs.

\$1.8 million per year over five years.



Phase	Fund	FFY22	FFY23	After2023
	Totals:	0	0	9,000,000

Program:	Alaska Highway System	Sponsor:	
Primary Work:	Ferry Boats	PEB Score:	
2013 Election District:	99 Statewide	Criteria:	
Borough/Census Area:	Various Boroughs	Functional Class:	PRINCIPAL ARTERIAL - OTHER
Municipal Planning Org. (MPO):	not identified	-	



**Need ID: 33972** 

**Title:** South Tongass Ferry Terminal (Saxman area)

**Region:** Marine Highways **Place Name:** Ketchikan

Project Description: Investigate/Design New Ferry

Terminal for MV Lituya



Phase	Fund	FFY22	FFY23	After2023
Design	FBF	0	400,000	
Design	SM	0	100,000	
	Totals:	0	500,000	12,300,000

Program: Ports and Harbors Sponsor:
Primary Work: New Construction PEB Score:

2013 Election District: 36 Ketchikan/Wrangell/Metlakatl a/Hydaburg

Borough/Census Area: Ketchikan Gateway Borough Functional Class:

Municipal Planning Org. (MPO):



**Need ID: 33974** 

Title: Cascade Point Lease Payments

**Region:** Marine Highways **Place Name:** Juneau

Project Description: Lease payments for the operation of

a new ferry terminal at Cascade Point.



Phase	Fund	FFY22	FFY23	After2023
	Totals:	0	0	30,000,000

Program: Alaska Highway System Sponsor:
Primary Work: Ferry Boats PEB Score:
2013 Election District: 34 Mendenhall Valley Criteria:
Borough/Census Area: Juneau, City and Borough of Municipal Planning Org. (MPO):





Need ID: 33976

Title: Mainliner Replacement Vessel

Region: Marine Highways Place Name: Various

**Project Description:** The purpose of this project is to provide the State of Alaska with a new class of vessel to replace the aging M/V Matanuska as a "Mainliner" ferry operating in Southeast Alaska with connections to Washington State and British Columbia. The new vessel will continue, and enhance, the currently provided transportation for passengers, vehicles, and freight essential to the region's residents, businesses, and visitors. The project will provide for the design, construction, and acquisition of the first of these vessels.



Phase	Fund	FFY22	FFY23	After2023
Multi-Phase Activity	ILLU	0	37,500,000	
	Totals:	0	37,500,000	300,000,000

Program: Alaska Highway System Sponsor: Primary Work: Ferry Boats **PEB Score:** 2013 Election District: 99 Statewide Criteria: Borough/Census Area: Various Boroughs **Functional Class:** 

Municipal Planning Org. non-MPO

(MPO):





Need ID: 33978

Title: AMHS Alaska Class Ferry Tazlina Crew Quarters

**Region:** Marine Highways **Place Name:** Various

**Project Description:** Annual ferry refurbishment, regulatory driven, dry-docking. Address vessel refurbishment priorities as established in annual AMHS Fleet Condition Survey Report. Modifications to M/V Tazlina to incorporate sleeping quarters for up to 24 persons, add 8 single person staterooms on the bridge deck and 8 two person statrooms on the upper deck. Ferry Boat Funds (FBF) are used for State Match.



Phase	Fund	FFY22	FFY23	After2023
Design	FBF	0	480,000	
Design	SM	0	120,000	
	Totals:	0	600,000	25,000,000

Program:Alaska Highway SystemSponsor:Primary Work:Ferry BoatsPEB Score:2013 Election District:99 StatewideCriteria:Borough/Census Area:Various BoroughsFunctional Class:N/AMunicipal Planning Org. (MPO):non-MPO



Need ID: 33980

Title: AMHS System Wide Bridge Improvements

**Region:** Marine Highways **Place Name:** Various

Project Description: Construct area wide bridge

improvements at various ferry terminals. Phased projects.

\$1.7 million per year over five years.



Phase	Fund	FFY22	FFY23	After2023
	Totals:	0	0	8,500,000

Program:	Alaska Highway System	Sponsor:	
Primary Work:	Ferry Boats	PEB Score:	
2013 Election District:	99 Statewide	Criteria:	
Borough/Census Area:	Various Boroughs	Functional Class:	
Municipal Planning Org. (MPO):	non-MPO		





# Central Region Projects

The projects in this section are grouped alphabetically by place name then numerically by need ID number. If you have questions about projects in this section, please contact the Central

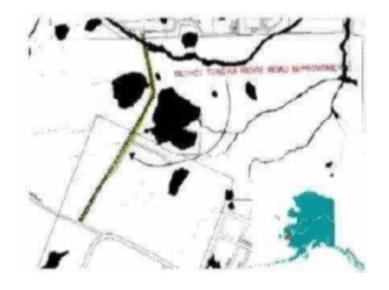
Region Planning Manager: David Post Phone: (907) 269-0520 Email: david.post@alaska.gov

Need ID: 2231

Title: Bethel Tundra Ridge Road

Region: Central Place Name: Bethel

Project Description: Rehabilitate Tundra Ridge Road.



Phase	Fund	FFY22	FFY23	After2023
Design	SM	40,184	0	
Design	STP	404,817	0	
Right of Way	SM	54,631	0	
Right of Way	STP	550,369	0	
Construction	AC	5,822,080	0	
Construction	ACC	0	-5,822,080	
Construction	SM	577,920	0	
Construction	STP	0	5,822,080	
Utilities	SM	22,575	0	
Utilities	STP	227,425	0	
	Totals:	7,700,001	0	

**Program:** Community Transportation

Program

Primary Work: System Preservation

2013 Election District: 38 Lower Kuskokwim

Borough/Census Area: Bethel

Municipal Planning Org. non-MPO

(MPO):

Sponsor: City of Bethel

PEB Score: 199

Criteria: Remote and Trails

Functional Class: MINOR COLLECTOR





Need ID: 2320

Title: Glenn Highway Mile Point 45-49 (Milepost 53-56)

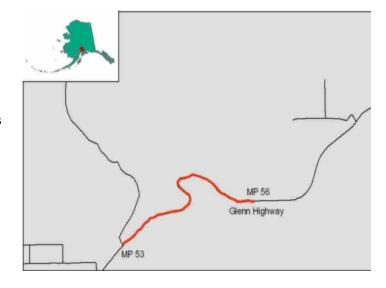
Reconstruction Moose Creek Canyon

Region: Central

Place Name: Central Region

**Project Description:** Reconstruct approximately 3 miles of Glenn Highway, including replacement of the Moose Creek Bridge. Project straightens horizontal curve.

Includes Bridge No. 0541 Moose Creek.



Phase	Fund	FFY22	FFY23	After2023
Design	NHPP	0	773,245	
Design	SM	0	76,755	
Right of Way	NHPP	0	0	
Right of Way	SM	0	0	
	Totals:	0	850,000	34,400,000

Program:National Highway SystemSponsor:DOT&PFPrimary Work:ReconstructionPEB Score:2013 Election District:9 Richardson Highway/East MatSuCriteria:Borough/Census Area:Matanuska - Susitna BoroughFunctional Class:INTERSTATEMunicipal Planning Org. (MPO):non-MPO





Need ID: 2481

Title: Seward Meridian Road Improvements

Region: Central

Place Name: Central Region

Project Description: This is the final phase of the Seward Meridian Parkway project, and consists of upgrading Seward Meridian Road to four lanes with a center turn lane, and a pathway from Palmer-Wasilla Highway to Bogard Road and extend Seward Meridian Road to connect with Seldon Road including upgrading the existing 6/10ths of a mile of of the existing road serving Teeland Middle School, Mat-Su Career and Tech High School, and Fonteras K-8 school. Project also includes installation of signal at the intersection with Seldon Road.



Phase	Fund	FFY22	FFY23	After2023
Design	NHPP	0	0	
Design	SM	0	0	
Right of Way	ACC	0	0	
Right of Way	STP	0	0	
Construction	AC	38,207,400	0	
Construction	SM	3,792,600	0	
Utilities	SM	740,460	0	
Utilities	STP	7,459,540	0	
	Totals:	50,200,000	0	38,207,400

**Program:** Community Transportation

Program

Primary Work: Reconstruction

2013 Election District: 29 North Kenai

Borough/Census Area: Matanuska - Susitna Borough

Municipal Planning Org. non-MPO

(MPO):

**Sponsor:** Matanuska - Susitna

Borough

**PEB Score:** 111.2

Criteria: Urban and Rural

Functional Class: MINOR ARTERIAL



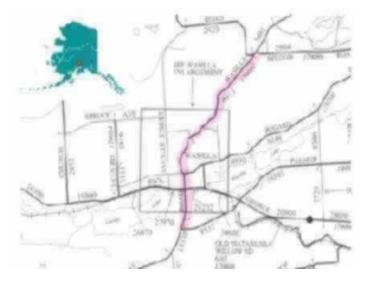


Need ID: 2503

Title: Wasilla Fishhook Road / Main Street

Region: Central Place Name: Wasilla

**Project Description:** Develop a one-way couplet in downtown Wasilla bounded by Bogard Road, Knik-Goose Bay Road/Main Street, Yenlo/Talkeetna Street and the Palmer-Wasilla Highway. This project is needed to mitigate traffic congestion in downtown Wasilla, and is the initial effort to begin addressing the capacity and safety needs of the Knik-Goose Bay corridor. Knik-Goose Bay Road is a designated Safety Corridor.



Phase	Fund	FFY22	FFY23	After2023
	Totals:	0	0	36,000,000

**Program:** National Highway System

Primary Work: Reconstruction

2013 Election District: 7 Greater Wasilla

Borough/Census Area: Matanuska - Susitna Borough

Municipal Planning Org. non-MPO

(MPO):

Sponsor: City of Wasilla

PEB Score: 199

Criteria: Urban and Rural

Functional Class: MAJOR COLLECTOR



**Need ID: 2617** 

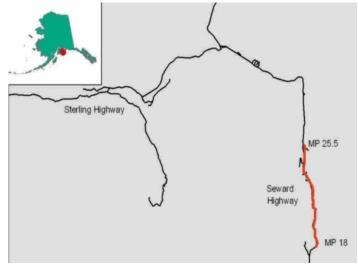
Title: Seward Highway Mile Point 17-23 (Milepost 17-22.5)

Rehabilitation Snow River to Lawing

Region: Central

Place Name: Central Region

**Project Description:** Project will replace the bridge at Victor Creek (bridge no. 0607), rehabilitate both bridges over Snow River (bridge nos. 0605 & 0603), rehabilitate the roadway and may include widening shoulders and the construction of passing lanes where feasible. Project is coordinated with, and will include the construction of, nonmotorized pathway facilities on and adjacent to the Snow River Bridge being done as an environmential mitigation project (Need ID 32778) to offset the impacts of the Sterling Highway MP 45-60 Construction Projects (Need ID's 2673, 32300, 32319, 32682, 32683).



Phase	Fund	FFY22	FFY23	After2023
Design	NHPP	0	0	
Design	SM	0	0	
Construction	AC	0	0	
Construction	ACC	-20,675,000	-20,675,000	
Construction	NHPP	20,675,000	20,675,000	
Construction	SFF	0	0	
Construction	SM	0	0	
Utilities	NHPP	0	0	
Utilities	SM	0	0	
	Totals:	0	0	20,675,000

Program:	National Highway System	Sponsor:	DOT&PF
Primary Work:	Bridge Rehabilitation	PEB Score:	
2013 Election District:	29 North Kenai	Criteria:	
Borough/Census Area:	Kenai Peninsula Borough	Functional Class:	PRINCIPAL ARTERIAL - OTHER
Municipal Planning Org. (MPO):	non-MPO		





**Need ID: 2620** 

Title: Seward Highway Mile Point 24-36 (Milepost 25-36)

Rehabilitation Moose Pass to Sterling Wye

Region: Central

Place Name: Central Region

**Project Description:** Rehabilitate roadway as needed. Project may include sight distance improvements and

other safety improvements.



Phase	Fund	FFY22	FFY23	After2023
Right of Way	NHPP	727,760	0	
Right of Way	SM	72,240	0	
	Totals:	800,000	0	42,200,000

Program:	National Highway System	Sponsor:	DOT&PF
Primary Work:	System Preservation	PEB Score:	
2013 Election District:	29 North Kenai	Criteria:	
Borough/Census Area:	Kenai Peninsula Borough	Functional Class:	PRINCIPAL ARTERIAL - OTHER
Municipal Planning Org. (MPO):	non-MPO	_	





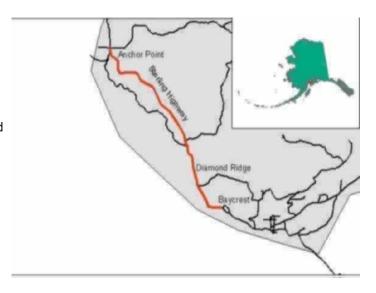
**Need ID: 2670** 

**Title:** Sterling Highway Mile Point 116-129 (Milepost 157-169) Rehabilitation Anchor Point to Baycrest Hill

Region: Central

Place Name: Central Region

**Project Description:** Provide passing lanes, widening and realignment as needed to address safety and passing opportunities, and resurface pavement between Anchor Point and the top of Homer Hill. Also includes the replacement of bridge #666 and bridge #4020. Project will be coordinated with, and partially funded by, the Highway Safety Improvement Program.



Phase	Fund	FFY22	FFY23	After2023
Design	NHPP	454,850	0	
Design	SM	45,150	0	
Construction	AC	0	66,062,414	
Construction	SM	0	6,557,586	
Utilities	NHPP	0	4,548,500	
Utilities	SM	0	451,500	
	Totals:	500,000	77,620,000	66,062,414

Program: National Highway System

Primary Work: Reconstruction

2013 Election District: 31 Homer/South Kenai

Borough/Census Area: Kenai Peninsula Borough

Municipal Planning Org. non-MPO

(MPO):

Sponsor: DOT&PF

**PEB Score:** 

Criteria: Urban and Rural

Functional Class: PRINCIPAL ARTERIAL -

OTHER





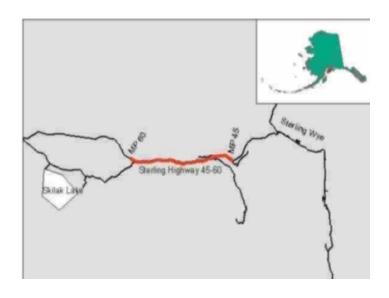
**Need ID: 2673** 

**Title:** Sterling Hwy Mile Point 8-25 (Milepost 45-60) Sunrise Inn to Skilak Lake Road Construction

Region: Central

Place Name: Cooper Landing

**Project Description:** Construct and improve approximately 15 miles of two-lane highway, wildlife and pedestrian crossings, trailheads, a highway bridge over Juneau creek, and passing and climbing lanes where necessary. This is the overall design, utility, and right-of-way acquisition for the entire termini. Construction is expected to happen in multiple stages under separate need ID's including 32300, 32683, 33242, and 32319.



Phase	Fund	FFY22	FFY23	After2023
Design	ACC	0	0	
Design	NHPP	10,916,400	0	
Design	SM	1,083,600	0	
Right of Way	NHPP	2,729,100	0	
Right of Way	SM	180,600	0	
Utilities	NHPP	181,940	0	
Utilities	SM	18,060	0	
	Totals:	15,109,700	0	500,000

Program: National Highway System

Primary Work: New Construction

PEB Score:

2013 Election District: 29 North Kenai

Borough/Census Area: Kenai Peninsula Borough

Municipal Planning Org. (MPO):

National Highway System

PEB Score:

Urban and Rural

Functional Class: INTERSTATE





**Need ID:** 6087

Title: Highway Safety Improvement Program/Safety

Management Region: Central

Place Name: Central Region

Project Description: HSIP Management, studies and

responses on safety-related issues.



Phase	Fund	FFY22	FFY23	After2023
Other / Miscellaneous	SA	607,500	607,500	
Other / Miscellaneous	SM	67,500	67,500	
	Totals:	675,000	675,000	1,350,000

**Program:** Required programs and

Preventive Maintenance

Primary Work: Safety

2013 Election District: 92 Central Region

Borough/Census Area: Various Boroughs

Municipal Planning Org. non-MPO

(MPO):

Sponsor: DOT&PF

**PEB Score:** 

Criteria:

Functional Class: N/A



STIP

**Need ID:** 6460

Title: AMATS CTP Program Allocation

Region: Central

Place Name: Anchorage

**Project Description:** AMATS CTP Program Allocation.

See AMATS TIP for projects.



Phase	Fund	FFY22	FFY23	After2023
Multi-Phase Activity	3PF	640,101	649,483	
Multi-Phase Activity	SM	1,920,302	1,948,448	
Multi-Phase Activity	STP	28,354,405	28,770,000	
	Totals:	30,914,808	31,367,931	64,122,164

**Program:** Community Transportation

Program

**Primary Work:** System Preservation

2013 Election District: 50 Anchorage Areawide

Borough/Census Area: Anchorage, Municipality of

Municipal Planning Org. AMATS

(MPO):

Sponsor: DOT&PF

PEB Score: 999

Criteria:

Functional Class: N/A





Need ID: 9299

Title: AMATS CMAQ Allocation for Qualifying Air Quality

**Projects** 

Region: Central

Place Name: Anchorage

**Project Description:** This is an additional allocation for projects utilizing federal mandatory Congestion Mitigation and Air Quality Improvement (CMAQ) funding on qualifying

projects.



Phase	Fund	FFY22	FFY23	After2023
Multi-Phase Activity	CMAQ-M	2,143,768	2,143,768	
Multi-Phase Activity	SM	213,835	213,835	
	Totals:	2,357,603	2,357,603	2,501,907

Program: Required programs and

Preventive Maintenance

Primary Work: Congestion

**2013 Election District:** 50 Anchorage Areawide

Borough/Census Area: Anchorage, Municipality of

Municipal Planning Org. AMATS

(MPO):

**Sponsor:** DOT&PF

PEB Score: 999

Criteria:

Functional Class: N/A





**Need ID:** 11439

Title: Whittier Tunnel: Maintenance and Operations

Region: Central Place Name: Whittier

**Project Description:** Maintenance and operations for federal-aid eligible portion of Whittier tunnel and

approaches.



Phase	Fund	FFY22	FFY23	After2023
Construction	NHPP	4,093,650	4,457,530	
Construction	SM	406,350	442,470	
	Totals:	4,500,000	4,900,000	9,800,000

Program: National Highway System Sponsor: DOT&PF

Primary Work: Other PEB Score:

**2013 Election District**: 28 South Anchorage Criteria:

Borough/Census Area: Valdez-Cordova Functional Class: MINOR ARTERIAL

Municipal Planning Org. non-MPO

(MPO):





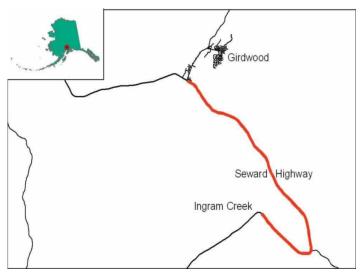
Need ID: 11925

**Title:** Seward Hwy Mile Point 74-90 (Milepost 75-90) Ingram Creek to Girdwood Rd and Bridge Rehabilitation

Region: Central

Place Name: Central Region

Project Description: The project includes rehabilitation of the highway including passing lanes, and parking accommodations from just north of Twenty Mile River to the Alyeska Highway and construction of three replacement bridges within this segment at Glacier Creek (bridge #639), Virgin Creek(bridge #638), and Petersen Creek (bridge #636). Project also includes rehabilitation of three miles of highway near the southern termini of the Project including construction of passing lanes and the rehabilitation of the Ingram Creek Bridge near the southern termini of the project. Final construction of middle segment will occur as project Need ID 30569.



Phase	Fund	FFY22	FFY23	After2023
Construction	ACC	0	0	
Construction	NHPP	0	0	
	Totals:	0	0	0

Program:	National Highway System	Sponsor:	ADOT&PF
Primary Work:	Reconstruction	PEB Score:	
2013 Election District:	28 South Anchorage	Criteria:	Urban and Rural
Borough/Census Area:	Anchorage, Municipality of	Functional Class:	INTERSTATE
Municipal Planning Org. (MPO):	non-MPO		



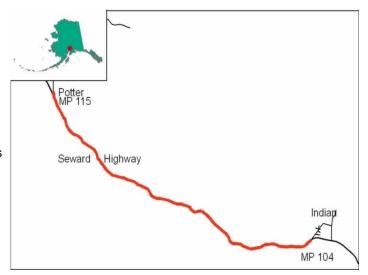
**Need ID: 12641** 

Title: Seward Highway Mile Post 98.5 to 118 Bird Flats to

Rabbit Creek
Region: Central

Place Name: Anchorage

**Project Description:** Reconstruct the Seward Highway from Bird Flats to Rabbit Creek to better accommodate traffic flow and address safety concerns. This project funds the ROW and designfor construction projects Need ID's: 34107, 34108, and 34109. This project also includes construction funding for the fourth and final construction segment of this project.



Phase	Fund	FFY22	FFY23	After2023
Design	AC	0	15,010,050	
Design	NHPP	3,184,000	0	
Design	SM	316,050	1,507,468	
_	Totals:	3,500,050	16,517,518	677,510,050

Program: National Highway System

Primary Work: Reconstruction

2013 Election District: 28 South Anchorage

Borough/Census Area: Anchorage, Municipality of

Municipal Planning Org. (MPO):

Mational Highway System

PEB Score: Urban and Rural

Functional Class: INTERSTATE





Need ID: 18924

Title: Pavement and Bridge Preservation

Region: Central

Place Name: Central Region

Project Description: Crack sealing, surface treatment drainage, signage, guardrail, illumination, and other refurbishments to prolong the life of road pavement and bridges and their safety related structures. Project includes NHS Lane Delineators, Destination & Distance Signing, Pavement Markings and Signalization, Abandoned Vehicle Program, Road Surfacing and Transfer, Road Surface Treatments, and improve curb ramps to meet ADA standards (in coordination with Need ID 30397). The scope does not include landscaping or other elements inconsistent with a pavement preservation focus.



**PEB Score:** 

Criteria:

Phase	Fund	FFY22	FFY23	After2023
Multi-Phase Activity	NHPP	32,748,200	32,748,200	
Multi-Phase Activity	SM	5,056,800	5,056,800	
Multi-Phase Activity	STP	18,195,000	18,195,000	
	Totals:	56,000,000	56,000,000	120,000,000

Program: Required programs and Sponsor: AKDOTPF

Preventive Maintenance

Primary Work: System Preservation

2013 Election District: 92 Central Region

Borough/Census Area: Various Boroughs Functional Class: N/A

Municipal Planning Org. non-MPO

(MPO):



Need ID: 23197

Title: Homer Lake Street Rehabilitation

Region: Central Place Name: Homer

**Project Description:** Rehabilitate pavement of approximately 0.47 miles, construct a sidewalk on both sides of the road, improve the intersection at Pioneer to enhance safety, and provide drainage improvements. Lake Street is located in downtown Homer, between the Sterling Highway and Pioneer Avenue.



Phase	Fund	FFY22	FFY23	After2023
Construction	SM	0	0	
Construction	STP	0	0	
Utilities	SM	0	0	
Utilities	STP	0	0	
	Totals:	0	0	0

**Program:** Community Transportation

Program

Primary Work: Reconstruction

2013 Election District: 31 Homer/South Kenai

Borough/Census Area: Kenai Peninsula Borough

Municipal Planning Org. not identified

(MPO):

Sponsor: City of Homer

PEB Score: 155

Criteria: Urban and Rural

Functional Class: MAJOR COLLECTOR





Need ID: 23207

Title: Kenai Beaver Loop Road Improvement and

Pedestrian Pathway Region: Central Place Name: Kenai

**Project Description:** Resurface existing Beaver Loop Roadway, add paved shoulders and separated pedestrian pathway. Length is approx 3.75 miles. The City of Kenai will assume ownership and maintenance of this state

owned facility upon project completion.



Phase	Fund	FFY22	FFY23	After2023
Construction	ACC	0	0	
Construction	STP	0	0	
Utilities	ACC	0	0	
Utilities	STP	0	0	
	Totals:	0	0	0

**Program:** Community Transportation

Program

Primary Work: Reconstruction

2013 Election District: 30 Kenai/Soldotna

Borough/Census Area: Kenai Peninsula Borough

Municipal Planning Org. not identified

(MPO):

Sponsor: City of Kenai

**PEB Score:** 

Criteria:

Functional Class: MAJOR COLLECTOR





Need ID: 23616

**Title:** Knik Goose Bay Road Vine Road to Settlers Bay

Drive

Region: Central Place Name: Wasilla

**Project Description:** Project will construct capacity improvements, a separated pathway and safety improvements from Vine Road south to Settlers Bay Drive and transition back to the existing road cross section just north of West Carmel Road.



Phase	Fund	FFY22	FFY23	After2023
Right of Way	SM	0	27,090	
Right of Way	STP	0	272,910	
	Totals:	0	300,000	31,500,000

Program: Alaska Highway System Sponsor: DOT&PF

Primary Work: Reconstruction PEB Score:

2013 Election District: 8 Big Lake/Point Mackenzie Criteria:

Borough/Census Area: Matanuska - Susitna Borough Functional Class:

Municipal Planning Org. (MPO):



Need ID: 24596

Title: Knik Goose Bay Road Reconstruction Centaur

Avenue to Vine Road Stage 2

Region: Central Place Name: Wasilla

Project Description: Project consists of widening the Knik-Goose Bay Road to a divided 4 lane facility from Centaur Avenue (near the Parks Highway) to Vine Road, a distance of 6.44 miles. Scope includes separated bike/ped facilities, appropriate safety engineering strategies such as rumble strips and reducing/combining access points that are determined to be most effective at reducing crashes along the road. Project will be constructed in two stages. The first stage of construction will be funded under NID 32298 and this NID will fund the second and final construction segment.



Phase	Fund	FFY22	FFY23	After2023
Right of Way	ACC	0	0	
Right of Way	NHPP	7,732,450	0	
Right of Way	SM	767,550	0	
	Totals:	8,500,000	0	40,000,000

Program:National Highway SystemSponsor:DOT&PFPrimary Work:New ConstructionPEB Score:2013 Election District:7 Greater WasillaCriteria:Borough/Census Area:Matanuska - Susitna BoroughFunctional Class:PRINCIPAL ARTERIAL - OTHERMunicipal Planning Org. (MPO):non-MPO





Need ID: 26124

Title: Gold Creek Bridge and Tatalina Bridge Replacement

Region: Central Place Name: Takotna

**Project Description:** Replace existing 1972 bridge over Gold Creek (bridge #0473) and raise the elevation of the approaches and replacement bridge to allow flood water and ice flow. Project also includes replacement of Tatalina Bridge (bridge #0462).



Phase	Fund	FFY22	FFY23	After2023
Construction	SM	0	529,784	
Construction	STP	0	5,337,142	
	Totals:	0	5,866,926	4,548,500

**Program:** Community Transportation

Program

Primary Work: Bridge Replacement

2013 Election District: 37 Bristol Bay/Aleutians/Upper

Kuskokwim

Borough/Census Area: Wade-Hampton

Municipal Planning Org. non-MPO

(MPO):

Sponsor:

PEB Score: 360

Criteria: Remote and Trails

Functional Class: MINOR COLLECTOR



Need ID: 26791

Title: Seward Highway and Alyeska Highway Intersection

Improvements **Region:** Central

Place Name: Girdwood

Project Description: Reconfigure the intersection for

improved safety and operations.



Phase	Fund	FFY22	FFY23	After2023
Design	NHPP	909,700	0	
Design	SM	90,300	0	
Right of Way	NHPP	0	2,001,340	
Right of Way	SM	0	198,660	
-	Totals:	1,000,000	2,200,000	31,000,000

Program:	National Highway System	Sponsor:	
Primary Work:	Safety Corridor	PEB Score:	
2013 Election District:	28 South Anchorage	Criteria:	
Borough/Census Area:	Anchorage, Municipality of	Functional Class:	
Municipal Planning Org. (MPO):	not identified		





Need ID: 28089

Title: Glenn Highway Mile Point 59 - 85 (Milepost 66.5 to

92) Rehabilitation **Region:** Central

Place Name: Central Region

**Project Description:** This project is the design effort for rehabilitation of the Glenn Highway from King River to Cascade. Actual construction work is being staged under separate projects identified elsewhere in the STIP as Need ID's 29930, 29931, 30396, and 31493, except for the final stage of Construction from Milepost 66.5 to 70 which is shown here after 2023.



Phase	Fund	FFY22	FFY23	After2023
Design	NHPP	1,819,400	0	
Design	SM	180,600	0	
	Totals:	2,000,000	0	69,890,000

Program:	National Highway System	Sponsor:	
Primary Work:	System Preservation	PEB Score:	
2013 Election District:	9 Richardson Highway/East MatSu	Criteria:	
Borough/Census Area:	Matanuska - Susitna Borough	Functional Class:	Interstate
Municipal Planning Org. (MPO):	non-MPO		



**Need ID: 28332** 

Title: Back-up generation for normal operations of the

Anton Anderson Memorial (Whittier) Tunnel

Region: Central Place Name: Whittier

**Project Description:** This project will upgrade the current emergency power capabilities and establish full backup power for sustained normal tunnel operations during emergencies and prolonged power outages.



Phase	Fund	FFY22	FFY23	After2023
Design	NHPP	0	272,910	
Design	SM	0	27,090	
	Totals:	0	300,000	6,400,000

**Program:** Required programs and **Sponsor:** 

Preventive Maintenance

Primary Work: System Preservation PEB Score:

**2013 Election District**: 28 South Anchorage **Criteria**:

Borough/Census Area: Kenai Peninsula Borough Functional Class:

Municipal Planning Org. not identified

(MPO):



**Need ID: 29730** 

Title: Seward Highway Dowling Road Interchange

Rehabilitation Region: Central

Place Name: Anchorage

**Project Description:** Project will improve the Dowling Road roundabouts, the associated highway ramps, and make other improvements as needed to enhance safety and increase traffic flow.



Phase	Fund	FFY22	FFY23	After2023
Construction	NHPP	0	0	
Construction	SM	0	0	
Utilities	NHPP	0	0	
Utilities	SM	0	0	
	Totals:	0	0	0

Program:National Highway SystemSponsor:Primary Work:ReconstructionPEB Score:2013 Election District:17 UniversityCriteria:Borough/Census Area:Anchorage, Municipality of<br/>(MPO):Functional Class:INTERSTATE





Need ID: 29731

Title: Seward Highway O'Malley Road to Dimond

**Boulevard Reconstruction** 

Region: Central

Place Name: Anchorage

**Project Description:** This project funds the design and ROW purchase for the final segments of this project reconstructing the Seward Highway from Dimond Boulevard to O'Malley Road and includes an underpass to connect 92nd Avenue (west of the Seward Highway) with Academy Drive (east of the Seward Highway), and construction is funded under Need ID 30691.



Phase	Fund	FFY22	FFY23	After2023
Design	NHPP	0	0	
Design	SM	0	0	
Right of Way	ACC	0	0	
Right of Way	NHPP	0	0	
,	Totals:	0	0	0

Program:	National Highway System	Sponsor:	
Primary Work:	Reconstruction	PEB Score:	
2013 Election District:	26 Huffman	Criteria:	
Borough/Census Area:	Anchorage, Municipality of	Functional Class:	INTERSTATE
Municipal Planning Org. (MPO):	non-MPO		





**Need ID: 29736** 

**Title:** Parks Highway Mile Point 13-18 (MP 48.8 to MP 52.3) Pittman Road to Big Lake Road Reconstruction

Region: Central

Place Name: Central Region

**Project Description:** Widen Parks Highway to four lanes with attendant traffic and safety improvements between Pittman Road and Big Lake Cutoff. Project is coordinated





Phase	Fund	FFY22	FFY23	After2023
Construction	AC	0	0	
Construction	ACC	0	0	
Construction	EMRK	0	0	
Construction	NHPP	0	0	
Construction	SM	0	0	
Utilities	NHPP	0	0	
Utilities	SM	0	0	
	Totals:	0	0	0

Program: National Highway System

Primary Work: New Construction

PEB Score:

2013 Election District: 8 Big Lake/Point Mackenzie

Borough/Census Area: Matanuska - Susitna Borough

Municipal Planning Org. (MPO):

One of the program: Sponsor:

PEB Score:

Criteria:

Functional Class: INTERSTATE





Need ID: 29737

Title: Parks Highway Bridge Replacement Montana Creek,

Sheep Creek, and Goose Creek Bridges

Region: Central Place Name: Willow

**Project Description:** Replace Bridge 215 at Montana Creek, Bridge 213 at Sheep Creek, and the culverts that compose bridge 4040 at Goose Creek on the Parks Highway. The new bridges will have top widths to match the existing roadway width at the time of construction. Pedestrian facilities will be included if new bridge construction conflicts with existing pedestrian bridges.



Phase	Fund	FFY22	FFY23	After2023
Design	NHPP	0	0	
Design	SM	0	0	
Construction	AC	0	0	
Construction	ACC	-8,374,970	-8,374,971	
Construction	NHPP	8,374,970	8,374,971	
Construction	SFF	0	0	
Construction	SM	0	0	
Utilities	NHPP	0	0	
Utilities	SM	0	0	
	Totals:	0	0	

Program:National Highway SystemSponsor:Primary Work:Bridge ReplacementPEB Score:2013 Election District:10 Rural MatSuCriteria:Borough/Census Area:Matanuska - Susitna BoroughFunctional Class:INTERSTATEMunicipal Planning Org.<br/>(MPO):non-MPO





**Need ID: 29738** 

Title: Seward Highway at 36th Avenue Interchange

Region: Central

Place Name: Anchorage

**Project Description:** Reconstruct the 36th Avenue/New Seward Highway signalized intersection as a controlled access interchange. Project will include frontage road connections, bike and pedestrian accomodations, safety related improvements, drainage and other associated improvements.



Phase	Fund	FFY22	FFY23	After2023
	Totals:	0	0	102,000,000

Program: National Highway System Sponsor:
Primary Work: Reconstruction PEB Score:
2013 Election District: 18 Spenard Criteria:
Borough/Census Area: Anchorage, Municipality of Functional Class:
Municipal Planning Org. (MPO):





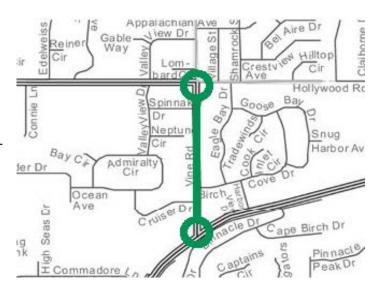
Need ID: 29911

Title: Vine Road Improvements Knik-Goosebay Road to

Hollywood Blvd. **Region:** Central

Place Name: Central Region

**Project Description:** Project will rehabilitate the existing two-lane rural road from the Hollywood Boulevard to Knik-Goose Bay Road. The road will be designed to accommodate ongoing traffic growth. Scope includes repairing roadbed, drainage improvements, repaving, pedestrian accomodations and possible HSIP safety improvements.



Phase	Fund	FFY22	FFY23	After2023
Design	SM	0	0	
Design	STP	0	0	
Right of Way	SM	135,450	0	
Right of Way	STP	1,364,550	0	
	Totals:	1,500,000	0	8,500,000

Program: Alaska Highway System Sponsor:
Primary Work: System Preservation PEB Score:
2013 Election District: 8 Big Lake/Point Mackenzie Criteria:
Borough/Census Area: Matanuska - Susitna Borough Functional Class: MINOR ARTERIAL
Municipal Planning Org. non-MPO

(MPO):





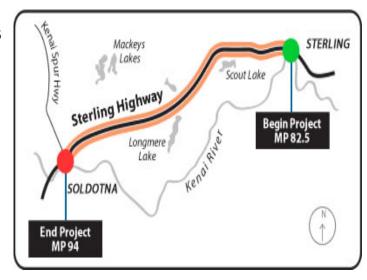
Need ID: 29913

Title: Sterling Safety Corridor Improvements Mile Point 45

- 58 (Milepost 82.5 to 94)

Region: Central Place Name: Soldotna

**Project Description:** Projects consists of expanding the highway from Soldotna to Sterling as a 4 lane highway. Also included are a pathway and HSIP funded safety improvments such as continuous illumination, medians, and center turn lanes.



Phase	Fund	FFY22	FFY23	After2023
Design	NHPP	5,913,050	0	
Design	SM	586,950	0	
Right of Way	NHPP	0	454,850	
Right of Way	SM	0	45,150	
Construction	AC	0	66,408,100	
Construction	SM	0	6,591,900	
Utilities	NHPP	0	3,092,980	
Utilities	SM	0	307,020	
	Totals:	6,500,000	76,900,000	76,900,000

Program:	National Highway System	Sponsor:	
Primary Work:	New Construction	PEB Score:	
2013 Election District:	29 North Kenai	Criteria:	
Borough/Census Area:	Kenai Peninsula Borough	Functional Class:	INTERSTATE
Municipal Planning Org. (MPO):	non-MPO		





**Need ID: 29914** 

Title: Parks Highway Mile Point 63-128 (Milepost 99 to

163) Drainage and Culvert Improvements

Region: Central

Place Name: Central Region

**Project Description:** Project will construct improvements to drainage including culvert repair, replacement, and new installaions, as necessary to provide for adequate

drainage.



Phase	Fund	FFY22	FFY23	After2023
Design	NHPP	2,274,250	909,700	
Design	SM	225,750	90,300	
Right of Way	NHPP	272,910	272,910	
Right of Way	SM	27,090	27,090	
Construction	AC	0	23,379,290	
Construction	SM	0	2,320,710	
Utilities	NHPP	0	272,910	
Utilities	SM	0	27,090	
_	Totals:	2,800,000	27,300,000	23,379,290

Program: National Highway System Sponsor:
Primary Work: System Preservation PEB Score:
2013 Election District: 10 Rural MatSu Criteria:
Borough/Census Area: Matanuska - Susitna Borough Functional Class: INTERSTATE

Municipal Planning Org. (MPO):





**Need ID: 29930** 

**Title:** Glenn Highway Rehabilitation Long Lake Section:

Mile Point 76-85 (Milepost 84.5 to 92)

Region: Central

Place Name: Chickaloon

**Project Description:** Improve alignment and mitigate rockfall. Project design efforts under parent project Need

ID 28089.



Phase	Fund	FFY22	FFY23	After2023
	Totals:	0	0	136,386,000

Program:	National Highway System	Sponsor:	
Primary Work:	Reconstruction	PEB Score:	
2013 Election District:	9 Richardson Highway/East MatSu	Criteria:	
Borough/Census Area:	Matanuska - Susitna Borough	Functional Class:	INTERSTATE
Municipal Planning Org. (MPO):	non-MPO		





Need ID: 29931

Title: Glenn Highway Rehabilitation Mile Point 70-77

(Milepost 79-84.5) **Region:** Central

Place Name: Central Region

**Project Description:** Improve alignment and mitigate rockfall. Project design efforts under parent project Need

ID 28089



Phase	Fund	FFY22	FFY23	After2023
	Totals:	0	0	39,692,000

Program:	National Highway System	Sponsor:	
Primary Work:	Reconstruction	PEB Score:	
2013 Election District:	9 Richardson Highway/East MatSu	Criteria:	
Borough/Census Area:	Matanuska - Susitna Borough	Functional Class:	INTERSTATE
Municipal Planning Org. (MPO):	non-MPO		





Need ID: 30389

Title: Central Region ITS Repair and Upgrade Project

Region: Central Place Name: Various

**Project Description:** Purchase, install, repair, replace, redeploy, operate, and maintain, as allowed by ITS regulations, traffic signal, traveler information, traffic incident management, and illumination, and other Intelligent Transportation Systems (ITS) equipment and activities, improving operations such as remote operation of traffic signals, provide traveler information via changeable message signs and 511, and energy/cost saving in roadway illumination.

(MPO):



Phase	Fund	FFY22	FFY23	After2023
Multi-Phase Activity	NHPP	682,275	682,275	
Multi-Phase Activity	SM	67,725	67,725	
	Totals:	750,000	750,000	1,500,000

Program: Required programs and Preventive Maintenance

Primary Work: ITS

PEB Score: PEB Score: Criteria:

2013 Election District: 92 Central Region

Borough/Census Area: Various Boroughs

Municipal Planning Org. non-MPO



Need ID: 30395

**Title:** Central Region Drainage Improvements and Erosion

Region: Central Place Name: Various

**Project Description:** Projects involves an evaluation of drainage infrastructure as well as erosion threats to the state transportation system. Infrastructure including, culverts, drainage basins, storm drain systems, ditches, swales, bridge embankments and abutments, side slopes, erosion protection features such as dikes and rip rap and other appurtenant drainage and erosion protection infrastructure will be repaired, replaced or improved as neccessary to protect the state's transportation infrastructure.



Phase	Fund	FFY22	FFY23	After2023
Design	NHPP	0	0	
Design	SM	0	0	
Construction	NHPP	2,456,190	0	
Construction	SM	243,810	0	
Utilities	NHPP	90,970	0	
Utilities	SM	9,030	0	
	Totals:	2,800,000	0	0

Program:	National Highway System	Sponsor:	
Primary Work:	System Preservation	PEB Score:	
2013 Election District:	70 MatSu Areawide	Criteria:	
Borough/Census Area:	Various Boroughs	Functional Class:	N/A
Municipal Planning Org. (MPO):	non-MPO		





**Need ID: 30397** 

Title: Central Region ADA Compliance Project

Region: Central Place Name: Various

**Project Description:** This project will provide ADA improvements along State owned and operated routes in the Central Region. Initial phase includes auditing State roads to determine ADA compliance and identify those issues that can be quickly resolved. Prioritization and construction of needed ADA improvements will be identified per audit.



Phase	Fund	FFY22	FFY23	After2023
Multi-Phase Activity	SM	45,150	225,750	
Multi-Phase Activity	STP	454,850	2,274,250	
	Totals:	500,000	2,500,000	2,450,000

Program:	Required programs and Preventive Maintenance	Sponsor:	
Primary Work:	Reconstruction	PEB Score:	
2013 Election District:	92 Central Region	Criteria:	
Borough/Census Area:	Various Boroughs	Functional Class:	N/A
Municipal Planning Org. (MPO):	non-MPO		



**Need ID: 30549** 

Title: Kenai Spur Road Rehabilitation Stage 2

Region: Central Place Name: Soldotna

**Project Description:** Rehabilitate 5.7 miles of the Kenai Spur Highway between Soldotna and Kenai to increase capacity and improve safety from Sports Lake Road to Swires Road. Project will be constructed in two phases. This second phase will construct a 5-lane highway between Sports Lake Road and Eagle Rock Road, and install continuous lighting between Delta Avenue and Dolly Varden Street.



Phase	Fund	FFY22	FFY23	After2023
Design	BOND	480,391	0	
Construction	NHPP	0	37,934,490	
Construction	SM	0	3,765,510	
Utilities	NHPP	0	4,912,380	
Utilities	SM	0	487,620	
	Totals:	480,391	47,100,000	0

Program:	National Highway System	Sponsor:	
Primary Work:	New Construction	PEB Score:	
2013 Election District:	30 Kenai/Soldotna	Criteria:	
Borough/Census Area:	Kenai Peninsula Borough	Functional Class:	PRINCIPAL ARTERIAL - OTHER
Municipal Planning Org. (MPO):	non-MPO	-	





Need ID: 30569

Title: Seward Highway Mile Point 76 - 81 (Milepost 77 to

81) Placer River to Twenty Mile River

Region: Central

Place Name: Anchorage

**Project Description:** The project consists of final work to rehabilitate the Seward Highway including minor realignment and replacement of the following bridges: Placer River Overflow 0627, Placer River Main Cross 0629, Portage Creek 0630 & 0631, 20 Mile River 0634.

(Parent Design project: NID 11925)



Phase	Fund	FFY22	FFY23	After2023
Construction	AC	0	0	
Construction	ACC	0	-46,421,500	
Construction	NHPP	0	46,421,500	
Construction	SM	0	0	
Utilities	NHPP	0	0	
Utilities	SM	0	0	
	Totals:	0	0	45,822,080

Program:National Highway SystemSponsor:Primary Work:ReconstructionPEB Score:2013 Election District:28 South AnchorageCriteria:Borough/Census Area:Kenai Peninsula BoroughFunctional Class:INTERSTATEMunicipal Planning Org.<br/>(MPO):non-MPO





Need ID: 30691

Title: Seward Highway O'Malley Road to Dimond

Boulevard Reconstruction Phase II

Region: Central

Place Name: Anchorage

**Project Description:** This is the second phase of the Seward Highway project, and will reconstructs the Seward Highway from Dimond Boulevard to O'Malley Road. Project includes an underpass to connect 92nd Avenue (west of the Seward Highway) with Academy Drive (east of the Seward Highway). The design is under Need ID 29731.



Phase	Fund	FFY22	FFY23	After2023
	Totals:	0	0	105,000,000

Program:	National Highway System	Sponsor:	
Primary Work:	Reconstruction	PEB Score:	
2013 Election District:	26 Huffman	Criteria:	
Borough/Census Area:	Anchorage, Municipality of	<b>Functional Class:</b>	INTERSTATE
Municipal Planning Org. (MPO):	AMATS		





**Need ID: 31269** 

Title: Seward Highway: Rabbit Creek Road to Girdwood

Planning Environmental Linkage Study

Region: Central

Place Name: Anchorage

**Project Description:** This project will further refine and analyze conceptual highway improvements on the Seward Highway from Rabbit Creek Road to the Alyeska Highway to evaluate environmental challenges and improve the understanding of various design issues and anticipated





Phase	Fund	FFY22	FFY23	After2023
Other / Miscellaneous	NHPP	2,729,100	0	
Other / Miscellaneous	SM	270,900	0	
-	Totals:	3,000,000	0	0

 Program:
 National Highway System
 Sponsor:

 Primary Work:
 Research
 PEB Score:

 2013 Election District:
 50 Anchorage Areawide
 Criteria:

 Borough/Census Area:
 Anchorage, Municipality of
 Functional Class:
 INTERSTATE

 Municipal Planning Org. (MPO):
 AMATS



Need ID: 31270

Title: Parks Highway: Houston to Willow Rehabilitation

Region: Central

Place Name: Central Region

Project Description: Project consist of rehabiliation of the

highway including any needed safety and capacity

improvements to the Parks Highway between Houston and

Willow.



Phase	Fund	FFY22	FFY23	After2023
Design	NHPP	454,850	636,790	
Design	SM	45,150	63,210	
	Totals:	500,000	700,000	22,900,000

Program: National Highway System

Primary Work: Reconstruction

PEB Score:

2013 Election District: 10 Rural MatSu

Borough/Census Area: Matanuska - Susitna Borough

Municipal Planning Org. (MPO):

The sponsor: PEB Score: Criteria: Interval System

Functional Class: Interval Interval System

Functional Class: Interval Interval System

Matanuska - Susitna Borough

Not identified





Need ID: 31274

Title: Glenn Highway: Airport Heights to Parks Highway

Rehabilitation Region: Central

Place Name: Anchorage

**Project Description:** Project consists of rehabiliation the Glenn Highway between Airport Heights and the Parks

Highway to be coordinated with HSIP safety

improvements.



Phase	Fund	FFY22	FFY23	After2023
Design	NHPP	181,940	0	
Design	SM	18,060	0	
Right of Way	AC	0	45,485	
Right of Way	SM	0	4,515	
-	Totals:	200,000	50,000	66,500,000

Program:	National Highway System	Sponsor:	
Primary Work:	Reconstruction	PEB Score:	
2013 Election District:	12 Chugiak/Gateway	Criteria:	
Borough/Census Area:	Anchorage, Municipality of	Functional Class:	INTERSTATE
Municipal Planning Org. (MPO):	AMATS		





**Need ID: 31276** 

Title: Old Sterling Highway: Anchor River Bridge

Replacement Region: Central

Place Name: Anchor Point

**Project Description:** Project consists of design effort to replace the Anchor River Bridge on the Old Sterling

Highway.



Phase	Fund	FFY22	FFY23	After2023
Construction	BOND	0	0	
Construction	OSF	0	0	
Utilities	OSF	0	0	
	Totals:	0	0	0

Program: National Highway System

Primary Work: Bridge Replacement

2013 Election District: 31 Homer/South Kenai

Borough/Census Area: Kenai Peninsula Borough

Municipal Planning Org. (MPO):

Sponsor:

PEB Score:

Criteria:

Functional Class: MINOR COLLECTOR





Need ID: 31329

Title: Glenn Highway: South Inner Springer Loop (Cienna

Avenue) to Old Glenn Highway

Region: Central Place Name: Palmer

**Project Description:** Reconstruct to four lanes, pathway and shoulders. Accommodate turning movements, add frontage roads, traffic, safety, and intersection improvements, as necessary and feasible. This project is the first segment of the Parent Design project Need ID 11959 the Glenn Highway: Parks Highway to Old Glenn Highway and is also associated with Need ID 31330.



Phase	Fund	FFY22	FFY23	After2023
Construction	ACC	0	0	
Construction	NHPP	0	0	
	Totals:	0	0	0

Program: National Highway System Sponsor:
Primary Work: New Construction PEB Score:
2013 Election District: 11 Greater Palmer Criteria:
Borough/Census Area: Matanuska - Susitna Borough Functional Class: INTERSTATE

Municipal Planning Org. (MPO):





Need ID: 31330

Title: Glenn Highway: Parks Highway to South Inner

Springer Loop (Cienna Avenue)

Region: Central Place Name: Palmer

**Project Description:** Reconstruct to four lanes, pathway and shoulders. Accommodate turning movements, add frontage roads, traffic, safety, and intersection improvements, as necessary and feasible. This project is the second segment of the Parent Design project Need ID 11959 the Glenn Highway: Parks Highway to Old Glenn Highway and is also associated with Need ID 31329.



Phase	Fund	FFY22	FFY23	After2023
Construction	AC	0	43,028,810	
Construction	SM	0	4,271,190	
Utilities	AC	0	11,826,100	
Utilities	SM	0	1,173,900	
	Totals:	0	60,300,000	54,854,910

Program:National Highway SystemSponsor:Primary Work:New ConstructionPEB Score:2013 Election District:11 Greater PalmerCriteria:Borough/Census Area:Matanuska - Susitna BoroughFunctional Class:INTERSTATEMunicipal Planning Org. (MPO):non-MPO





**Need ID:** 31493

Title: Kings River Bridge Replacement

Region: Central

Place Name: Central Region

Project Description: Replace Kings River Bridge on

Glenn Highway.



Phase	Fund	FFY22	FFY23	After2023
Construction	AC	14,604,760	0	
Construction	SM	1,032,240	0	
Utilities	NHPP	90,970	0	
Utilities	SM	9,030	0	
	Totals:	15,737,000	0	14,604,760

Program:	National Highway System	Sponsor:	
Primary Work:	Bridge Replacement	PEB Score:	
2013 Election District:	9 Richardson Highway/East MatSu	Criteria:	
Borough/Census Area:	Matanuska - Susitna Borough	Functional Class:	INTERSTATE
Municipal Planning Org. (MPO):	non-MPO		





**Need ID: 31496** 

Title: Anton Anderson Memorial (Whittier) Tunnel

Region: Central Place Name: Whittier

**Project Description:** Project consists of improvement to the driving surface and rail bed as well as replacement of

toll facility and other equipment



Phase	Fund	FFY22	FFY23	After2023
Construction	NHPP	2,247,619	0	
Construction	SM	223,107	0	
Utilities	AC	0	0	
Utilities	ACC	-7,759,080	0	
Utilities	NHPP	7,759,080	0	
Utilities	SM	0	0	
	Totals:	2,470,726	0	0

Program:National Highway SystemSponsor:Primary Work:System PreservationPEB Score:2013 Election District:28 South AnchorageCriteria:Borough/Census Area:Valdez-CordovaFunctional Class:MINOR COLLECTORMunicipal Planning Org.<br/>(MPO):non-MPO





Need ID: 31839

Title: Glenn Highway Incident Management Traffic

Accommodations
Region: Central
Place Name: Various

**Project Description:** Project will construct modifications and improvements to facilitate efficient through travel along the Glenn Highway corridor and nearby roads between Boniface Parkway and the Parks Highway so that during times when lanes are blocked by accidents or other events, gridlock does not preclude travel between Anchorage, Eagle River and the Matanuska Valley.



Phase	Fund	FFY22	FFY23	After2023
Design	NHPP	0	909,700	
Design	SM	0	90,300	
	Totals:	0	1,000,000	18,900,000

 Program:
 National Highway System
 Sponsor:

 Primary Work:
 Congestion
 PEB Score:

 2013 Election District:
 92 Central Region
 Criteria:

 Borough/Census Area:
 Various Boroughs
 Functional Class:
 INTERSTATE

 Municipal Planning Org. (MPO):
 non-MPO



Need ID: 31841

Title: Glenn Highway Arctic Avenue to Palmer-Fishhook

Road Safety and Capacity Improvements

Region: Central Place Name: Various

**Project Description:** Project will construct capacity Improvements to the Glenn Highway to Palmer Fishhook

Road.



Phase	Fund	FFY22	FFY23	After2023
Design	NHPP	620,666	0	
Design	SM	61,609	0	
	Totals:	682,275	0	21,365,000

Program: National Highway System Sponsor:
Primary Work: Congestion PEB Score:

2013 Election District: 92 Central Region Criteria:
Borough/Census Area: Various Boroughs Functional Class: INTERSTATE

Municipal Planning Org. (MPO):





Need ID: 31843

Title: Seward Highway and Tudor Road Interchange

Reconstruction Region: Central

Place Name: Anchorage

**Project Description:** Project will reconstruct the Tudor Road interchange. Interchange ins at the end of its design life and has operation issues with the current traffic loads.



Phase	Fund	FFY22	FFY23	After2023
Design	NHPP	2,729,100	0	
Design	SM	270,900	0	
	Totals:	3,000,000	0	36,000,000

Program:National Highway SystemSponsor:Primary Work:ReconstructionPEB Score:2013 Election District:19 MountainviewCriteria:Borough/Census Area:Anchorage, Municipality ofFunctional Class:INTERSTATEMunicipal Planning Org. (MPO):AMATS





Need ID: 31846

Title: Glenn Highway and Hiland Road Interchange

Preservation and Operational Improvements

Region: Central

Place Name: Eagle River

Project Description: Project will evaluate alternatives to make short term improvements to the Hiland Road interchange utilizing the existing bridge over the highway.



Phase	Fund	FFY22	FFY23	After2023
Design	NHPP	409,365	0	
Design	SM	40,365	0	
_	Totals:	449,730	0	8,640,000

Program: National Highway System **Sponsor:** Primary Work: Reconstruction **PEB Score:** 2013 Election District: 50 Anchorage Areawide Criteria: Borough/Census Area: Anchorage, Municipality of Functional Class: INTERSTATE Municipal Planning Org. AMATS

(MPO):



Need ID: 31847

**Title:** Bethel Chief Eddie Hoffman Highway Rehabilitation

Region: Central Place Name: Bethel

**Project Description:** Rehabilitation of Chief Eddie Hoffman Highway from Airport to Watsons Corner including Roadside Hardware, Drainage Improvements, Intersection Improvements, ADA improvements (such as curb ramps and sidewalks), Right-Of-Way, and Utilities.



Phase	Fund	FFY22	FFY23	After2023
Design	SM	0	92,558	
Design	STP	0	932,443	
	Totals:	0	1,025,001	35,500,000

 Program:
 Alaska Highway System
 Sponsor:

 Primary Work:
 Reconstruction
 PEB Score:

 2013 Election District:
 38 Lower Kuskokwim
 Criteria:

 Borough/Census Area:
 Bethel
 Functional Class:
 MINOR ARTERIAL

 Municipal Planning Org. (MPO):
 non-MPO



Need ID: 31898

**Title:** Nelson Island Accessibility & Transportation Infrastructure Viability Enhancement (NATIVE)

Region: Central

Place Name: Nelson Island

**Project Description:** This TIGER grant will construct approximately 21 miles of multimodal trails comprised of above ground, synthetic Geocell mats with an open configuration to protect native vegetation, including necessary fish culverts and bridges, connecting Toksook Bay to Nightmute and Unkumiut.



Phase	Fund	FFY22	FFY23	After2023
Multi-Phase Activity	3PF	0	0	
Multi-Phase Activity	TIGER	0	0	
	Totals:	0	0	0

Program: Required programs and Sponsor: Nunakauyarmiut Tribe

Preventive Maintenance

Primary Work: New Construction PEB Score:

2013 Election District: 32 Kodiak/Cordova/Seldovia Criteria:

Borough/Census Area: Bethel Functional Class: N/A

Municipal Planning Org. non-MPO

(MPO):





Need ID: 32298

Title: Knik Goose Bay Road Reconstruction Centaur

Avenue to Vine Road Stage 1

Region: Central Place Name: Wasilla

**Project Description:** Project consists of widening the Knik-Goose Bay Road to a divided 4 lane facility from Centaur Avenue (near the Parks Highway) to Vine Road, a distance of 6.44 miles. Scope includes separated bike/ped facilities, appropriate safety engineering strategies such as rumble strips and reducing/combining access points that are determined to be most effective at reducing crashes along the road. Project will be constructed in two phases. The first stage of construction will be funded under this Need ID and the final stage under Need ID 24596.



Phase	Fund	FFY22	FFY23	After2023
Construction	AC	52,762,600	0	
Construction	SM	5,237,400	0	
Utilities	AC	8,824,090	0	
Utilities	SM	875,910	0	
	Totals:	67,700,000	0	67,700,000

Program:	National Highway System	Sponsor:	
Primary Work:	Reconstruction	PEB Score:	
2013 Election District:	70 MatSu Areawide	Criteria:	
Borough/Census Area:	Matanuska - Susitna Borough	Functional Class:	PRINCIPAL ARTERIAL - OTHER
Municipal Planning Org. (MPO):	not identified		





Need ID: 32299

Title: Takotna River Bridge Replacement

Region: Central Place Name: Takotna

**Project Description:** Replace existing 80 year old bridge over the Takotna River (bridge #0464), that is severely

weight restricted.



Phase	Fund	FFY22	FFY23	After2023
Right of Way	SFF	0	0	
Right of Way	SM	0	0	
Construction	SFF	10,400,000	0	
Construction	SM	1,100,000	0	
	Totals:	11,500,000	0	0

Program: Community Transportation Sponsor:

Program

Primary Work: Bridge Replacement PEB Score:

2013 Election District: 37 Bristol Bay/Aleutians/Upper Criteria:

Kuskokwim

Borough/Census Area: Yukon-Koyukuk Functional Class: MINOR COLLECTOR

Municipal Planning Org. non-MPO

(MPO):





Need ID: 32300

**Title:** Sterling Hwy Mile Point 8-25 (Milepost 45-60) Sunrise Inn to Skilak Lake Road Construction Stage 1

Region: Central

Place Name: Cooper Landing

**Project Description:** This is the initial construction phase of the parent project, Need ID 2673. This initial construction project consists of environmental mitigation efforts, advance clearing of entire Sterling Highway (MP 45-60) project corridor. Also includes Stage 1 work on the existing Sterling Highway alignment near Cooper Landing at approximately MP 44.5 to 46.5 and at western end of project at MP 56 to 58.



Phase	Fund	FFY22	FFY23	After2023
Construction	AC	0	63,679,000	
Construction	ACC	0	0	
Construction	NHPP	0	0	
Construction	SM	0	6,321,000	
Utilities	NHPP	0	0	
Utilities	SM	0	0	
	Totals:	0	70,000,000	63,679,000

Program:	National Highway System	Sponsor:	
Primary Work:	New Construction	PEB Score:	
2013 Election District:	29 North Kenai	Criteria:	
Borough/Census Area:	Kenai Peninsula Borough	Functional Class:	INTERSTATE
Municipal Planning Org. (MPO):	not identified		





Need ID: 32319

**Title:** Sterling Hwy Mile Point 8-25 (Milepost 45-60) Sunrise Inn to Skilak Lake Rd Con New Hwy Align st 3&4

Region: Central

Place Name: Cooper Landing

**Project Description:** This is Stage 3 and 4 of the construction phase of the parent project, Need ID 2673. It is the main construction phase of the new highway alignment both east and west of Juneau Creek. Work includes buildup of the highway roadbed, and construction of wildlife and pedestrian crossings and trailheads. This project is associated with Need ID 32683. Construction of Bridge over Juneau Creek is included in Need ID 33242.



Phase	Fund	FFY22	FFY23	After2023
Construction	AC	141,003,500	0	
Construction	SM	13,996,500	0	
Utilities	NHPP	0	0	
Utilities	SM	0	0	
	Totals:	155,000,000	0	141,003,500

Program: National Highway System Sponsor:
Primary Work: New Construction PEB Score:
2013 Election District: 29 North Kenai Criteria:
Borough/Census Area: Kenai Peninsula Borough Functional Class: INTERSTATE

Municipal Planning Org. (MPO):



Need ID: 32338

**Title:** Seward Highway Mile Point 98-105 (Milepost 99-105) Bird and Indian Improvements Stage 2

Region: Central

Place Name: Anchorage

**Project Description:** Design and construct Seward Highway improvements. Project includes passing lanes and bike/ped trail. Includes replacement of bridge over Indian Creek. This Need ID was created as the previous Need ID 12640 was used to construct the first segment of this project.



Phase	Fund	FFY22	FFY23	After2023
Construction	ACC	0	0	
Construction	NHPP	0	0	
Utilities	ACC	0	0	
Utilities	NHPP	0	0	
	Totals:	0	0	0

Program: National Highway System

Primary Work: New Construction

2013 Election District: 28 South Anchorage

Borough/Census Area: Anchorage, Municipality of

Municipal Planning Org. (MPO):

PEB Score:

Criteria:

Functional Class: INTERSTATE



**Need ID: 32682** 

**Title:** Sterling Hwy Mile Point 8-25 (Milepost 45-60) Sunrise Inn to Skilak Lake Road Construction Stage 5

Region: Central Place Name: Kenai

**Project Description:** Stage 5 will construct the western intersection connecting the new highway alignment back to

the existing Sterling Highway Alignment.



Phase	Fund	FFY22	FFY23	After2023
	Totals:	0	0	60,000,000

Program:National Highway SystemSponsor:Primary Work:New ConstructionPEB Score:2013 Election District:29 North KenaiCriteria:Borough/Census Area:Kenai Peninsula BoroughFunctional Class:INTERSTATEMunicipal Planning Org.<br/>(MPO):not identified





**Need ID: 32683** 

**Title:** Sterling hwy Mile Point 8-25 (Milepost 45-60) Sunrise Inn to Skilak Lake Rd Construct Stage 6

Region: Central

Place Name: Cooper Landing

**Project Description:** Stage 6 will include paving, striping, guardrail, signage, and trailheads between MP 46.5 and 56. This project is also associated with Need ID 32319.



Phase	Fund	FFY22	FFY23	After2023
	Totals:	0	0	60,000,000

Program:National Highway SystemSponsor:Primary Work:New ConstructionPEB Score:2013 Election District:29 North KenaiCriteria:Borough/Census Area:Kenai Peninsula BoroughFunctional Class:INTERSTATEMunicipal Planning Org.<br/>(MPO):not identified





Need ID: 32721

Title: Hemmer Road Upgrade and Extension

Region: Central Place Name: Palmer

**Project Description:** The Project will extend and upgrade approximately 0.50 miles of Hemmer Road from the Palmer-Wasilla Highway to Bogard Road consisting of two travel lanes and a center turn lane. Improvements include a traffic signal at the Bogard Road intersection, shoulders, pedestrian and bicycle infrastructure, drainage and safety items.



Phase	Fund	FFY22	FFY23	After2023
Design	3PF	141,341	0	
Design	STP	288,659	0	
	Totals:	430,000	0	5,575,000

**Program:** Community Transportation

Program

Primary Work: Reconstruction

2013 Election District: 11 Greater Palmer

Borough/Census Area: Matanuska - Susitna Borough

Municipal Planning Org. not identified

(MPO):

Sponsor:

**PEB Score:** 

Criteria:

Functional Class: MINOR ARTERIAL





Need ID: 32722

Title: Hermon Road Upgrade and Extension

Region: Central Place Name: Wasilla

**Project Description:** Project will extend and upgrade Hermon Road from the Parks Highway frontage road (Sun Mountain Avenue) to the Palmer-Wasilla Highway, approximately 0.80 miles. Improvements will include travel and turn lanes, shoulders, pedestrian and bicycle facilities, drainage and safety items along with a new traffic signal at the Palmer-Wasilla Highway intersection.



Phase	Fund	FFY22	FFY23	After2023
Design	3PF	0	773,245	
Design	STP	0	76,755	
	Totals:	0	850,000	7,400,000

**Program:** Community Transportation

Program

Primary Work: Reconstruction

2013 Election District: 7 Greater Wasilla

Borough/Census Area: Matanuska - Susitna Borough

Municipal Planning Org. non-MPO

(MPO):

Sponsor:

**PEB Score:** 

Criteria:

Functional Class: MINOR ARTERIAL





Need ID: 32723

Title: Redoubt Avenue and Smith Way Rehabilitation

Region: Central Place Name: Soldotna

Project Description: Project will repave and improve part of Redoubt Ave, a Soldotna owned road, continuing to where it becomes Smith Way, a State owned road, at Sterling Hwy. This is primarily an asset management project. Project will rehabilitate sidewalks and bring into ADA compliance. This roadway provides an important bypass to the busy intersection of Kenai Spur Highway (NHPP) and Sterling Highway (Interstate). For travelers going south from Kenai or east from Soldotna this could be an important alternative when the intersection at Sterling Highway is compromised by traffic, crashes and emergency events.



Phase	Fund	FFY22	FFY23	After2023
Design	3PF	0	31,244	
Design	STP	0	314,756	
Right of Way	3PF	0	36,120	
Right of Way	STP	0	363,880	
	Totals:	0	746,000	4,413,000

Program:	Community Transportation Program	Sponsor:	
Primary Work:	Reconstruction	PEB Score:	
2013 Election District:	30 Kenai/Soldotna	Criteria:	
Borough/Census Area:	Kenai Peninsula Borough	Functional Class:	MINOR COLLECTOR
Municipal Planning Org. (MPO):	not identified		





Need ID: 32724

Title: Seldon Road Upgrade and ExtensionSeldon Road

Upgrade and Extension Region: Central Place Name: Palmer

**Project Description:** The project extends Seldon Road on a new alignment to the north from its current terminus at Beverly Lake Road (a residential subdivision road) and connect to Pittman Road. Project development includes completion of design and right-of-way along with full construction of a new arterial level facility with separated bike path.



Phase	Fund	FFY22	FFY23	After2023
Design	3PF	0	45,485	
Design	STP	0	4,515	
	Totals:	0	50,000	9,625,000

**Program:** Community Transportation

Program

Primary Work: Reconstruction

2013 Election District: 8 Big Lake/Point Mackenzie

Borough/Census Area: Matanuska - Susitna Borough

Municipal Planning Org. non-MPO

(MPO):

Sponsor:

PEB Score:
Criteria:
Functional Class: MINOR ARTERIAL





Need ID: 32726

Title: Trunk Road (Nelson Road) UpgradeTrunk Road

(Nelson Road) Upgrade

Region: Central
Place Name: Wasilla

**Project Description:** The Project starts at the end of the MSB constructed Phase I near the east end of Fetlock Street. The project will lift the road surface, improve pedestrian facilities, remove the old sub-standard bridge and construct a new bridge across Wasilla Creek to address pedestrian, flooding and safety considerations.



Phase	Fund	FFY22	FFY23	After2023
Design	3PF	250,000	0	
	Totals:	250,000	0	3,769,000

**Program:** Community Transportation

Program

Primary Work: Reconstruction

2013 Election District: 12 Chugiak/Gateway

Borough/Census Area: Matanuska - Susitna Borough

Municipal Planning Org. non-MPO

(MPO):

Sponsor:

**PEB Score:** 

Criteria:

Functional Class: MAJOR COLLECTOR



Need ID: 32728

Title: Akakeek, Ptarmigan, and DeLapp Streets -

Region: Central Place Name: Bethel

**Project Description:** This project will widen the roadway where practical, improve drainage, and apply dust palliative to Akakeek Street from Ridgecrest Drive to Ptarmigan Street, DeLapp from Ptarmigan Street to Akakeek Street, and Ptarmigan Street from the Delapp Street intersection to the entrance of the Lulu Heron Congregate Home.



Phase	Fund	FFY22	FFY23	After2023
Design	3PF	63,210	0	
Design	STP	636,790	0	
Right of Way	3PF	0	54,180	
Right of Way	STP	0	545,820	
	Totals:	700,000	600,000	6,709,000

Program:	Community Transportation Program	Sponsor:	
Primary Work:	Reconstruction	PEB Score:	
2013 Election District:	38 Lower Kuskokwim	Criteria:	
Borough/Census Area:	Bethel	Functional Class:	LOCAL
Municipal Planning Org. (MPO):	non-MPO		



Need ID: 32778

**Title:** Snow River Bridges Nonmotorized Pathway as Environmental Mitigation for Sterling Highway MP 45-60

Co

Region: Central Place Name: Seward

Project Description: Project will construct a nonmotorized pathway to be attached to the Snow River Bridges on the Seward Highway. This projects is intended to mitigate the impacts associated with the Sterling Highway MP 45-60 Construction Projects (Need ID's 2673, 32300, 32319, 32682, 32683). Construction of the nonmotorized pathway will occur concurrent with and coordinated with the Seward Highway MP 17-22.5 Project (Need ID 2617) which includes sholuder widening to accomodate nonmotorized use.



Phase	Fund	FFY22	FFY23	After2023
Design	NHPP	0	0	
Design	SM	0	0	
Construction	NHPP	2,729,108	0	
Construction	SM	270,901	0	
	Totals:	3,000,009	0	0

Program:	National Highway System	Sponsor:	
Primary Work:	New Construction	PEB Score:	
2013 Election District:	29 North Kenai	Criteria:	
Borough/Census Area:	Anchorage, Municipality of	Functional Class:	INTERSTATE
Municipal Planning Org. (MPO):	not identified		





Need ID: 33018

Title: Quartz Creek Bridge Replacement

Region: Central Place Name: Kenai

Project Description: remove and replace the Quartz

Creek Bridge



Phase	Fund	FFY22	FFY23	After2023
Construction	FLAP	3,911,710	0	
Construction	SM	207,690	0	
Construction	STP	2,092,310	0	
	Totals:	6,211,710	0	0

Program:	National Highway System	Sponsor:	
Primary Work:	Bridge Replacement	PEB Score:	
2013 Election District:	30 Kenai/Soldotna	Criteria:	
Borough/Census Area:	Kenai Peninsula Borough	Functional Class:	
Municipal Planning Org. (MPO):	not identified		





Need ID: 33038

Title: Kenai Bridge Access Road Pedestrian Pathway

Region: Central Place Name: Kenai

**Project Description:** Construct approximately 1.3 mile paved and separated pathway along the Bridge Access Road from intersection with Beaver Loop Road to intersection with the Kenai Spur Highway.



Phase	Fund	FFY22	FFY23	After2023
Design	3PF	46,861	0	
Design	TAP	472,078	0	
Construction	3PF	0	237,210	
Construction	TAP	0	2,389,690	
Utilities	3PF	0	10,878	
Utilities	TAP	0	109,585	
	Totals:	518,939	2,747,363	0

**Program:** Transportation Alternatives

Program

Primary Work: New Construction

2013 Election District: 30 Kenai/Soldotna

Borough/Census Area: Kenai Peninsula Borough

Municipal Planning Org. not identified

(MPO):

Sponsor:

PEB Score:

Criteria:

Functional Class: N/A





Need ID: 33039

Title: Kenai River Flats Facility Improvements

Region: Central Place Name: Kenai

**Project Description:** Construct a walkway along the banks of the Kenai River for ADA compliant access to the

Kenai River. Install interpretive signage.



Phase	Fund	FFY22	FFY23	After2023
Design	3PF	0	0	
Design	TAP	0	0	
Construction	3PF	0	253,282	
Construction	ILLU	0	499,790	
Construction	TAP	0	2,051,816	
	Totals:	0	2,804,888	0

**Program:** Transportation Alternatives

Program

Primary Work: New Construction

2013 Election District: 30 Kenai/Soldotna

Borough/Census Area: Kenai Peninsula Borough

Municipal Planning Org. non-MPO

(MPO):

Sponsor:

**PEB Score:** 

Criteria:





**Need ID: 33040** 

Title: Soldotna Community Connections and ADA

Improvements
Region: Central
Place Name: Soldotna

**Project Description:** Provide non-motorized connections between community assets and improve access to City

facilities for those with disabilities.



Phase	Fund	FFY22	FFY23	After2023
Design	3PF	44,245	0	
Design	TAP	445,728	0	
Construction	3PF	0	117,003	
Construction	ILLU	0	442,907	
Construction	TAP	0	735,797	
Utilities	3PF	0	3,264	
Utilities	TAP	0	32,875	
	Totals:	489,973	1,331,846	0

**Program:** Transportation Alternatives

Program

**Primary Work:** New Construction

2013 Election District: 30 Kenai/Soldotna

Borough/Census Area: Kenai Peninsula Borough

Municipal Planning Org. not identified

(MPO):

Sponsor:

PEB Score:

Criteria:

Functional Class: N/A





**Need ID: 33044** 

Title: AMATS TA Allocation

Region: Central

Place Name: Anchorage

**Project Description:** AMATS Transportation Alternatives

Program Allocation. See AMATS TIP for projects.



Phase	Fund	FFY22	FFY23	After2023
Multi-Phase Activity	3PF	177,382	182,149	
Multi-Phase Activity	TAP	1,786,981	1,835,000	
	Totals:	1,964,363	2,017,149	3,800,000

**Program:** Transportation Alternatives

Program

Primary Work: New Construction

**2013 Election District:** 50 Anchorage Areawide

Borough/Census Area: Anchorage, Municipality of

Municipal Planning Org. not identified

(MPO):

Sponsor:

**PEB Score:** 

Criteria:



**Need ID: 33242** 

**Title:** Sterling Hwy Mile Point 8-25 (Milepost 45-60) Sunrise Inn to Skilak Lake Rd Juneau Creek Bridge Con

Region: Central

Place Name: Cooper Landing

**Project Description:** This is Stage 2 of the parent project, need ID 2673. Project will construct Juneau Creek Bridge near MP 51 on the new highway alignment. Project relies on steel purchased previously in separate project need ID 34182.



Phase	Fund	FFY22	FFY23	After2023
Construction	AC	0	109,164,300	
Construction	SM	0	10,835,700	
Utilities	AC	0	0	
Utilities	ACC	-909,700	0	
Utilities	NHPP	909,700	0	
Utilities	SM	0	0	
	Totals:	0	120,000,000	0

Program:National Highway SystemSponsor:Primary Work:New ConstructionPEB Score:2013 Election District:29 North KenaiCriteria:Borough/Census Area:Kenai Peninsula BoroughFunctional Class:INTERSTATEMunicipal Planning Org. (MPO):not identified





Need ID: 33247

Title: Seward Highway MP 14 Railroad Crossing

Reconstruction Region: Central

Place Name: Anchorage

**Project Description:** Project will reconstruct ARRC undercrossing near Mile 14 of the Seward Highway to accommodate ARRC's project to elevate railroad track by

3 feet.



Phase	Fund	FFY22	FFY23	After2023
Design	NHPP	909,700	0	
Design	SM	90,300	0	
Utilities	NHPP	0	1,819,400	
Utilities	SM	0	180,600	
	Totals:	1,000,000	2,000,000	30,000,000

Program:	National Highway System	Sponsor:	
Primary Work:	New Construction	PEB Score:	
2013 Election District:	29 North Kenai	Criteria:	
Borough/Census Area:	Kenai Peninsula Borough	Functional Class:	PRINCIPAL ARTERIAL - F REEWAY/EXPRESSWAY
Municipal Planning Org. (MPO):	not identified	-	





Need ID: 33249

Title: Napakiak Multi-Modal Study

Region: Central Place Name: Napakiak

**Project Description:** A multi-modal study to evaluate the public transportation options for the village of Napakiak. The community is seeking to relocate due to accelerating coastal erosion. The study will focus on construction of a road between Napakiak to Bethel and relocation of the community's airport. Results from the study would identify potential road alignments, potential airport locations, and provide high level costs estimates for construction and annual maintenance for both modes. A new community site must be formally selected before the study can begin



Phase	Fund	FFY22	FFY23	After2023
Other / Miscellaneous	SM	45,150	0	
Other / Miscellaneous	STP	454,850	0	
	Totals:	500,000	0	0

Program: Aviation Sponsor:
Primary Work: Other PEB Score:
2013 Election District: 38 Lower Kuskokwim Criteria:
Borough/Census Area: Bethel Functional Class: N/A
Municipal Planning Org. (MPO):



Need ID: 33683

Title: Abbott Rd Pavement Preservation: New Seward

Hwy to Lake Otis Pkwy **Region:** Central

Place Name: Anchorage

**Project Description:** pavement preservation of (respective roadway) including drainage and other

improvements necessary to maintain the corridor in a state

of good repair



Phase	Fund	FFY22	FFY23	After2023
Design	NHPP	909,700	0	
Design	SM	90,300	0	
	Totals:	1,000,000	0	6,600,000

 Program:
 National Highway System
 Sponsor:

 Primary Work:
 Reconstruction
 PEB Score:

 2013 Election District:
 25 Abbott
 Criteria:

 Borough/Census Area:
 Anchorage, Municipality of OTHER
 Functional Class: OTHER

Municipal Planning Org. AMATS





Need ID: 33686

Title: Muldoon Road Pavement Preservation: Debarr to

Glenn Highway **Region:** Central

Place Name: Anchorage

**Project Description:** Pavement preservation of (respective roadway) including drainage and other

improvements necessary to maintain the corridor in a state

of good repair.



Phase	Fund	FFY22	FFY23	After2023
Design	NHPP	909,700	0	
Design	SM	90,300	0	
	Totals:	1,000,000	0	14,400,000

Program: National Highway System Sponsor:

Primary Work: Reconstruction PEB Score:

2013 Election District: 15 Elmendorf Criteria:

Borough/Census Area: Anchorage, Municipality of Functional Class: PRINCIPAL ARTERIAL -

OTHER

Municipal Planning Org. AMATS





Need ID: 33693

Title: Big Lake Rd Pavement Preservation: MP 3.6 to 9.1

(North Shore Dr to Burma Rd)

Region: Central Place Name: Big Lake

**Project Description:** Pavement preservation of this Alaska Highway System route, including drainage improvements and other needed repairs possibly including: dig-outs, bridge repairs, guardrail, lighting, roadside hardware, signing, striping vegetation, clearing, utilities, and pathway repairs to include ADA curb ramps.



Phase	Fund	FFY22	FFY23	After2023
Design	NHPP	295,652	0	
Design	SM	29,348	0	
	Totals:	325,000	0	5,310,000

Program: Alaska Highway System Sponsor:
Primary Work: Reconstruction PEB Score:
2013 Election District: 10 Rural MatSu Criteria:
Borough/Census Area: Matanuska - Susitna Borough Functional Class: MINOR ARTERIAL

Municipal Planning Org. non-MPO



**Need ID: 33696** 

Title: Moose Creek Bridge Reconstruction - Petersville

Road MP 7.0 **Region:** Central

Place Name: Chickaloon

Project Description: Replacement of Moose Creek

Bridge on Petersville Road.



Phase	Fund	FFY22	FFY23	After2023
Design	SM	45,150	0	
Design	STP	454,850	0	
Right of Way	SM	0	903	
Right of Way	STP	0	9,097	
	Totals:	500,000	10,000	4,000,000

Program: National Highway System Sponsor:
Primary Work: Bridge Rehabilitation PEB Score:

2013 Election District: 6 Eielson/Denali/Upper Yukon/Border Region

Borough/Census Area: Matanuska - Susitna Borough Matanuska - Susitna Borough Municipal Planning Org. (MPO):

PEB Score:
Criteria:
Yukon/Border Region

Functional Class: INTERSTATE





Need ID: 33741

Title: Seward Highway: Sterling Highway Intersection

Improvements Region: Central Place Name: Various

Project Description: Construct improvements to the Seward Highway and Sterling Highway intersection to

improve traffice flow and safety.



Phase	Fund	FFY22	FFY23	After2023
Design	NHPP	1,819,400	0	
Design	SM	180,600	0	
	Totals:	2,000,000	0	35,200,000

Program: National Highway System Sponsor: Primary Work: Reconstruction **PEB Score:** 2013 Election District: 29 North Kenai Criteria: Borough/Census Area: Kenai Peninsula Borough Functional Class: INTERSTATE Municipal Planning Org. non-MPO



**Need ID: 33862** 

Title: AMATS Carbon Reduction Program Allocation

Region: Central

Place Name: Anchorage

**Project Description:** For projects that support the reduction of transportation emissions, includes: evaluations, plans and the design and construction of projects in accordance with 23 USC ?175, within the AMATS MPO.



Phase	Fund	FFY22	FFY23	After2023
Multi-Phase Activity	3PF	323,198	334,518	
Multi-Phase Activity	CRP	3,255,966	3,370,000	
	Totals:	3,579,164	3,704,518	7,300,000

Program: Required programs and Preventive Maintenance

Primary Work: Congestion

PEB Score:

2013 Election District: 50 Anchorage Areawide

Borough/Census Area: Anchorage, Municipality of

Municipal Planning Org. (MPO):

AMATS



Need ID: 33881

**Title:** Kenai Peninsula Bridge Preservation Project, Quartz

Creek Bridge, Schooner landing Bridge, and Coope

Region: Central Place Name: Kenai

improvements as necessary.

**Project Description:** Project will perform preservation related activities on three Sterling Highway bridges (Kenai River at Schooners Landing, Kenai River at Coopers Landing, Sterling Highway at Quartz Creek). Improvements anticipated include rehabilitation of bridge deck overlay, replacement of bridge joints, and other



Phase	Fund	FFY22	FFY23	After2023
Design	NHPP	181,940	0	
Design	SM	18,060	0	
	Totals:	200,000	0	3,675,250

Program:	Required programs and Preventive Maintenance	Sponsor:	
Primary Work:	System Preservation	PEB Score:	
2013 Election District:	29 North Kenai	Criteria:	
Borough/Census Area:	Kenai Peninsula Borough	Functional Class:	INTERSTATE
Municipal Planning Org. (MPO):	non-MPO	_	





Need ID: 33921

**Title:** Fairview Loop Road Pathway and Safety

Improvements
Region: Central
Place Name: Wasilla

**Project Description:** Construct spot rehabilitation and safety improvements along Fairview Loop Road between Top of the World Circle and South Bearing Tree Way and a separated pathway from Top of the World Circle to Fern Street. Improvements include rehabilitation, widening, pathway construction, ADA improvements, roadside hardware and utilities.



Phase	Fund	FFY22	FFY23	After2023
Design	SM	0	144,480	
Design	STP	0	1,455,520	
Right of Way	SM	0	379,260	
Right of Way	STP	0	3,820,740	
Utilities	SM	0	72,240	
Utilities	STP	0	727,760	
	Totals:	0	6,600,000	47,700,000

Program: Community Transportation Program

Primary Work: System Preservation PEB Score:

2013 Election District: 12 Chugiak/Gateway Criteria:

Borough/Census Area: Matanuska - Susitna Borough Functional Class: N/A

Municipal Planning Org. (MPO):





# Headquarters & Statewide Projects

The projects in this section are grouped alphabetically by place name then numerically by need ID number. If you have questions about projects in this section, please contact the

Planning Chief: Adam Moser Phone: (907) 465-8487 Email: adam.moser@alaska.gov

**Need ID: 6446** 

Title: Annual Planning Work Program

**Region:** Headquarters **Place Name:** Statewide

**Project Description:** State Transportation Improvement Program (STIP), State Transportation Plan, data collection and analysis, and management systems are Federally

required elements of this program.



Phase	Fund	FFY22	FFY23	After2023
Planning & Research	PLNG	8,560,553	8,708,362	
Planning & Research	SM	2,158,016	2,194,968	
Planning & Research	STP	0	0	
Planning & Research	URPL	180,100	180,100	
	Totals:	10,898,669	11,083,430	22,000,000

Program: Required programs and Preventive Maintenance

Primary Work: Planning PEB Score:

2013 Election District: 99 Statewide Criteria:

Borough/Census Area: Various Boroughs Functional Class: N/A

Municipal Planning Org. (MPO):





**Need ID: 6447** 

Title: Bridge and Tunnel Inventory, Inspection, Monitoring,

Preservation, Rehab and Replacement Program

**Region:** Headquarters **Place Name:** Statewide

**Project Description:** Inspection of all bridges and tunnels on public roads on a two-year cycle. The magnitude of structural deficiencies found during the inspection causes the subject bridge or tunnel to be eligible for preservation, rehabilitation or replacement with federal highway bridge program funding. Project also includes inspection of DOT-owned miscellaneous or ancillary structures on or adjacent to public roads, such as high tower structures, bridges less than 20' long and culverts with diameters greater than 10'.



Phase	Fund	FFY22	FFY23	After2023
Multi-Phase Activity	NHPP	3,183,950	3,183,950	
Multi-Phase Activity	SM	632,100	632,100	
Multi-Phase Activity	STP	3,813,950	3,813,950	
	Totals:	7,630,000	7,630,000	7,800,000

**Program:** Required programs and

Preventive Maintenance

Primary Work: Bridge Rehabilitation

2013 Election District: 99 Statewide

Borough/Census Area: Various Boroughs

Municipal Planning Org. non-MPO

(MPO):

Sponsor: DOT

PEB Score:

Criteria:





**Need ID:** 6448

Title: Urban Planning Program

**Region:** Headquarters **Place Name:** Statewide

**Project Description:** FHWA urban planning funds and 5303 urban transit funds for local government transportation planning and special studies including AMATS and FAST Planning. AMATS and FAST Planning Long Range Transportation Plans, UPWPs, and preparation of Transportation Improvement Programs are federally required elements of this program.



Phase	Fund	FFY22	FFY23	After2023
Planning & Research	3PF	407,845	304,565	
Planning & Research	URPL	4,516,552	3,372,817	
	Totals:	4,924,397	3,677,382	6,700,000

**Program:** Required programs and **Sponsor:** DOT

Preventive Maintenance

Primary Work: Planning PEB Score:

**2013 Election District:** 99 Statewide **Criteria:** 

Borough/Census Area: Various Boroughs Functional Class: N/A

Municipal Planning Org. non-MPO



**Need ID: 6449** 

Title: Statewide: Highway Safety Improvement Program

Safety Management Region: Headquarters Place Name: Statewide

**Project Description:** HSIP Management, studies, responses, and policy making on safety-related issues.



Phase	Fund	FFY22	FFY23	After2023
Other / Miscellaneous	SA	477,000	477,000	
Other / Miscellaneous	SM	53,000	53,000	
_	Totals:	530,000	530,000	1,060,000

Program: Required programs and

Preventive Maintenance

Primary Work: Planning

2013 Election District: 99 Statewide

Borough/Census Area: Various Boroughs

Municipal Planning Org. non-MPO

(MPO):

Sponsor: DOT

**PEB Score:** 

Criteria:

Functional Class: N/A



STIP

**Need ID:** 6450

Title: USGS Flood Frequency and Analysis

Region: Headquarters
Place Name: Statewide

**Project Description:** Cooperative effort with the US Geological Survey (approximately 50% cost share) to collect data on water levels. This data supports design of bridges and culverts primarily, but can also be used in design of road reconstruction and stormwater issues.



Phase	Fund	FFY22	FFY23	After2023
Other / Miscellaneous	NHPP	295,652	295,652	
Other / Miscellaneous	SM	58,696	58,696	
Other / Miscellaneous	STP	295,652	295,652	
-	Totals:	650,000	650,000	1,200,000

Program: Required programs and

Preventive Maintenance

Primary Work: Planning

2013 Election District: 99 Statewide

Borough/Census Area: Various Boroughs

Municipal Planning Org. non-MPO

(MPO):

Sponsor: DOT

PEB Score:

Criteria:






Need ID: 6451

Title: Statewide Research Program

Region: Headquarters
Place Name: Statewide

**Project Description:** Federally funded research projects are selected by the Statewide Research Board to improve the quality and efficiency of Alaska's Transportation network. Example: Improve pavement materials to reduce rutting due to studded tires. This also pays for dues to other research entities that that the State of Alaska is required to participate in.



Phase	Fund	FFY22	FFY23	After2023
Planning & Research	RES	2,055,832	2,096,948	
Planning & Research	SM	513,958	524,237	
	Totals:	2,569,790	2,621,185	5,190,975

**Program:** Required programs and **Sponsor:** DOT

Preventive Maintenance

Primary Work: Research PEB Score:

**2013 Election District**: 99 Statewide Criteria:

Borough/Census Area: Various Boroughs Functional Class: N/A

Municipal Planning Org. non-MPO



**Need ID:** 6452

Title: National Highway Institute Training

Region: Headquarters
Place Name: Statewide

**Project Description:** Technical training in engineering, planning, and administration related to federal highway

program and funding.



Phase	Fund	FFY22	FFY23	After2023
Other / Miscellaneous	GRANT	350,000	350,000	
Other / Miscellaneous	SM	0	0	
Other / Miscellaneous	STP	0	0	
	Totals:	350,000	350,000	700,000

Program: Required programs and

Preventive Maintenance

**Primary Work:** Training

2013 Election District: 99 Statewide

Borough/Census Area: Various Boroughs

Municipal Planning Org. non-MPO

(MPO):

Sponsor: DOT

**PEB Score:** 

Criteria:





Need ID: 6454

Title: Bridge Management System

Region: Headquarters
Place Name: Statewide

**Project Description:** Development and continued maintenance of a management system for addressing bridge deficiencies on public roads which includes periodic

updates to various bridge management reports.



Phase	Fund	FFY22	FFY23	After2023
Other / Miscellaneous	NHPP	227,425	227,425	
Other / Miscellaneous	SM	45,150	45,150	
Other / Miscellaneous	STP	227,425	227,425	
	Totals:	500,000	500,000	1,000,000

**Program:** Required programs and

Preventive Maintenance

Primary Work: Planning

2013 Election District: 99 Statewide

Borough/Census Area: Various Boroughs

Municipal Planning Org. non-MPO

(MPO):

Sponsor: DOT

PEB Score:

Criteria:





**Need ID: 6455** 

Title: Small Hydrologic Investigations

**Region:** Headquarters **Place Name:** Statewide

**Project Description:** Ad hoc response studies in various locations in cooperation with the US Geological Survey (approximately 50% cost share) and others (e.g., UAF, UAA, UAS & DNR-DGGS) to analyze hydrologic flood conditions. Also, the use of airborne survey technologies to track river ice accumulations during winter months.



Phase	Fund	FFY22	FFY23	After2023
Other / Miscellaneous	NHPP	90,972	90,972	
Other / Miscellaneous	SM	9,028	9,028	
	Totals:	100,000	100,000	200,000

Program: Required programs and

Preventive Maintenance

**Primary Work:** Planning

2013 Election District: 99 Statewide

Borough/Census Area: Various Boroughs

Municipal Planning Org. non-MPO

(MPO):

Sponsor: DOT

**PEB Score:** 

Criteria:



**Need ID: 6457** 

Title: Seismic Bridge Retrofit Program

Region: Headquarters
Place Name: Statewide

**Project Description:** Structural evaluation, examination and enhancements to bridges that are determined to be

insufficient in earthquake zones.



Phase	Fund	FFY22	FFY23	After2023
Multi-Phase Activity	NHPP	432,107	432,107	
Multi-Phase Activity	SM	85,785	85,785	
Multi-Phase Activity	STP	432,108	432,108	
	Totals:	950,000	950,000	1,900,000

Program: Required programs and

Preventive Maintenance

Primary Work: Bridge Rehabilitation

2013 Election District: 99 Statewide

Borough/Census Area: Various Boroughs

Municipal Planning Org. non-MPO

(MPO):

Sponsor: DOT

PEB Score:

Criteria:





**Need ID:** 6458

**Title:** Civil Rights Program **Region:** Headquarters **Place Name:** Statewide

**Project Description:** On the job training to provide training opportunities on construction jobs. Also, provides on-site construction review to assure compliance with Civil

Rights laws.



Phase	Fund	FFY22	FFY23	After2023
Other / Miscellaneous	DBE	170,000	170,000	
Other / Miscellaneous	OJT	70,000	70,000	
	Totals:	240,000	240,000	480,000

**Program:** Required programs and **Sponsor:** DOT

Preventive Maintenance

Primary Work: Training PEB Score:

2013 Election District: 99 Statewide Criteria:

Borough/Census Area: Various Boroughs Functional Class: N/A

Municipal Planning Org. non-MPO





**Need ID:** 12259

Title: Recreational Trails Program

**Region:** Headquarters **Place Name:** Statewide

**Project Description:** This program provides funding for various small recreational trail projects statewide. The

program is administered by ADNR.



Phase	Fund	FFY22	FFY23	After2023
Multi-Phase Activity	3PF	224,472	224,472	
Multi-Phase Activity	RTP	2,261,379	2,261,379	
	Totals:	2,485,851	2,485,851	4,971,702

**Program:** Transportation Alternatives

Program

**Primary Work:** Transportation Enhancements

2013 Election District: 99 Statewide

Borough/Census Area: Various Boroughs

Municipal Planning Org. non-MPO

(MPO):

Sponsor: DEPT. NATURAL

**RESOURCES** 

PEB Score:

Criteria:



Need ID: 12579

Title: Bridge Scour Monitoring and Retrofit Program

Region: Headquarters
Place Name: Statewide

Project Description: Description: Install monitoring and telemetry, perform activities required to meet the National Bridge Inspection Standards (NBIS) for scour, implement the DOT&PF Plan of Action (POA) for scour-critical bridges, coordinate with local agencies on NBIS compliance, and design and construct physical scour countermeasures at State bridges identified as scour critical National Bridge Inspection Standards



Phase	Fund	FFY22	FFY23	After2023
Multi-Phase Activity	NHPP	432,108	432,108	
Multi-Phase Activity	SM	85,784	85,784	
Multi-Phase Activity	STP	432,108	432,108	
	Totals:	950,000	950,000	1,900,000

Program: Required programs and

Preventive Maintenance

Primary Work: System Preservation

2013 Election District: 99 Statewide

Borough/Census Area: Various Boroughs

Municipal Planning Org. non-MPO

(MPO):

Sponsor: ADOT&PF

PEB Score:

Criteria:





**Need ID: 12979** 

Title: Highway Fuel Tax Evasion

Region: Headquarters
Place Name: Statewide

**Project Description:** Continuing program to enforce the collection of motor fuel taxes in compliance with federal

law.



Phase	Fund	FFY22	FFY23	After2023
Other / Miscellaneous	STP	100,000	100,000	
	Totals:	100,000	100,000	200,000

Program: Required programs and Sponsor: DEPT. REVENUE

Preventive Maintenance

Primary Work: Planning PEB Score:

2013 Election District: 99 Statewide Criteria:

Borough/Census Area: Various Boroughs Functional Class: N/A

Municipal Planning Org. non-MPO





**Need ID: 13239** 

Title: Culvert Repair or Replace Project

**Region:** Headquarters **Place Name:** Statewide

**Project Description:** Repair or replacement of culverts that are barriers to safe fish passage. This annual project will identify culverts that are partial or full barriers to fish passage and take the appropriate corrective action.



Phase	Fund	FFY22	FFY23	After2023
Multi-Phase Activity	SM	90,300	0	
Multi-Phase Activity	STP	909,700	0	
	Totals:	1,000,000	0	0

**Program:** Required programs and **Sponsor:** ADOT/PF

Preventive Maintenance

Primary Work: System Preservation PEB Score:

2013 Election District: 99 Statewide Criteria:

Borough/Census Area: Various Boroughs Functional Class: N/A

Municipal Planning Org. non-MPO

(MPO):




Need ID: 18330

Title: Strategic Highway Safety Plan

Region: Headquarters
Place Name: Statewide

Project Description: This project supports the Strategic Highway Safety Plan (SHSP). The goal of the plan is to reduce fatalities and major injuries by one third over the next 10 years. Scope of work includes: revisions as needed to comply with FAST Act requirements and other department priorities; membership and leadership meetings to assess strategies and actions; evaluation methods to track performance; and, collaboration with Highway Safety Improvement Plan (HSIP) and the Alaska Highway Safety Office (AHSO) staff to align projects with goals of SHSP.



Phase	Fund	FFY22	FFY23	After2023
Other / Miscellaneous	S148	100,000	100,000	
	Totals:	100,000	100,000	100,000

**Program:** Required programs and

Preventive Maintenance

Primary Work: Safety

2013 Election District: 99 Statewide

Borough/Census Area: Various Boroughs

Municipal Planning Org. non-MPO

(MPO):

Sponsor: DOT&PF

PEB Score:

Criteria:



**Need ID:** 18791

Title: Statewide Congestion and Mitigation Air Quality

**Region:** Headquarters **Place Name:** Statewide

**Project Description:** The Department will work with DEC and appropriate local authorities to develop suballocations. Provide CMAQ funds to address nonattainment and maintenance measures in the Air Quality Statewide Improvement Program.



Phase	Fund	FFY22	FFY23	After2023
Other / Miscellaneous	CMAQ-F	482,100	482,100	
Other / Miscellaneous	CMAQ-M	2,729,100	2,729,100	
Other / Miscellaneous	SM	318,800	318,800	
	Totals:	3,530,000	3,530,000	7,060,000

Program: Required programs and

Preventive Maintenance

Primary Work: Congestion

2013 Election District: 99 Statewide

Borough/Census Area: Various Boroughs

Municipal Planning Org. non-MPO

(MPO):

**Sponsor:** AK Dept. of Environmental

Conservation

PEB Score: 999

Criteria: Remote and Trails





**Need ID:** 19119

Title: Enhanced Mobility for Seniors and Individuals With

Disabilities

**Region:** Headquarters **Place Name:** Statewide

**Project Description:** FTA Section 5310 monies to be used for the purchase of rides and vehicles for eligible clients and agencies throughout rural and small urban Alaska.



Phase	Fund	FFY22	FFY23	After2023
Other / Miscellaneous	3PF	116,000	124,000	
Other / Miscellaneous	5310	290,000	310,000	
Other / Miscellaneous	STP	318,400	318,400	
	Totals:	724,400	752,400	752,400

Program: Required programs and

Preventive Maintenance

Primary Work: Transit

2013 Election District: 99 Statewide

Borough/Census Area: Various Boroughs

Municipal Planning Org. non-MPO

(MPO):

Sponsor: DOT&PF

PEB Score:

Criteria: Transit





**Need ID:** 19120

Title: Rural Transit and Rural Transit Assistance Program

**Region:** Headquarters **Place Name:** Statewide

**Project Description:** FTA Sections 5311, 5311(b)(3), and 5340 Monies available for administrative, operating, capital and training expenses for eligible rural public transit systems. Projects are determined through a competitive grant application process.



Phase	Fund	FFY22	FFY23	After2023
Other / Miscellaneous	3PF	4,256,488	4,256,488	
Other / Miscellaneous	5311	10,006,744	10,006,744	
Other / Miscellaneous	SM	300,000	300,000	
	Totals:	14,563,232	14,563,232	14,263,232

Program: Required programs and

Preventive Maintenance

Primary Work: Transit

2013 Election District: 99 Statewide

Borough/Census Area: Various Boroughs

Municipal Planning Org. non-MPO

(MPO):

Sponsor: DOT&PF

**PEB Score:** 

Criteria: Transit





**Need ID:** 19217

Title: Highway Safety Improvement Program (HSIP)

**Region:** Headquarters **Place Name:** Statewide

Project Description: Evaluation, design, and construction

of projects to address safety concerns statewide.



Phase	Fund	FFY22	FFY23	After2023
Multi-Phase Activity	AC	0	0	
Multi-Phase Activity	ACC	0	0	
Multi-Phase Activity	RHE	3,600,000	1,220,000	
Multi-Phase Activity	S148	26,960,000	26,960,000	
Multi-Phase Activity	SA	40,623,176	45,371,468	
Multi-Phase Activity	SM	4,376,824	4,628,532	
	Totals:	75,560,000	78,180,000	118,480,000

Program: Required programs and

Preventive Maintenance

Primary Work: Safety

2013 Election District: 99 Statewide

**Borough/Census Area:** Various Boroughs

Municipal Planning Org. non-MPO

(MPO):

**Sponsor:** ADOT/PF

PEB Score:

Criteria:





**Need ID:** 19634

**Title:** Track Rehabilitation **Region:** Headquarters **Place Name:** Statewide

**Project Description:** Alaska Railroad track rehabilitation outside the AMATS and FAST areas including shoulder widening, siding program, drainage, State of Good Repair and improvement projects related to track infrastructure.



Phase	Fund	FFY22	FFY23	After2023
Multi-Phase Activity	3PF	80,000	5,520,000	
Multi-Phase Activity	5307RR	0	1,000,000	
Multi-Phase Activity	5324	4,202,000	0	
Multi-Phase Activity	5337GR	310,000	20,000,000	
	Totals:	4,592,000	26,520,000	12,500,000

Program:Required programs and Preventive MaintenanceSponsor:Alaska RailroadPrimary Work:RailroadPEB Score:2013 Election District:99 StatewideCriteria:Borough/Census Area:Various BoroughsFunctional Class:N/AMunicipal Planning Org. (MPO):non-MPO



Need ID: 19635

**Title:** Bridge Rehabilitation **Region:** Headquarters **Place Name:** Statewide

**Project Description:** Bridge engineering, preventive maintenance, rehabilitation, replacements, and other

bridge improvements rail belt wide.



Phase	Fund	FFY22	FFY23	After2023
Multi-Phase Activity	3PF	6,000,000	2,075,000	
Multi-Phase Activity	5307RR	0	0	
Multi-Phase Activity	5337GR	39,400,000	8,300,000	
Multi-Phase Activity	GRANT	0	0	
-	Totals:	45,400,000	10,375,000	15,000,000

Program: Required programs and Sponsor: Alaska Railroad

Preventive Maintenance

Primary Work: Railroad PEB Score:

**2013 Election District**: 99 Statewide **Criteria**:

Borough/Census Area: Various Boroughs Functional Class: N/A

Municipal Planning Org. non-MPO

(MPO):



**Need ID: 19658** 

**Title:** Statewide Preventive Maintenance

Region: Headquarters
Place Name: Statewide

**Project Description:** This project partially funds statewide operating and maintenance costs related to passenger transit services. Additionally, includes passenger vehicle railcars and locomotives capital rehabilitation to extend functionality and serviceability of the asset.



Phase	Fund	FFY22	FFY23	After2023
Multi-Phase Activity	3PF	100,000	4,087,500	
Multi-Phase Activity	5307RR	550,000	15,300,000	
Multi-Phase Activity	5337GR	400,000	1,050,000	
	Totals:	1,050,000	20,437,500	16,750,000

Program: Required programs and

Preventive Maintenance

Primary Work: Railroad

2013 Election District: 99 Statewide

Borough/Census Area: Various Boroughs

Municipal Planning Org. non-MPO

(MPO):

Sponsor: Alaska Railroad

PEB Score:

Criteria: Transit



**Need ID: 19664** 

**Title:** Positive Train Control **Region:** Headquarters **Place Name:** Statewide

**Project Description:** Funds provide continuing development of a multi-phased program to design, develop, and implement a communication-based train

control system.



Phase	Fund	FFY22	FFY23	After2023
Multi-Phase Activity	3PF	12,500	25,000	
Multi-Phase Activity	5307RR	13,275,000	50,000	
Multi-Phase Activity	5337GR	50,000	50,000	
	Totals:	13,337,500	125,000	125,000

Program: Required programs and

Preventive Maintenance

Primary Work: Railroad

2013 Election District: 99 Statewide

Borough/Census Area: Various Boroughs

Municipal Planning Org. non-MPO

(MPO):

Sponsor: Alaska Railroad

PEB Score:

Criteria: Transit



**Need ID: 19666** 

Title: Bond Principal Int Costs

Region: Headquarters
Place Name: Statewide

**Project Description:** These funds are for payment of the portion of the net Grant Receipt Revenue Bond debt services issued for ARRC Capital Improvements. Bonds were issued in 2007 and 2015. Capital Improvement Projects include track rehabilitation, positive train control, passenger rolling stock, Anchorage car shop design and Moody Tunnel.



Phase	Fund	FFY22	FFY23	After2023
Multi-Phase Activity	3PF	3,600,000	0	
Multi-Phase Activity	5307RR	200,000	0	
Multi-Phase Activity	5337GR	14,200,000	0	
	Totals:	18,000,000	0	0

Program: Required programs and

Preventive Maintenance

Primary Work: Railroad

2013 Election District: 99 Statewide

Borough/Census Area: Various Boroughs

Municipal Planning Org. non-MPO

(MPO):

Sponsor: Alaska Railroad

PEB Score:

Criteria: Transit



Need ID: 20294

Title: Air Quality Public Education

Region: Headquarters
Place Name: Statewide

**Project Description:** The statewide air quality public education project will focus on a number of air quality issues of concern to Alaska including, but not limited to: air pollution health/environmental impacts and ways local citizens can mitigate air pollution from sources like motor vehicles, unpaved roads, diesel engines/heavy duty vehicles, wood smoke, residential heating, etc. There may also be a focus on transportation alternatives that can assist in improving air quality (pedestrian, bike, transit, car/van pool).



Phase	Fund	FFY22	FFY23	After2023
Other / Miscellaneous	CMAQ-M	181,940	181,940	
Other / Miscellaneous	SM	18,060	18,060	
	Totals:	200,000	200,000	400,000

Program: Required programs and

Preventive Maintenance

**Primary Work:** Planning

Borough/Census Area: Various Boroughs

2013 Election District: 99 Statewide

\_\_\_\_

Municipal Planning Org. non-MPO

(MPO):



PEB Score: 199
Criteria:



**Need ID: 20854** 

**Title:** Passenger Equipment **Region:** Headquarters **Place Name:** Statewide

**Project Description:** Passenger equipment rehabilitation and the installation, replacement, repair or upgrade of

appurtenances.



Phase	Fund	FFY22	FFY23	After2023
Multi-Phase Activity	3PF	705,000	620,000	
Multi-Phase Activity	5307RR	4,775,000	0	
Multi-Phase Activity	5337GR	2,820,000	2,500,000	
	Totals:	8,300,000	3,120,000	2,500,000

**Program:** Required programs and

Preventive Maintenance

Primary Work: Railroad

2013 Election District: 99 Statewide

Borough/Census Area: Various Boroughs

Municipal Planning Org. non-MPO

(MPO):

Sponsor: Alaska Railroad

PEB Score:

Criteria: Transit





Need ID: 21314

Title: Transit Security Associated Transit Improvements

(Transit Enhancement)
Region: Headquarters
Place Name: Statewide

**Project Description:** Purchase and install surveillance equipment system-wide, and other security expenses as appropriate. Transit enhancement projects system-wide such as rest rooms, wheel chair lifts, intuitive signage, and other enhancements as may be identified.



Phase	Fund	FFY22	FFY23	After2023
Multi-Phase Activity	3PF	2,500	5,000	
Multi-Phase Activity	5307RR	10,000	10,000	
Multi-Phase Activity	5337GR	0	10,000	
	Totals:	12,500	25,000	75,000

Program: Required programs and

Preventive Maintenance

Primary Work: Railroad

2013 Election District: 99 Statewide

Borough/Census Area: Various Boroughs

Municipal Planning Org. non-MPO

(MPO):

Sponsor: Alaska Railroad

PEB Score:

Criteria:





Need ID: 25836

Title: AASHTO Technical Programs Support

Region: Headquarters
Place Name: Statewide

**Project Description:** American Association of State Highway and Transportation Officials (AASHTO) offers several technical service programs on a voluntary membership basis. This project will support annual ADOT&PF's federally eligible technical service program memberships as selected by the Commissioner.



Phase	Fund	FFY22	FFY23	After2023
Planning & Research	RES	220,000	220,000	
_	Totals:	220,000	220,000	460,000

Program: Required programs and

Preventive Maintenance

Primary Work: Planning

2013 Election District: 99 Statewide

Borough/Census Area: Various Boroughs

Municipal Planning Org. non-MPO

(MPO):

Sponsor:

PEB Score:

Criteria:



Need ID: 26168

Title: Air Quality Mobile Source Modeling

**Region:** Headquarters **Place Name:** Statewide

Project Description: Continue development and enhancement of the statewide framework for MOVES modeling in Alaska to ensure consistent development, application, and approval of modeling workflows (e.g., input data collection and processing, model setup and execution requirements, post-processing of outputs, etc.) in all regional mobile source inventory applications envisioned within the state. These regional applications include SIP emissions/emission budgets and transportation conformity emission inventories, NEI (National Emission Inventory) submittals to EPA that consist of both planning and episodic modeling inventories, throughout the state. Continue the support of the EPA requirement to use MOVES for local communities and state, and continue to evaluate MOVES versions to ensure unique aspects of Alaska conditions are addressed.



Phase	Fund	FFY22	FFY23	After2023
Other / Miscellaneous	CMAQ-F	181,940	181,940	
Other / Miscellaneous	SM	18,060	18,060	
	Totals:	200,000	200,000	400,000

Program:	Required programs and Preventive Maintenance	Sponsor:	
Primary Work:	Planning	PEB Score:	
2013 Election District:	99 Statewide	Criteria:	
Borough/Census Area:	Various Boroughs	Functional Class:	N/A
Municipal Planning Org. (MPO):	not identified		



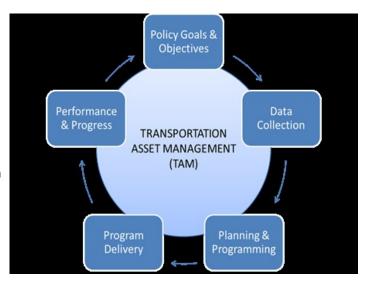


Need ID: 26269

Title: Transportation Asset Management Program

**Region:** Headquarters **Place Name:** Statewide

Project Description: Develop Asset Management program for ADOTPF assets containing an inventory of specific assets, their condition, performance targets and a plan of how to achieve these targets in a cost effective and efficient manner through a mix of investments. Advance an Asset Management Improvement Strategy that will examine ADOTPF's proficiency and maturity in Asset Management practices, identify strengths and weaknesses, look at methodologies and practices, and set goals and objectives for continuous improvement.



Phase	Fund	FFY22	FFY23	After2023
Other / Miscellaneous	NHPP	1,819,400	1,819,400	
Other / Miscellaneous	SM	180,600	180,600	
	Totals:	2,000,000	2,000,000	4,000,000

Program: Required programs and Preventive Maintenance

Primary Work: Planning PEB Score:

2013 Election District: 99 Statewide Criteria:

Borough/Census Area: Various Boroughs Functional Class: N/A

Municipal Planning Org. (MPO):



**Need ID: 26469** 

Title: Road Weather Information System (RWIS)

Region: Headquarters
Place Name: Statewide

**Project Description:** RWIS is a network of 70+ environmental sensor stations (ESS) strategically located on major arterials. This project funds the ongoing maintenance and operations of the network and sites, towers, cabinets, and atmospheric and pavement sensor replacements. This also funds monthly utilities and web application development and upgrades to support the large customer base.



Phase	Fund	FFY22	FFY23	After2023
Multi-Phase Activity	NHPP	727,440	727,440	
Multi-Phase Activity	SM	72,560	72,560	
_	Totals:	800,000	800,000	1,600,000

**Program:** Required programs and Sponsor:

Preventive Maintenance

Primary Work: ITS PEB Score:

2013 Election District: 99 Statewide Criteria:

Borough/Census Area: Various Boroughs Functional Class: N/A

Municipal Planning Org. non-MPO

(MPO):



**Need ID: 26470** 

Title: 511 Phone and Web Maintenance & Operations

Region: Headquarters
Place Name: Statewide

**Project Description:** This project will fund the maintenance and operations of the 511 Traveler Information System website, 5-1-1 telephone, AMHS arrival and schedules phone system, and internal 511 reporting system. This includes funding the 511 Management Center, 24/7 technical support, ongoing M&O activities, and disseminating information to the public via SMS text and email.



Phase	Fund	FFY22	FFY23	After2023
Multi-Phase Activity	NHPP	785,071	785,071	
Multi-Phase Activity	SM	77,929	77,929	
_	Totals:	863,000	863,000	3,452,000

Program: Required programs and Preventive Maintenance

Primary Work: ITS PEB Score:

2013 Election District: 99 Statewide Criteria:

Borough/Census Area: Various Boroughs Functional Class: N/A

Municipal Planning Org. (MPO):



Need ID: 26471

**Title:** Highway Performance Monitoring System (HPMS)

Reporting

**Region:** Headquarters **Place Name:** Statewide

Project Description: This project supports the Highway Performance Monitoring System (HPMS) integration application used to meet annual FHWA HPMS submittal requirements. Scope of work includes: customization, configuration and integration with department applications; ongoing operations and maintenance; updates to ensure compliance with HPMS Federal software changes, federal requirements for performance measures; and technical support.



Sponsor:

**PEB Score:** 

Phase	Fund	FFY22	FFY23	After2023
Other / Miscellaneous	NHPP	136,455	136,455	
Other / Miscellaneous	SM	13,545	13,545	
	Totals:	150,000	150,000	150,000

Program: Required programs and

Preventive Maintenance

Primary Work: ITS

2013 Election District: 99 Statewide Criteria:

Borough/Census Area: Various Boroughs Functional Class: N/A

Municipal Planning Org. non-MPO

(MPO):



Need ID: 27269

Title: Geographic Information System Development

Region: Headquarters
Place Name: Statewide

Project Description: This project supports the Geographic Information System (GIS) development for Department decisions involving resource allocation, project selection, and results based budgeting. The project will directly support the Highway Performance Monitoring System, Traffic Data System, Crash Data System, and Transportation Asset Management Information System. Project activities include: GIS design and development, hardware and software acquisition, application design and development, and web-based services.



Phase	Fund	FFY22	FFY23	After2023
Other / Miscellaneous	SM	22,575	22,575	
Other / Miscellaneous	STP	227,425	227,425	
	Totals:	250,000	250,000	1,000,000

Program: Required programs and

Preventive Maintenance

Primary Work: ITS

2013 Election District: 99 Statewide

Borough/Census Area: Various Boroughs

Municipal Planning Org. not identified

(MPO):

Sponsor: DOT&PF

PEB Score:

Criteria:



Need ID: 27270

Title: Roadway Data Collection

Region: Headquarters
Place Name: Statewide

**Project Description:** This project supports the collection and processing of road centerlines, roadway inventory features, and roadway attributes. Project activities include: data collection planning, data collection, data processing, data quality assurance, and acquisition of data storage hardware and software. The resulting data will directly support: the Highway Performance Monitoring System, the Traffic Data System, the Crash Data System, and the Maintenance Management System.



Phase	Fund	FFY22	FFY23	After2023
Other / Miscellaneous	SM	130,032	130,032	
Other / Miscellaneous	STP	1,091,640	1,091,640	
	Totals:	1,221,672	1,221,672	2,000,000

Program: Required programs and Sponsor: DOT&PF

Preventive Maintenance

Primary Work: ITS PEB Score:

**2013 Election District**: 99 Statewide Criteria:

Borough/Census Area: Various Boroughs Functional Class: N/A

Municipal Planning Org. not identified

(MPO):



**Need ID:** 27689

Title: Alaska CARE - Crash Data Analysis & Reporting

System

**Region:** Headquarters **Place Name:** Statewide

Project Description: This project supports the Alaska CARE used to analyze and report crash data for Strategic Highway Safety Plan (SHSP), the Alaska Highway Safety Performance Plan and the Highway Safety Improvement Program (HSIP) and the FAST Act performance measures requirements. Scope of work includes: support maintenance and operations; support GIS linear referenced network; revisions as needed to support crash locations and mapping needs; support IT hardware and software; and will support system integration with other department applications in order to meet reporting requirements.



Phase	Fund	FFY22	FFY23	After2023
Other / Miscellaneous	NHPP	68,228	54,582	
Other / Miscellaneous	SM	6,772	5,418	
_	Totals:	75,000	60,000	0

Program:	Required programs and Preventive Maintenance	Sponsor:	
Primary Work:	Planning	PEB Score:	
2013 Election District:	99 Statewide	Criteria:	
Borough/Census Area:	Various Boroughs	Functional Class:	N/A
Municipal Planning Org. (MPO):	non-MPO	_	





Need ID: 27690

Title: Traffic Data Management and Reporting System

Region: Headquarters
Place Name: Statewide

**Project Description:** This project will fund maintenance and operations of the current traffic data system, C2 Cloud. Scope of work includes: integration with the GIS linear referenced network; system upgrades (hardware & software); ongoing operational support and data migration; training; technical support; and system integration with with other department applications in order to meet federal reporting requirements.



Phase	Fund	FFY22	FFY23	After2023
Other / Miscellaneous	NHPP	113,713	195,586	
Other / Miscellaneous	SM	11,287	19,415	
	Totals:	125,000	215,001	215,000

Program: Required programs and Sponsor:

Preventive Maintenance

Primary Work: ITS PEB Score:

2013 Election District: 99 Statewide Criteria:

Borough/Census Area: Various Boroughs Functional Class: N/A

Municipal Planning Org. non-MPO

(MPO):



**Need ID: 27969** 

**Title:** Bus and Bus Facilities **Region:** Headquarters **Place Name:** Statewide

**Project Description:** FTA Section 5339 formula monies available for capital expenses for eligible rural and small urban public transit systems. Projects are determined through a statewide competitive grant application process.



Phase	Fund	FFY22	FFY23	After2023
Multi-Phase Activity	3PF	918,750	918,750	
Multi-Phase Activity	5339	3,675,000	3,675,000	
	Totals:	4,593,750	4,593,750	4,593,750

Program: Required programs and Sponsor:

Preventive Maintenance

Primary Work: Transit PEB Score:

2013 Election District: 99 Statewide Criteria:

Borough/Census Area: Various Boroughs Functional Class: N/A

Municipal Planning Org. not identified

(MPO):



**Need ID:** 28309

Title: IWAYS Architecture Update

Region: Headquarters
Place Name: Statewide

Project Description: This project will fund reviewing and updating necessary sections of the Alaska Iways Architecture. The update is required to ensure that ADOT&PF continues to meet and conform to the National ITS requirements. The existing Alaska Iways Architecture, last updated in 2008, will be reviewed and updated using consulting services to ensure ADOT&PF is using the latest ITS Architecture framework, and incorporating the updated processes and flows in the revised National ITS Architecture. This update will also ensure ADOT&PF is complying with the current systems engineering requirements and corresponding ITS Systems Engineering Checklist.



Phase	Fund	FFY22	FFY23	After2023
Other / Miscellaneous	SM	2,258	0	
Other / Miscellaneous	STP	22,742	0	
	Totals:	25,000	0	0

Program:	Required programs and Preventive Maintenance	Sponsor:	
Primary Work:	ITS	PEB Score:	
2013 Election District:	99 Statewide	Criteria:	
Borough/Census Area:	Various Boroughs	Functional Class:	N/A
Municipal Planning Org. (MPO):	not identified	_	



Need ID: 28310

Title: 511 Phone and Web Enhancements

**Region:** Headquarters **Place Name:** Statewide

**Project Description:** This project will fund planned and unplanned enhancements and system integration for the 511 phone, public website, entry tool system and Apps. Planned enhancements include: real-time traffic speed reporting, real-time information from external sensors and additional cameras as they become available. This project will fund purchasing the GPS components for portable message boards necessary to integrate signs with the 511 map.



Phase	Fund	FFY22	FFY23	After2023
Other / Miscellaneous	NHPP	68,228	90,970	
Other / Miscellaneous	SM	6,772	9,030	
_	Totals:	75,000	100,000	200,000

Program: Required programs and

Preventive Maintenance

Primary Work: ITS

2013 Election District: 99 Statewide

Borough/Census Area: Various Boroughs

Municipal Planning Org. not identified

(MPO):

Sponsor:

PEB Score:

Criteria:



Need ID: 28311

Title: Traveler Information Systems Marketing

Region: Headquarters
Place Name: Statewide

**Project Description:** This project will fund marketing Alaska?s road weather information systems, the 511 phone, website, smartphone apps, and social media utilities. This will also include public outreach and education, training, marketing materials, media kits and consultant services.



Phase	Fund	FFY22	FFY23	After2023
Other / Miscellaneous	SM	2,257	2,257	
Other / Miscellaneous	STP	22,743	22,743	
	Totals:	25,000	25,000	25,000

**Program:** Required programs and

Preventive Maintenance

Primary Work: ITS

2013 Election District: 99 Statewide

Borough/Census Area: Various Boroughs

Municipal Planning Org. not identified

(MPO):

Sponsor:

PEB Score:

Criteria:



**Need ID: 28809** 

Title: Statewide Highway Data Equipment Acquisition and

Installation

**Region:** Headquarters **Place Name:** Statewide

**Project Description:** This project will fund the permanent and short-term count equipment necessary to the State's motorized and non-motorized traffic monitoring program. Scope of work includes design and installation; purchase of equipment such as counters, cameras, computers, and software; and, IT needs for data collection, communications, and software.



Phase	Fund	FFY22	FFY23	After2023
Multi-Phase Activity	NHPP	318,395	318,395	
Multi-Phase Activity	SM	31,605	31,605	
	Totals:	350,000	350,000	350,000

Program: Required programs and Preventive Maintenance

Primary Work: ITS PEB Score:

2013 Election District: 99 Statewide Criteria:

Borough/Census Area: Various Boroughs Functional Class: N/A

Municipal Planning Org. (MPO):





Need ID: 29429

Title: Alaska Historic Roads Eligibility Planning

**Region:** Headquarters **Place Name:** Statewide

Project Description: Fund National Register of Historic Places eligibility determinations for selected roads for advance planning purposes and develop management plans for eligible historic roads. The project tiers off efforts accomplished under the Programmatic Agreement regarding Alaska's Highway System Roads Affected by the Federal-Aid Highway Program (Alaska Road PA), which developed a historic overview of Alaska?s roads and a methodology for evaluating their National Register eligibility. The project would apply that methodology to selected roads and the historic road management plans will recommend practices consistent with the needs of transportation and historic preservation.



Phase	Fund	FFY22	FFY23	After2023
Other / Miscellaneous	SM	0	0	
Other / Miscellaneous	STP	0	0	
	Totals:	0	0	0

Program:	Required programs and Preventive Maintenance	Sponsor:	
Primary Work:	Planning	PEB Score:	
2013 Election District:	99 Statewide	Criteria:	
Borough/Census Area:	Various Boroughs	Functional Class:	N/A
Municipal Planning Org. (MPO):	not identified	_	





Need ID: 29609

Title: RWIS Air Quality Sensor Operations & Maintenance

**Region:** Headquarters **Place Name:** Fairbanks

Project Description: This project provides for air quality data analysis, program management, sensor calibration, maintenance checks, troubleshooting, travel, and repair of air quality sensors collocated at five Fairbanks Road Weather Information Station Environmental Sensor Stations through a Reimbursable Services Agreement between the Department of Transportation & Public Facilities and the Department of Environmental Conservation. The project also provides for training, consumable supplies, and repair parts.



Phase	Fund	FFY22	FFY23	After2023
Multi-Phase Activity	SM	9,030	9,030	
Multi-Phase Activity	STP	90,970	90,970	
	Totals:	100,000	100,000	100,000

Program: Required programs and

Preventive Maintenance

Primary Work: ITS

2013 Election District: 60 Fairbanks Areawide

Borough/Census Area: Fairbanks North Star Borough

Municipal Planning Org. FAST

(MPO):

Sponsor:

**PEB Score:** 

Criteria:





Need ID: 29675

Title: OHA AHRS/IBS Development

Region: Headquarters Place Name: Various

Project Description: Development and maintenance of the Office of History and Archaeology (OHA) online database for cultural resource management known as the Alaska Heritage Resources Survey/Integrated Business System (AHRS/IBS). The AHRS is a restricted inventory of all reported prehistoric, archaeological, and historic sites within the State of Alaska. The database provides DOT&PF with easy on-line access to known cultural resource information. Work will include database programming and data entry and management.



Sponsor:

Phase	Fund	FFY22	FFY23	After2023
Multi-Phase Activity	SM	23,930	23,930	
Multi-Phase Activity	STP	241,070	241,070	
	Totals:	265,000	265,000	265,000

Program: Required programs and

Preventive Maintenance







**Need ID: 29910** 

Title: Weigh-In-Motion Maintenance & Operations

**Region:** Headquarters **Place Name:** Statewide

Project Description: Maintain, operate and enhance the

current network of weigh-in-motion equipment, communications, software, databases, and data

(MPO):

visualization and reporting tools.



Phase	Fund	FFY22	FFY23	After2023
Design	NHPP	0	0	
Design	SM	0	0	
Construction	NHPP	0	0	
Construction	SM	0	0	
Other / Miscellaneous	NHPP	454,850	454,850	
Other / Miscellaneous	SM	45,150	45,150	
	Totals:	500,000	500,000	500,000

Program: Required programs and Preventive Maintenance

Primary Work: ITS

PEB Score: Primary Work: 99 Statewide

Borough/Census Area: Various Boroughs

Functional Class: N/A

Municipal Planning Org. non-MPO





**Need ID: 30269** 

Title: Cultural Resources Liaison

**Region:** Headquarters **Place Name:** Statewide

Project Description: Streamline project delivery by funding Federal and State resource agency liaison positions dedicated to working on Alaska Department of Transportation and Public Facilities (DOT&PF) projects. This project will fund a Cultural Resources Liaison between DOT&PF and the Department of Natural Resources, Alaska Division of Parks and Outdoor Recreation/Office of History and Archaeology (OHA) to improve and more efficiently streamline the review process of projects through Section 106 of the National Historic Preservation Act of 1966, as amended (36 CFR 800 Protection of Historic Properties)



Phase	Fund	FFY22	FFY23	After2023
Other / Miscellaneous	SM	15,351	15,351	
Other / Miscellaneous	STP	154,649	154,649	
	Totals:	170,000	170,000	170,000

Program:	Required programs and Preventive Maintenance	Sponsor:	
Primary Work:	Planning	PEB Score:	
2013 Election District:	99 Statewide	Criteria:	
Borough/Census Area:	Various Boroughs	Functional Class:	N/A
Municipal Planning Org. (MPO):	non-MPO		





Need ID: 30398

Title: Electronic Environmental Compliance System

**Region:** Headquarters **Place Name:** Statewide

Project Description: Develop and deploy a software solution to accommodate environmental document development and compliance oversight for all NEPA approvals, environmental permits, conditions and commitments for DOT&PF constructed projects, from preconstruction through construction completion, as required by federal and state laws and regulations. This software solution will support environmental document development, approval, permitting, inspection and reporting compliance workflows for DOT&PF preconstruction and construction staff and contract partners.



Phase	Fund	FFY22	FFY23	After2023
Other / Miscellaneous	SM	0	0	
Other / Miscellaneous	STP	0	0	
_	Totals:	0	0	0

Program: Required programs and Preventive Maintenance

Primary Work: Planning PEB Score: Planning PEB Score: 99 Statewide Criteria: Various Boroughs Functional Class: N/A

Municipal Planning Org. (MPO):



Need ID: 30689

**Title:** Statewide Transportation Alternatives Program

(TAP)

**Region:** Headquarters **Place Name:** Statewide

Project Description: The FAST Act eliminates the MAP-21 Transportation Alternatives Program (TAP) and replaces it with a set-aside of Surface Transportation Block Grant (STBG) program funding for transportation alternatives (TA). These set-aside funds include all projects and activities that were previously eligible under TAP, encompassing a variety of smaller-scale transportation projects such as pedestrian and bicycle facilities, recreational trails, safe routes to school projects, community improvements such as historic preservation and vegetation management, and environmental mitigation related to stormwater and habitat connectivity. All TA projects to be funded through a competitive process.



Phase	Fund	FFY22	FFY23	After2023
Multi-Phase Activity	3PF	45,150	45,150	
Multi-Phase Activity	TAP	454,850	454,850	
	Totals:	500,000	500,000	10,498,782

Program:	Transportation Alternatives Program	Sponsor:	
Primary Work:	Transportation Enhancements	PEB Score:	
2013 Election District:	99 Statewide	Criteria:	
Borough/Census Area:	Various Boroughs	Functional Class:	N/A
Municipal Planning Org. (MPO):	not identified		





Need ID: 31089

**Title:** Locomotive Equipment **Region:** Headquarters **Place Name:** Various

Project Description: Locomotive equipment rehabilitation.



Phase	Fund	FFY22	FFY23	After2023
Multi-Phase Activity	3PF	30,000	80,000	
Multi-Phase Activity	5307RR	0	0	
Multi-Phase Activity	5337GR	120,000	310,000	
	Totals:	150,000	390,000	500,000

**Program:** Required programs and **Sponsor:** 

Preventive Maintenance

Primary Work: Railroad PEB Score:

**2013 Election District**: 99 Statewide Criteria:

Borough/Census Area: Various Boroughs Functional Class: N/A

Municipal Planning Org. not identified



**Need ID:** 31090

Title: Transit Asset Management

Region: Headquarters Place Name: Various

Project Description: Transit asset management program

development and improvements.



Phase	Fund	FFY22	FFY23	After2023
Multi-Phase Activity	3PF	12,500	175,000	
Multi-Phase Activity	5307RR	0	0	
Multi-Phase Activity	5337GR	50,000	700,000	
	Totals:	62,500	875,000	1,500,000

Program: Required programs and Sponsor:

Preventive Maintenance

Primary Work: Railroad PEB Score:

**2013 Election District**: 99 Statewide Criteria:

Borough/Census Area: Various Boroughs Functional Class: N/A

Municipal Planning Org. non-MPO





Need ID: 31091

Title: Radio and Communication System

**Region:** Headquarters **Place Name:** Various

**Project Description:** Replace, upgrade or improve radio and communication locations, systems or components.



Phase	Fund	FFY22	FFY23	After2023
Multi-Phase Activity	3PF	25,400	100,000	
Multi-Phase Activity	5307RR	0	0	
Multi-Phase Activity	5337GR	101,600	400,000	
	Totals:	127,000	500,000	500,000

Program: Required programs and

Preventive Maintenance

Primary Work: Railroad

2013 Election District: 99 Statewide

**Borough/Census Area:** Various Boroughs

Municipal Planning Org. non-MPO

(MPO):

Sponsor:

**PEB Score:** 

Criteria:

Functional Class: N/A



STIP

**Need ID: 31470** 

Title: Connected - Autonomous Vehicle Planning

**Region:** Headquarters **Place Name:** Various

Project Description: Planning and development for

autonomous and connected vechicles.



Phase	Fund	FFY22	FFY23	After2023
Other / Miscellaneous	SM	2,258	2,258	
Other / Miscellaneous	STP	22,743	22,743	
	Totals:	25,001	25,001	25,000

**Program:** Required programs and Sponsor:

Preventive Maintenance

Primary Work: ITS PEB Score:

**2013 Election District**: 99 Statewide Criteria:

Borough/Census Area: Various Boroughs Functional Class: N/A

Municipal Planning Org. non-MPO



Need ID: 31471

Title: McHugh RWIS Tower Upgrade

**Region:** Headquarters **Place Name:** Anchorage

**Project Description:** Demolish the existing McHugh RWIS Tower and its power supply which are located in ARCC ROW near Seward Highway MP 111.8. Install a new tower in DOT ROW near the existing tower location. Route power from an existing CEA pole to the new tower.



Phase	Fund	FFY22	FFY23	After2023
Design	SM	0	0	
Design	STP	0	0	
Construction	SM	0	0	
Construction	STP	0	0	
Utilities	SM	0	0	
Utilities	STP	0	0	
	Totals:	0	0	0

Program: Required programs and Preventive Maintenance

Primary Work: ITS
PEB Score:

2013 Election District: 28 South Anchorage
Criteria:

Borough/Census Area: Various Boroughs
Functional Class: INTERSTATE

Municipal Planning Org. (MPO):





Need ID: 31597

Title: Statewide Planning and Environmental Linkages

(PEL) Studies Program Region: Headquarters Place Name: Various

**Project Description:** Develop a statewide PEL program including a guidebook and identification of priorities for PEL Studies. Initiate PEL studies to further refine and analyze conceptual highway improvements, evaluate environmental challenges, and improve the understanding of various design issues and anticipated project costs in an effort to reduce project delivery costs and schedules.



Phase	Fund	FFY22	FFY23	After2023
	Totals:	0	0	0

Program: Required programs and Preventive Maintenance

Primary Work: Planning
PEB Score:

2013 Election District: 99 Statewide

Borough/Census Area: Various Boroughs
Municipal Planning Org. (MPO):

PEB Score:
Functional Class: N/A



Need ID: 31657

Title: CP LED Signal Upgrade

Region: Headquarters Place Name: Various

Project Description: Upgrade/replace train control point

signals.



Sponsor:

Phase	Fund	FFY22	FFY23	After2023
Multi-Phase Activity	3PF	0	0	
Multi-Phase Activity	5307RR	0	0	
	Totals:	0	0	0

Program: Required programs and

Preventive Maintenance

Primary Work: Railroad PEB Score:

**2013 Election District**: 99 Statewide Criteria:

Borough/Census Area: Various Boroughs Functional Class: N/A

Municipal Planning Org. not identified





Need ID: 31658

Title: 4thGen Traveler Information Syst

**Region:** Headquarters **Place Name:** Various

**Project Description:** Funding will cover the design and deployment of a 4thGen Traveler Information System. This includes a new responsive public website, 511.alaska.gov, smartphone apps for android and iOS, an internal reporting system, and two phone systems for the public: dial 5-1-1 for highway reports and dial 800-642-0066 for AMHS schedules and reservations).



Phase	Fund	FFY22	FFY23	After2023
Other / Miscellaneous	NHPP	0	0	
Other / Miscellaneous	SM	0	0	
_	Totals:	0	0	0

Program: Required programs and Preventive Maintenance

Primary Work: ITS
PEB Score:

2013 Election District: 99 Statewide
Criteria:
Borough/Census Area: Various Boroughs
Municipal Planning Org. (MPO):





Need ID: 31899

Title: Alaska DOT Civil Rights Disparity Study

**Region:** Headquarters **Place Name:** Various

Project Description: The US DOT has ordered Alaska (and other states) to complete a study comparing gender and racial business groups that participate in transportation contracting, services, and airport concessions to the market share for those firms. As a result of this study, Alaska must devise DBE (Disadvantaged Business Enterprises)goals according to the results from this study. This action has been ordered as a direct consequence of a legal decision in Washington State; Western States Paving Case.



Phase	Fund	FFY22	FFY23	After2023
	Totals:	0	0	800,000

Program: Required programs and Preventive Maintenance

Primary Work: Planning PEB Score:

2013 Election District: 99 Statewide Criteria:

Borough/Census Area: Various Boroughs Functional Class: N/A

Municipal Planning Org. (MPO):





Need ID: 31918

Title: Pavement Design Software Upgrade

**Region:** Headquarters **Place Name:** Various

Project Description: Funding will cover the upgrade of the Alaska Flexible Pavement Design (AKFPD) software to a web-based software, easily accessible for designers without the need for software installation, and without the risk of accessibility and Windows operating system issues. This includes the configuration and calibration of the AKFPD by (1) validating existing workflows and standards, (2) basic workflow analysis and design to implement the upgrade, (3) field non-destructive pavement testing and analysis to obtain pavement layer/material stiffness values, (4) update the layer/material properties database within the software using the in-situ stiffness values, (5) development and QC testing, (6) Beta testing and refinement, and (7) training and deployment of the web portal.



Phase	Fund	FFY22	FFY23	After2023
Other / Miscellaneous	SM	0	0	
Other / Miscellaneous	STP	0	0	
	Totals:	0	0	0

Program:	Required programs and Preventive Maintenance	Sponsor:	
Primary Work:	Planning	PEB Score:	
2013 Election District:	99 Statewide	Criteria:	
Borough/Census Area:	Various Boroughs	Functional Class:	N/A
Municipal Planning Org. (MPO):	not identified		



Need ID: 31920

**Title:** AASHTOware Implementation

**Region:** Headquarters **Place Name:** Various

**Project Description:** This project entails the statewide implementation of the interactive AASHTOWare Project Preconstruction, Bids, Civil Rights & Labor Management, Construction & Materials, Estimation, and Data Analyitics modules. The AASHTOWare Project suite of software is to be used by all sections, regions, and Statewide entities of Alaska DOT&PF.



Phase	Fund	FFY22	FFY23	After2023
Other / Miscellaneous	ACC	0	0	
Other / Miscellaneous	NHPP	1,128,028	1,482,811	
Other / Miscellaneous	SM	111,972	147,189	
Other / Miscellaneous	STP	0	0	
	Totals:	1,240,000	1,630,000	750,000

Program: Required programs and Preventive Maintenance

Primary Work: Planning
Planning
PEB Score:

2013 Election District: 99 Statewide
Criteria:

Borough/Census Area: Various Boroughs
Municipal Planning Org. (MPO):

(MPO):



Need ID: 32321

Title: Statewide Long Range Transportation Policy Plan

2045 & State Freight Plan Region: Headquarters Place Name: Various

**Project Description:** Update the Statewide Long Range Transportation Policy Plan for target year 2045 and the State Freight Plan. This project is required by 23 CFR 450.216 and 49 USC 70202 and will be managed by the

Program Development Division.



Phase	Fund	FFY22	FFY23	After2023
Planning & Research	PLNG	0	0	
Planning & Research	SM	0	0	
	Totals:	0	0	0

**Program:** Required programs and Sponsor:

Preventive Maintenance

Primary Work: Planning PEB Score:

**2013 Election District**: 99 Statewide Criteria:

Borough/Census Area: Various Boroughs Functional Class: N/A

Municipal Planning Org. non-MPO



Need ID: 32438

**Title:** eWORX Federal Aid System Regulatory

Implementation
Region: Headquarters
Place Name: Statewide

Project Description: This project entails the implementation of and updates to the State of Alaska DOT&PF Federal Aid System(s) to meet regulatory requirements, processes, best practices, and guidance. The Federal Aid system is used to compile all project data into a federally recognized format, syntax, and meeting all federal requirements for reimbursement. Implementation work includes, but is not limited to, system workflows, automation and interfacing, data & analytics, business and regulatory rules and scrubbing, etc.



Phase	Fund	FFY22	FFY23	After2023
Other / Miscellaneous	NHPP	136,455	90,970	
Other / Miscellaneous	SM	13,545	9,030	
_	Totals:	150,000	100,000	450,000

Program: Required programs and Preventive Maintenance

Primary Work: Planning PEB Score:

2013 Election District: 99 Statewide Criteria:

Borough/Census Area: Various Boroughs Functional Class: N/A

Municipal Planning Org. (MPO):



Need ID: 32478

Title: ADA Implementation and Compliance Monitoring

**Region:** Headquarters **Place Name:** Various

Project Description: This project will provide for the implementation stage of the ADA Transition Plan and monitoring of all implementation aspects to assure ADA specifications are met, when feasible. As part of the compliance monitoring, outdated/compromised data will be removed or repaired and location information will be entered in a geospatial database to indicate locations that are in need of proper pedestrian facilities and/or alterations. This database will continue to serve the Civil Rights Office ADA team as a tool for planning, maintenance, preconstruction, and construction.



Phase	Fund	FFY22	FFY23	After2023
Other / Miscellaneous	SM	16,073	16,073	
Other / Miscellaneous	STP	161,927	161,927	
	Totals:	178,000	178,000	365,000

Program: Required programs and Preventive Maintenance

Primary Work: Planning PEB Score:

2013 Election District: 99 Statewide Criteria:

Borough/Census Area: Various Boroughs Functional Class: N/A

Municipal Planning Org. (MPO):



Need ID: 32658

Title: Seward Freight Dock Expansion and Airport

Connector Road Region: Headquarters Place Name: Various

**Project Description:** Improve Seward Marine Terminal

freight dock and provide road improvements.



Phase	Fund	FFY22	FFY23	After2023
Multi-Phase Activity	3PF	0	0	
Multi-Phase Activity	GRANT	0	0	
	Totals:	0	0	0

Program: Required programs and

Preventive Maintenance

Primary Work: Railroad

2013 Election District: 29 North Kenai

Borough/Census Area: Various Boroughs

Municipal Planning Org. not identified

(MPO):

Sponsor:

**PEB Score:** 

Criteria:

Functional Class: LOCAL



Need ID: 32684

Title: FTA LoNo Emissions grant funding to purhcase

electric buses and charge stations

**Region:** Headquarters **Place Name:** Various

**Project Description:** FTA Section 5339 (c) LoNo Emissions grant funding to purchase/upgrade facilities, electric buses and charge stations for eligible rural public transit systems. Projects are determined through a national competitive grant application process.



Phase	Fund	FFY22	FFY23	After2023
Multi-Phase Activity	3PF	529,412	529,412	
Multi-Phase Activity	5339	3,000,000	3,000,000	
	Totals:	3,529,412	3,529,412	3,529,412

Program:	Required programs and Preventive Maintenance	Sponsor:	
Primary Work:	Transit	PEB Score:	
2013 Election District:	99 Statewide	Criteria:	
Borough/Census Area:	Various Boroughs	Functional Class:	N/A
Municipal Planning Org. (MPO):	not identified	-	



Need ID: 32685

Title: Bus and Bus Facilities, Rural and Small Urban

**Region:** Headquarters **Place Name:** Various

**Project Description:** FTA Section 5339(b) discretionary monies are available for capital expenses for eligible rural and small urban public transit systems. Projects are determined through a national competitive grant

application process.



Phase	Fund	FFY22	FFY23	After2023
Multi-Phase Activity	3PF	529,412	529,412	
Multi-Phase Activity	5339	3,000,000	3,000,000	
	Totals:	3,529,412	3,529,412	3,529,412

Program: Required programs and Preventive Maintenance

Primary Work: Transit PEB Score:

2013 Election District: 99 Statewide Criteria:

Borough/Census Area: Various Boroughs Functional Class: N/A

Municipal Planning Org. not identified



**Need ID:** 33078

Title: Portage Station Improvements

Region: Headquarters Place Name: Various

**Project Description:** Railroad, roadway, and pedestrian improvements, including interpretive / educational information of the Chugach National Forest.



Sponsor:

Phase	Fund	FFY22	FFY23	After2023
Multi-Phase Activity	3PF	332,500	176,000	
Multi-Phase Activity	5307RR	1,040,000	0	
Multi-Phase Activity	FLAP	730,000	1,770,000	
	Totals:	2,102,500	1,946,000	0

Program: Required programs and

Preventive Maintenance

Primary Work: Railroad PEB Score:

**2013 Election District**: 99 Statewide Criteria:

Borough/Census Area: Various Boroughs Functional Class: N/A

Municipal Planning Org. not identified



Need ID: 33098

Title: Statewide Functional Class Update

**Region:** Headquarters **Place Name:** Various

**Project Description:** Funds the decennial statewide functional classification review and reclassification of

Alaska's public roads.



Phase	Fund	FFY22	FFY23	After2023
Other / Miscellaneous	PLNG	136,455	136,455	
Other / Miscellaneous	SM	13,545	13,545	
	Totals:	150,000	150,000	25,000

**Program:** Required programs and Sponsor:

Preventive Maintenance

Primary Work: Planning PEB Score:

2013 Election District: 99 Statewide Criteria:

Borough/Census Area: Various Boroughs Functional Class:

Municipal Planning Org. non-MPO



Need ID: 33101

Title: City and Borough of Juneau, Transit Electric Buses

Region: Headquarters Place Name: Juneau

Project Description: Purchase of electric buses and

charging infrastructures.



Phase	Fund	FFY22	FFY23	After2023
Other / Miscellaneous	5339	0	0	
	Totals:	0	0	0

Program: Required programs and Preventive Maintenance

Primary Work: Transit PEB Score:

2013 Election District: 80 Juneau Areawide Criteria:

Borough/Census Area: Juneau, City and Borough of Municipal Planning Org. (MPO):

Not identified





**Need ID: 33243** 

Title: Signal and Detector System

Region: Headquarters Place Name: Various

Project Description: Replace or upgrade in-track detector

and at-grade signal systems equipment and

communication components.



Phase	Fund	FFY22	FFY23	After2023
Multi-Phase Activity	3PF	12,500	12,500	
Multi-Phase Activity	5307RR	1,150,000	0	
Multi-Phase Activity	5337GR	50,000	50,000	
	Totals:	1,212,500	62,500	75,000

Program: Required programs and Sponsor:

Preventive Maintenance

Primary Work: Railroad PEB Score:

**2013 Election District**: 99 Statewide Criteria:

Borough/Census Area: Various Boroughs Functional Class: N/A

Municipal Planning Org. not identified



**Need ID: 33244** 

Title: Technology Infrastructure

**Region:** Headquarters **Place Name:** Various

Project Description: Replace or upgrade technology and

networking hardware, software, and connectivity

components.



Phase	Fund	FFY22	FFY23	After2023
Multi-Phase Activity	3PF	0	100,000	
Multi-Phase Activity	5307RR	0	0	
Multi-Phase Activity	5337GR	0	400,000	
	Totals:	0	500,000	375,000

Program: Required programs and

Preventive Maintenance

Primary Work: Railroad

2013 Election District: 99 Statewide

**Borough/Census Area:** Various Boroughs

Municipal Planning Org. not identified

(MPO):

PEB Score:

Criteria:

Functional Class: N/A

Sponsor:



**Need ID: 33245** 

**Title:** Facility Rehabilitation **Region:** Headquarters **Place Name:** Various

**Project Description:** Replace, repair, or upgrade buildings and related functional appurtenances.



Phase	Fund	FFY22	FFY23	After2023
Multi-Phase Activity	3PF	75,000	0	
Multi-Phase Activity	5307RR	800,000	0	
Multi-Phase Activity	5337GR	300,000	0	
	Totals:	1,175,000	0	5,000,000

**Program:** Required programs and Sponsor:

Preventive Maintenance

Primary Work: Railroad PEB Score:

**2013 Election District**: 99 Statewide Criteria:

Borough/Census Area: Various Boroughs Functional Class: N/A

Municipal Planning Org. not identified



Need ID: 33246

Title: Operations Support Facilities

Region: Headquarters Place Name: Various

Project Description: Relocate or install facilities to

support rail operations and maintenance.



Phase	Fund	FFY22	FFY23	After2023
Multi-Phase Activity	3PF	0	300,000	
Multi-Phase Activity	5307RR	0	0	
Multi-Phase Activity	5337GR	0	1,200,000	
	Totals:	0	1,500,000	2,000,000

Program: Required programs and

Preventive Maintenance

Primary Work: Railroad

2013 Election District: 99 Statewide

Borough/Census Area: Various Boroughs

Municipal Planning Org. not identified

(MPO):

Sponsor:

PEB Score:
Criteria:
Functional Class: N/A



Need ID: 33359

Title: Denali Commission Transfer

**Region:** Headquarters **Place Name:** Various

**Project Description:** Pursuant to Section 309 and 311(c)(1) of the Denali Commission Act of 1998 (Title III of Division C of Public Law 105-277), as amended by section 1960 of SAFETEA-LU and section 1520 of MAP-21; and in accordance with written agreement between the Denali Commission, DOT&PF and FHWA, transfer funds to the



Denali Commission.

Phase	Fund	FFY22	FFY23	After2023
Multi-Phase Activity	STP	15,000,000	0	
	Totals:	15,000,000	0	0

Program: Required programs and Preventive Maintenance

Primary Work: Other PEB Score:

2013 Election District: 99 Statewide Criteria:

Borough/Census Area: Various Boroughs Functional Class: N/A

Municipal Planning Org. (MPO):





Need ID: 33721

Title: Statewide Transportation Improvement Program

Management Software & Support (eSTIP)

**Region:** Headquarters **Place Name:** Statewide

**Project Description:** Fund the development and implementation of the eSTIP; includes public portal, maps of STIP projects, public comment and engagement

features, etc.



Phase	Fund	FFY22	FFY23	After2023
Other / Miscellaneous	SM	117,390	40,635	
Other / Miscellaneous	STP	1,182,610	409,365	
	Totals:	1,300,000	450,000	200,000

**Program:** Required programs and Sponsor:

Preventive Maintenance

Primary Work: Planning PEB Score:

**2013 Election District**: 99 Statewide Criteria:

Borough/Census Area: Various Boroughs Functional Class: N/A

Municipal Planning Org. non-MPO



Need ID: 33860

**Title:** PROTECT Program **Region:** Headquarters **Place Name:** Statewide

**Project Description:** Promoting Resilient Operations for Transformative, Efficient, and Cost-saving Transportation (PROTECT). This program includes supporting studies and plans that further the objectives of the PROTECT program, and the design and construction of eligible PROTECT projects in accordance with 23 USC ?176.



Functional Class: N/A

Phase	Fund	FFY22	FFY23	After2023
Multi-Phase Activity	PRTCT	16,101,266	16,500,000	
Multi-Phase Activity	SM	1,598,268	1,637,848	
	Totals:	17,699,534	18,137,848	37,000,000

Program: Required programs and Preventive Maintenance

Primary Work: Reconstruction

PEB Score:

On Statewide

Criteria:

2013 Election District: 99 Statewide Criteria:

Municipal Planning Org. non-MPO

(MDO)

(MPO):

Borough/Census Area: Various Boroughs





Need ID: 33861

Title: Statewide Carbon Reduction Program

**Region:** Headquarters **Place Name:** Various

**Project Description:** For projects that support the reduction of transportation emissions, includes: development of a statewide strategy, studies, evaluations, plans and the design and construction of projects in





Functional Class: N/A

Phase	Fund	FFY22	FFY23	After2023
Multi-Phase Activity	CRP	10,068,274	10,300,000	
Multi-Phase Activity	SM	999,412	1,022,414	
	Totals:	11,067,686	11,322,414	22,700,000

Program: Required programs and Preventive Maintenance

Primary Work: Congestion

PEB Score:

2013 Election District: 99 Statewide Criteria:

Municipal Planning Org. non-MPO

MADON

(MPO):

Borough/Census Area: Various Boroughs



Need ID: 33865

Title: Electric Vehicle Infrastructure Program

**Region:** Headquarters **Place Name:** Various

**Project Description:** For the planning and strategic deployment of electric vehicle (EV) charging infrastructure

and to establish an interconnected network.



Sponsor:

**PEB Score:** 

Functional Class: N/A

Criteria:

Phase	Fund	FFY22	FFY23	After2023
Multi-Phase Activity	3PF	377,201	402,017	
Multi-Phase Activity	NEVI	7,600,000	8,100,000	
Multi-Phase Activity	SM	377,201	402,017	
	Totals:	8,354,402	8,904,034	20,000,000

**Program:** Required programs and

Preventive Maintenance

**Primary Work:** New Construction

**2013 Election District:** 99 Statewide

Borough/Census Area: Various Boroughs

Municipal Planning Org. not identified

(MPO):



STIP

Need ID: 33882

**Title:** Tunnel Rehabilitation **Region:** Headquarters **Place Name:** Various

**Project Description:** Replace, repair, or upgrade tunnels and related infrastructure or functional appurtenances.



Phase	Fund	FFY22	FFY23	After2023
Multi-Phase Activity	3PF	80,000	1,200,000	
Multi-Phase Activity	5337GR	320,000	4,800,000	
	Totals:	400,000	6,000,000	3,000,000

Program: Required programs and Sponsor:

Preventive Maintenance

Primary Work: Railroad PEB Score:

**2013 Election District:** 99 Statewide **Criteria:** 

Borough/Census Area: Various Boroughs Functional Class: N/A

Municipal Planning Org. non-MPO



**Need ID: 33962** 

Title: Ice Roads and Seasonal Roads Maintenance

Program

**Region:** Headquarters **Place Name:** Various

Project Description: Ice Roads & Seasonal Trails

Maintenance Program



Phase	Fund	FFY22	FFY23	After2023
Multi-Phase Activity	SM	198,527	198,527	
Multi-Phase Activity	STP	2,000,000	2,000,000	
	Totals:	2,198,527	2,198,527	0

**Program:** Required programs and Sponsor:

Preventive Maintenance

Primary Work: System Preservation PEB Score:

2013 Election District: 99 Statewide Criteria:

Borough/Census Area: Various Boroughs Functional Class: N/A

Municipal Planning Org. non-MPO



**Need ID: 33965** 

Title: Rock Slope Stabilization Program

Region: Headquarters Place Name: Various

**Project Description:** Program to identify, evaluate, analyze, design, and construct projects fo the purpose of

stabilizing rock slopes.



Phase	Fund	FFY22	FFY23	After2023
Multi-Phase Activity	NHPP	2,100,000	2,100,000	
Multi-Phase Activity	SM	297,790	297,790	
Multi-Phase Activity	STP	900,000	900,000	
	Totals:	3,297,790	3,297,790	0

Program: Required programs and Sponsor:

**Preventive Maintenance** 

Primary Work: Other PEB Score:

**2013 Election District**: 99 Statewide Criteria:

Borough/Census Area: Various Boroughs Functional Class: N/A

Municipal Planning Org. non-MPO



Need ID: 34021

**Title:** Avalanche Control **Region:** Headquarters **Place Name:** Various

Project Description: Replace, repair, or upgrade

avalanche control equipment, functionality, and/or support

infrastructure.



Phase	Fund	FFY22	FFY23	After2023
Multi-Phase Activity	3PF	375,000	0	
Multi-Phase Activity	GRANT	1,450,000	4,000,000	
	Totals:	1,825,000	4,000,000	3,000,000

Program: Required programs and Preventive Maintenance

Primary Work: Railroad

PEB Score:

2013 Election District: 99 Statewide Criteria:

Borough/Census Area: Various Boroughs Functional Class: N/A

Municipal Planning Org. not identified





Need ID: 34081

Title: Rural Planning Organization Pilot

**Region:** Headquarters **Place Name:** Statewide

Project Description: Provide operational funds to Rural

Planning Organizations.



Phase	Fund	FFY22	FFY23	After2023
Planning & Research	SM	0	13,545	
Planning & Research	STP	0	150,000	
	Totals:	0	163,545	490,635

**Program:** Community Transportation

Program

Primary Work: Planning

2013 Election District: 99 Statewide

Borough/Census Area: Various Boroughs

Municipal Planning Org. non-MPO

(MPO):

Sponsor:

**PEB Score:** 

Criteria:

**Functional Class:** 



# Northern Region Projects

The projects in this section are grouped alphabetically by place name then numerically by need ID number. If you have questions about projects in this section, please contact the Northern

Region Planner: Sara Lucey Phone: (907) 451-2315 Email: sara.lucey@alaska.gov

**Need ID: 2118** 

Title: Richardson Highway Mile Point 161-170 (Milepost

159 -167) Reconstruction **Region:** Northern

Place Name: Northern Region

**Project Description:** Reconstruct the Richardson Highway and replace the Haggard Creek Culvert with Bridge #0576. Project will include bridge work, roadside hardware, drainage improvements and utility relocations.



Phase	Fund	FFY22	FFY23	After2023
Construction	AC	0	0	
Construction	ACC	-15,114,420	0	
Construction	NHPP	15,114,420	0	
Construction	SM	0	0	
	Totals:	0	0	0

Program:National Highway SystemSponsor:DOT&PFPrimary Work:ReconstructionPEB Score:2013 Election District:9 Richardson Highway/East MatSuCriteria:Borough/Census Area:Valdez-CordovaFunctional Class:MINOR ARTERIALMunicipal Planning Org. (MPO):not identified





**Need ID: 2119** 

Title: Richardson Highway Mile Point 169-176 (Milepost

167 - 173) Reconstruction

Region: Northern

Place Name: Northern Region

Project Description: Widen and reconstruct to current

standards.



Phase	Fund	FFY22	FFY23	After2023
Construction	AC	0	30,929,800	
Construction	SM	0	3,070,200	
	Totals:	0	34,000,000	30,929,800

Program:National Highway SystemSponsor:DOT&PFPrimary Work:ReconstructionPEB Score:2013 Election District:9 Richardson Highway/East MatSuCriteria:Borough/Census Area:Valdez-CordovaFunctional Class:MINOR ARTERIALMunicipal Planning Org. (MPO):not identified





**Need ID: 2130** 

Title: Richardson Highway Mile Point 354-359 (Milepost

353-357) Access/Safety Improvements

Region: Northern Place Name: Fairbanks

**Project Description:** Improve access control on the Richardson Highway. This project will upgrade and extend the existing frontage road system, construct improved atgrade intersections, and eliminate a number of existing access approaches onto the Richardson Highway.



Phase	Fund	FFY22	FFY23	After2023
Construction	ACC	0	0	
Construction	NHPP	0	0	
	Totals:	0	0	0

Program: National Highway System

Primary Work: Reconstruction

2013 Election District: 5 Chena Ridge/Airport

Borough/Census Area: Fairbanks North Star Borough

Municipal Planning Org. FAST

(MPO):

Sponsor: DOT&PF

PEB Score:

Criteria:

Functional Class: INTERSTATE





**Need ID: 3648** 

Title: Steese Highway Mile Point 122-123 (Milepost 128)

Crooked Creek Bridge Replacement

Region: Northern Place Name: Central

Project Description: Replace Crooked Creek Bridge

(MPO):

#0431 on the Steese Highway.



Phase	Fund	FFY22	FFY23	After2023
Design	SM	0	24,833	
Design	STP	0	250,167	
	Totals:	0	275,000	3,900,000

Primary Work: Bridge Replacement PEB Score:

2013 Election District: 6 Eielson/Denali/Upper Yukon/Border Region

Borough/Census Area: Yukon-Koyukuk Functional Class: MAJOR COLLECTOR

Municipal Planning Org. non-MPO





**Need ID: 3687** 

Title: Shageluk Airport Access Road Improvements

Region: Northern Place Name: Shageluk

**Project Description:** Reconstruct the 2.6 mile airport access road. Work will include embankment stabilization,

minor realignment and resurfacing.



Phase	Fund	FFY22	FFY23	After2023
Construction	AC	0	0	
Construction	ACC	0	-6,458,870	
Construction	SM	0	0	
Construction	STP	0	6,458,870	
	Totals:	0	0	0

**Program:** Community Transportation

Program

Primary Work: Reconstruction

2013 Election District: 37 Bristol Bay/Aleutians/Upper

Kuskokwim

Borough/Census Area: Yukon-Koyukuk

Municipal Planning Org. non-MPO

(MPO):

Sponsor: Shageluk City Council

**PEB Score:** 133.3

Criteria: Remote and Trails

Functional Class: MINOR COLLECTOR





Need ID: 3821

Title: University Avenue Widening

Region: Northern Place Name: Fairbanks

**Project Description:** Widen and reconstruct University Avenue to current standards. NID's associated with this parent design project: 29655, 29656, and 33345. This is the final segment of construction of the project, with work occuring from Airport Way to Holden Road.



Phase	Fund	FFY22	FFY23	After2023
Right of Way	NHPP	0	0	
Right of Way	SM	0	0	
Construction	AC	0	6,549,840	
Construction	SM	0	650,160	
Utilities	NHPP	4,184,620	0	
Utilities	SM	415,380	0	
	Totals:	4,600,000	7,200,000	6,549,840

Program: National Highway System

Primary Work: System Preservation

2013 Election District: 5 Chena Ridge/Airport

Borough/Census Area: Fairbanks North Star Borough

Municipal Planning Org. FAST

(MPO):

Sponsor: FMATS

**PEB Score**: 106.5

Criteria:

Functional Class: PRINCIPAL ARTERIAL -

OTHER





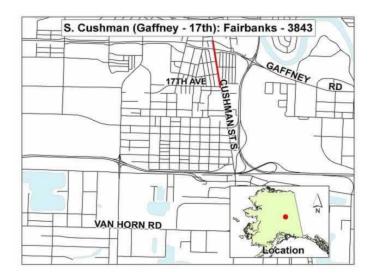
**Need ID:** 3843

Title: Airport Way / South Cushman Intersection

Reconstruction
Region: Northern
Place Name: Fairbanks

Project Description: Reconstruct the intersection at

Airport Way and Cushman Street.



Phase	Fund	FFY22	FFY23	After2023
Right of Way	CMAQ-M	0	0	
Right of Way	SM	0	0	
Utilities	CMAQ-M	1,091,640	0	
Utilities	SM	108,360	0	
	Totals:	1,200,000	0	13,000,000

Program:National Highway SystemSponsor:City of Fairbanks/FMATSPrimary Work:ReconstructionPEB Score:98.52013 Election District:1 Downtown FairbanksCriteria:Borough/Census Area:Fairbanks North Star BoroughFunctional Class:PRINCIPAL ARTERIAL - OTHERMunicipal Planning Org. (MPO):FAST





Need ID: 6359

Title: Chena River - Wendell Ave Bridge Replacement

Region: Northern Place Name: Fairbanks

Project Description: Replace the Wendell Avenue Bridge #0532 and rehabilitate Wendell Avenue/Old Steese Highway between the Clay Street and 3rd Street intersections. Provide a pedestrian and bicycle access from Graehl Park to Old Steese Hwy. Project work will include roadside hardware, utilities, drainage and ADA improvements.



Phase	Fund	FFY22	FFY23	After2023
Construction	SFF	0	0	
Construction	SM	0	0	
Utilities	SFF	0	0	
Utilities	SM	0	0	
	Totals:	0	0	0

**Program:** Community Transportation

Program

Primary Work: Bridge Rehabilitation

**2013 Election District:** 1 Downtown Fairbanks

Borough/Census Area: Fairbanks North Star Borough

Municipal Planning Org. FAST

(MPO):

Sponsor: DOT&PF

PEB Score: 99.2

Criteria:

Functional Class: MINOR ARTERIAL





**Need ID:** 6462

Title: Highway Safety Improvement Program/Safety

Management Region: Northern

Place Name: Northern Region

Project Description: Program management for support of

HSIP activities.



Phase	Fund	FFY22	FFY23	After2023
Other / Miscellaneous	SA	324,000	324,000	
Other / Miscellaneous	SM	36,000	36,000	
	Totals:	360,000	360,000	720,000

**Program:** Required programs and

Preventive Maintenance

Primary Work: Safety

2013 Election District: 60 Fairbanks Areawide

Borough/Census Area: Various Boroughs

Municipal Planning Org. non-MPO

(MPO):

Sponsor: DOT&PF

**PEB Score:** 

Criteria:

Functional Class: N/A



STIP

Need ID: 15685

Title: Airport Way (West) Improvements

Region: Northern Place Name: Fairbanks

**Project Description:** Construct intersection improvements along Airport Way between Dale Road and the Parks Hwy.

Project includes bicycle/pedestrian facilities along

Hoselton Road to the Boat Street path.



Phase	Fund	FFY22	FFY23	After2023
Construction	AC	10,729,770	0	
Construction	ACC	0	-10,729,770	
Construction	NHPP	1,187,300	19,729,770	
Construction	SM	1,182,930	0	
	Totals:	13,100,000	9,000,000	0

Program: National Highway System Sponsor: DOT&PF

Primary Work: Reconstruction PEB Score:

Borough/Census Area: Fairbanks North Star Borough Functional Class: PRINCIPAL ARTERIAL -

OTHER

Municipal Planning Org. FAST





**Need ID: 16177** 

Title: Barrow-Ahkovak Street Upgrade

Region: Northern Place Name: Barrow

**Project Description:** Rehabilitate and pave approximately 0.625 miles of Ahkovak Street, from Okpik Street to Kiogak

Street, including drainage improvements.



Phase	Fund	FFY22	FFY23	After2023
Design	SM	0	0	
Design	STP	0	0	
Construction	3PF	0	0	
Construction	AC	0	0	
Construction	ACC	-6,640,810	0	
Construction	SM	0	0	
Construction	STP	6,640,810	0	
	Totals:	0	0	0

Program: Community Transportation Program

Primary Work: System Preservation

PEB Score: Remote and Trails

Borough/Census Area: North Slope Borough

Municipal Planning Org. (MPO): Not identified





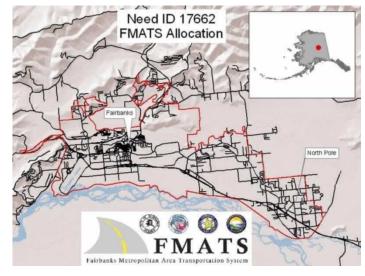
**Need ID: 17662** 

Title: FAST CTP Program Allocation

Region: Northern Place Name: Fairbanks

Project Description: FAST CTP Program Allocation. See

FAST TIP for projects.



Phase	Fund	FFY22	FFY23	After2023
Multi-Phase Activity	3PF	382,971	341,725	
Multi-Phase Activity	SM	382,971	341,725	
Multi-Phase Activity	STP	7,716,256	7,568,657	
	Totals:	8,482,198	8,252,107	16,188,956

**Program:** Community Transportation

Program

Primary Work: System Preservation

2013 Election District: 5 Chena Ridge/Airport

Borough/Census Area: Fairbanks North Star Borough

Municipal Planning Org. FAST

(MPO):

Sponsor: DOT&PF

PEB Score: 999

Criteria:

Functional Class: N/A





**Need ID: 17663** 

Title: FAST CMAQ Allocation

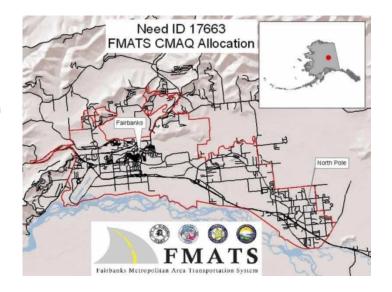
Region: Northern Place Name: Fairbanks

Project Description: This project is additional allocation

for qualifying projects utilizing federal Congestion

Mitigation and Air Quality Improvement (CMAQ) funding.

See FAST TIP for projects.



Phase	Fund	FFY22	FFY23	After2023
Multi-Phase Activity	CMAQ-M	727,760	727,760	
Multi-Phase Activity	SM	72,240	72,240	
	Totals:	800,000	800,000	1,600,000

Program: Required programs and Sponsor: DOT&PF

Preventive Maintenance

Primary Work: Congestion PEB Score: 999

**2013 Election District:** 5 Chena Ridge/Airport **Criteria:** 

Borough/Census Area: Fairbanks North Star Borough Functional Class: N/A

Municipal Planning Org. FAST





**Need ID:** 18634

Title: Kotzebue Cape Blossom Road

Region: Northern Place Name: Kotzebue

Project Description: Construct a new road from Kotzebue

to a port site near Cape Blossom.



Phase	Fund	FFY22	FFY23	After2023
Multi-Phase Activity	EMRK	0	0	
Multi-Phase Activity	SFF	0	0	
Multi-Phase Activity	SM	0	0	
	Totals:	0	0	0

**Program:** Community Transportation

Program

Primary Work: New Construction

2013 Election District: 40 Arctic

Borough/Census Area: Northwest Arctic Borough

Municipal Planning Org. non-MPO

(MPO):

Sponsor: City of Kotzebue

PEB Score: 199

Criteria:

Functional Class: N/A





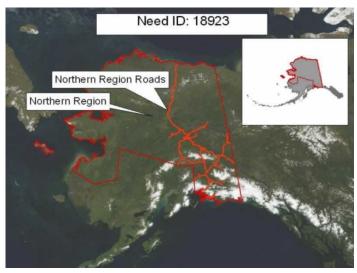
Need ID: 18923

Title: Pavement and Bridge Preservation

Region: Northern

Place Name: Northern Region

Project Description: Crack sealing, surface treatment drainage, signage, guardrail, illumination, and other refurbishments to prolong the life of road pavement and bridges and their safety related structures. Project includes NHS Lane Delineators, Destination & Distance Signing, Pavement Markings and Signalization, Abandoned Vehicle Program, Road Surfacing and Transfer, Road Surface Treatments, and improve curb ramps to meet ADA standards (in coordination with Need ID 30397). Project also includes preservation planning and reconnaissance activities. The scope does not include landscaping or other elements inconsistent with a pavement preservation focus.



Phase	Fund	FFY22	FFY23	After2023
Multi-Phase Activity	NHPP	24,561,900	25,854,632	
Multi-Phase Activity	SM	5,147,100	5,418,000	
Multi-Phase Activity	STP	27,291,000	28,727,368	
	Totals:	57,000,000	60,000,000	114,000,000

Program: Required programs and

Preventive Maintenance

Primary Work: System Preservation

2013 Election District: 60 Fairbanks Areawide

Borough/Census Area: Various Boroughs

Municipal Planning Org. non-MPO

(MPO):

**Sponsor:** DOT&PF

PEB Score:

Criteria:

Functional Class: N/A



Need ID: 22299

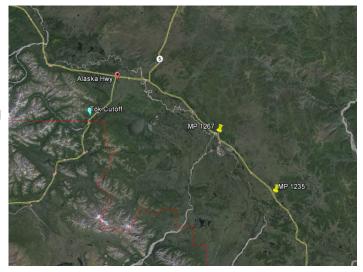
Title: Alaska Highway Mile Point 12-45 (Milepost 1235

-1268) Rehabilitation **Region:** Northern

Place Name: Northern Region

**Project Description:** Rehabilitate the Alaska Highway and construct passing lanes at various locations. This is the overall design for the entire termini. Construction will happen in two stages under NID 30280 and under the

original NID 22299.



Phase	Fund	FFY22	FFY23	After2023
	Totals:	0	0	30,200,000

Program: National Highway System Sponsor: DOT&PF

Primary Work: System Preservation PEB Score:

**2013 Election District**: 6 Eielson/Denali/Upper **Criteria**:

Yukon/Border Region

Borough/Census Area: Southeast Fairbanks Functional Class: INTERSTATE

Municipal Planning Org. non-MPO





Need ID: 22315

**Title:** Alaska Highway Passing Lanes Mile Point 0-198 (Milepost 1221-1422) (Canadian Border to Delta Jct)

Region: Northern

Place Name: Northern Region

**Project Description:** Construct passing lanes at various locations on the Alaska Highway to improve safety. This project is associated with child project Need ID 33340.



Phase	Fund	FFY22	FFY23	After2023
Design	NHPP	1,120,800	0	
Design	SM	79,200	0	
Construction	AC	0	10,719,800	
Construction	SM	0	1,064,085	
Utilities	NHPP	0	280,200	
Utilities	SM	0	19,800	
	Totals:	1,200,000	12,083,885	10,719,800

Program: National Highway System Sponsor: DOT&PF

Primary Work: New Construction PEB Score:

**2013 Election District:** 6 Eielson/Denali/Upper **Criteria:** 

Yukon/Border Region

Borough/Census Area: Southeast Fairbanks Functional Class: INTERSTATE

Municipal Planning Org. non-MPO





Need ID: 22331

Title: Parks Highway Mile Point 127-148 (Milepost

163-183) Rehabilitation **Region:** Northern

Place Name: Northern Region

**Project Description:** Rehabilitate the Parks Hwy to improve drainage, and construct passing lanes and an at grade railroad crossing at Milepost 169. This is the overall design project for the entire termini. Work includes bridge work at Hurricane Gulch #258 and Honolulu Creek #259. Construction will happen in two stages under NID 30278 and the final segment under this NID.



Phase	Fund	FFY22	FFY23	After2023
Right of Way	NHPP	0	0	
Right of Way	SM	0	0	
	Totals:	0	0	30,000,000

Program: National Highway System Sponsor: DOT&PF

Primary Work: System Preservation PEB Score:

**2013 Election District**: 10 Rural MatSu **Criteria**:

Borough/Census Area: Matanuska - Susitna Borough Functional Class: INTERSTATE

Municipal Planning Org. non-MPO





Need ID: 22335

Title: Parks Highway Mile Point 279-290 (Milepost

315-325) Reconstruction Region: Northern Place Name: Nenana

**Project Description:** Reconstruct the Parks Highway from Milepost 319 to 325 and replace Little Goldstream Creek Bridge at Milepost 315. Construction will happen in two stages under NID 31278 and the final segment under this NID.



Phase	Fund	FFY22	FFY23	After2023
Right of Way	NHPP	0	0	
Right of Way	SM	0	0	
	Totals:	0	0	62,000,000

Program:National Highway SystemSponsor:DOT&PFPrimary Work:ReconstructionPEB Score:2013 Election District:6 Eielson/Denali/Upper Yukon/Border RegionCriteria: Yukon/Border RegionBorough/Census Area:Yukon-KoyukukFunctional Class:INTERSTATEMunicipal Planning Org. (MPO):non-MPO



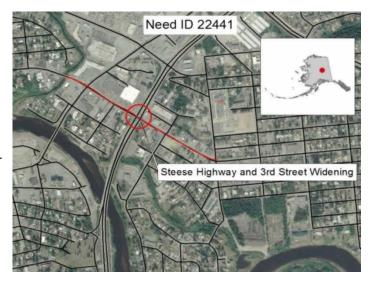


Need ID: 22441

Title: Steese Highway and 3rd Street Widening

Region: Northern Place Name: Fairbanks

**Project Description:** Reconstruct and widen 3rd Street between Hamilton/Farewell and the Minnie Street Bridge (#0295). Work will include turn lanes and signalization improvements at the new Steese Expressway intersection.



Phase	Fund	FFY22	FFY23	After2023
Construction	NHPP	0	0	
Construction	SM	0	0	
	Totals:	0	0	0

Program: National Highway System Sponsor: DOT&PF

Primary Work: Reconstruction PEB Score:

**2013 Election District:** 2 Fairbanks/Wainwright Criteria:

Borough/Census Area: Fairbanks North Star Borough Functional Class: MINOR ARTERIAL

Municipal Planning Org. FAST



**Need ID: 22446** 

Title: Dalton Highway Mile Point 17-38 (Milepost 18-37)

Reconstruction (Hess Creek Area)

Region: Northern

Place Name: Northern Region

**Project Description:** Reconstruction, including widening and rehabilitation of approximately 19 miles of the Dalton Highway in the Hess Creek Area. Work includes replacing

Hess Creek Bridge #1213.



Phase	Fund	FFY22	FFY23	After2023
Design	ACC	0	0	
Design	NHPP	0	0	
Construction	AC	54,582,000	0	
Construction	SM	5,418,000	0	
	Totals:	60,000,000	0	54,582,000

Program:	National Highway System	Sponsor:	DOT&PF
Primary Work:	Reconstruction	PEB Score:	
2013 Election District:	6 Eielson/Denali/Upper Yukon/Border Region	Criteria:	
Borough/Census Area:	Yukon-Koyukuk	Functional Class:	PRINCIPAL ARTERIAL - OTHER
Municipal Planning Org. (MPO):	non-MPO		





Need ID: 22452

**Title:** Dalton Hwy Mile Point 109-145 (Milepost 109-144) Reconstruction (Old Man Camp to Jim River Bridge#3)

Region: Northern

Place Name: Northern Region

**Project Description:** Reconstruction, including widening, spot repairs and resurfacing of approximately 35 miles of the Dalton Highway. Also includes replacing Douglas Creek Bridge #1560. This is the overall design for the entire termini. Construction will happen in 3 stages: NID 30276, NID 30270 and the final segment of construction including bridge #1560 under this NID 22452.



Phase	Fund	FFY22	FFY23	After2023
Utilities	NHPP	0	90,970	
Utilities	SM	0	9,030	
	Totals:	0	100,000	33,800,000

Program: National Highway System

Primary Work: Reconstruction

2013 Election District: 6 Eielson/Denali/Upper

Yukon/Border Region

Borough/Census Area: Yukon-Koyukuk

Municipal Planning Org. non-MPO

(MPO):

Sponsor: DOT&PF

PEB Score:

Criteria:

Functional Class: PRINCIPAL ARTERIAL -

OTHER





**Need ID:** 22453

Title: Dalton Highway Mile Point 0-10 (Milepost 0-9)

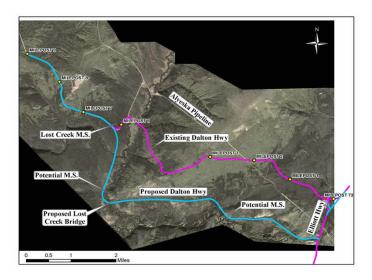
Reconstruction (Livengood to 9 Mile Hill)

Region: Northern

Place Name: Northern Region

**Project Description:** Reconstruct the Dalton Hwy to improve substandard sections, this work will include the replacement of the Lost Creek Culvert with bridge #2322. This project is the initial stage of a large scale effort to reconstruct critical segments of this highway prior to construction of the proposed natural gas pipeline.

(MPO):



Phase	Fund	FFY22	FFY23	After2023
Design	NHFP	0	909,700	
Design	SM	0	90,300	
	Totals:	0	1,000,000	40,000,000

Program: National Highway System

Primary Work: Reconstruction

PEB Score:

2013 Election District: 6 Eielson/Denali/Upper Yukon/Border Region

Borough/Census Area: Yukon-Koyukuk

Functional Class: PRINCIPAL ARTERIAL - OTHER

Municipal Planning Org. non-MPO





**Need ID: 22475** 

**Title:** Dalton Highway Mile Point 306-337 (Milepost 305-335) Upgrades (Sag Camp to Happy Valley)

Region: Northern

Place Name: Northern Region

**Project Description:** Upgrade the Dalton Highway from Milepost 305 to 335. Work includes resurfacing, minor realignments, grade raises, addition of turnouts, roadside hardware, drainage improvements, utilities, and replacement of the Dan Creek Bridge No. 1521.



Phase	Fund	FFY22	FFY23	After2023
Design	NHPP	0	0	
Design	SM	0	0	
	Totals:	0	0	50,000,000

Program:National Highway SystemSponsor:DOT&PFPrimary Work:ReconstructionPEB Score:2013 Election District:40 ArcticCriteria:Borough/Census Area:North Slope BoroughFunctional Class:PRINCIPAL ARTERIAL - OTHERMunicipal Planning Org. (MPO):non-MPO





Need ID: 22480

Title: Dalton Highway Mile Point 290-307 (MP 289-305)

Rehabilitation (Kuparuk to Sag Camp)

Region: Northern

Place Name: Northern Region

**Project Description:** Rehabilitate and widen the Dalton Highway including minor realignments and grade raises. Construct turnouts and snowdrift mitigation features.



Phase	Fund	FFY22	FFY23	After2023
Construction	AC	0	0	
Construction	ACC	-18,194,000	-18,194,000	
Construction	NHPP	18,194,000	18,194,000	
Construction	SM	0	0	
	Totals:	0	0	0

Program:	National Highway System	Sponsor:	DOT&PF
Primary Work:	Reconstruction	PEB Score:	
2013 Election District:	40 Arctic	Criteria:	
Borough/Census Area:	North Slope Borough	Functional Class:	PRINCIPAL ARTERIAL - OTHER
Municipal Planning Org. (MPO):	non-MPO		





Need ID: 22481

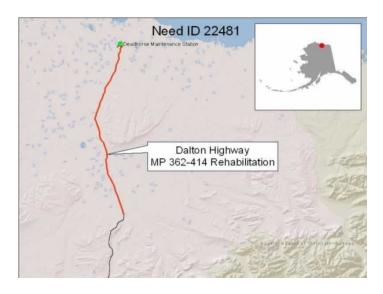
**Title:** Dalton Highway Mile Point 363-417 (Milepost 362-414) Reconstruction (Pump 2 to Deadhorse)

Region: Northern

Place Name: Northern Region

**Project Description:** Reconstruct and pave 52 miles of the Dalton Highway. This corridor will be reconstructed in four segments: NID 29449, 29450, 29451, and the last stage of work will be to pave the entire project corridor

under this NID.



Phase	Fund	FFY22	FFY23	After2023
Construction	AC	0	0	
Construction	ACC	-23,652,200	0	
Construction	NHPP	23,652,200	0	
Construction	SM	0	0	
	Totals:	0	0	0

Program:	National Highway System	Sponsor:	DOT&PF
Primary Work:	Reconstruction	PEB Score:	
2013 Election District:	40 Arctic	Criteria:	
Borough/Census Area:	North Slope Borough	Functional Class:	PRINCIPAL ARTERIAL - OTHER
Municipal Planning Org. (MPO):	non-MPO		





Need ID: 23657

Title: Nulato Airport Access Road Improvements

Region: Northern Place Name: Nulato

**Project Description:** Rehabilitate the Nulato Airport Access Road and Mukluk Creek Bridge #1382.



Phase	Fund	FFY22	FFY23	After2023
Right of Way	SM	0	0	
Right of Way	STP	0	0	
Construction	AC	0	0	
Construction	ACC	-1,591,975	0	
Construction	SM	0	0	
Construction	STP	1,591,975	0	
	Totals:	0	0	0

**Program:** Community Transportation

Program

Primary Work: Bridge Rehabilitation

2013 Election District: 39 Bering Straits/Yukon Delta

Borough/Census Area: Yukon-Koyukuk

Municipal Planning Org. non-MPO

(MPO):

Sponsor: DOT&PF

PEB Score:

Criteria:

Functional Class: MINOR COLLECTOR





**Need ID: 23675** 

Title: Selawik Barge Landing Access Road and Boardwalk

Improvements
Region: Northern
Place Name: Selawik

**Project Description:** Rehabilitate the existing barge landing access road, construct a new gravel barge staging pad, install lighting, and replace sections of existing

boardwalk.



Phase	Fund	FFY22	FFY23	After2023
Construction	AC	9,642,820	0	
Construction	ACC	0	-9,642,820	
Construction	SM	957,180	0	
Construction	STP	0	9,642,820	
	Totals:	10,600,000	0	0

**Program:** Community Transportation

Program

Primary Work: Reconstruction

2013 Election District: 40 Arctic

Borough/Census Area: Northwest Arctic Borough

Municipal Planning Org. non-MPO

(MPO):

Sponsor: Selawik IRA

PEB Score:

Criteria:

Functional Class: LOCAL





Need ID: 24518

Title: Elliott Highway Mile Point 0-12 (Milepost 0-12)

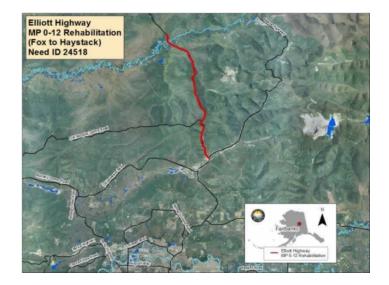
Rehabilitation (Fox to Haystack)

Region: Northern

Place Name: Northern Region

**Project Description:** Rehabilitation, restoration and resurfacing. Also includes shoulder widening in selected areas. Work includes bridge rehabilitation to Chatanika

River Bridge #836



Phase	Fund	FFY22	FFY23	After2023
Construction	ACC	0	0	
Construction	NHPP	0	0	
	Totals:	0	0	0

Program:National Highway SystemSponsor:DOT&PFPrimary Work:System PreservationPEB Score:2013 Election District:4 Western FairbanksCriteria:Borough/Census Area:Fairbanks North Star BoroughFunctional Class:PRINCIPAL ARTERIAL - OTHERMunicipal Planning Org. (MPO):non-MPO





Need ID: 25596

Title: Rosie Creek Road Improvements

Region: Northern Place Name: Fairbanks

**Project Description:** Improve Rosie Creek Road from Chena Ridge to Becker Ridge, to include alignment, shoulder work, repair and overlay of pavement, and improving the intersection at Chena Ridge.



Phase	Fund	FFY22	FFY23	After2023
Design	3PF	0	0	
Design	STP	0	0	
Right of Way	3PF	0	0	
Right of Way	STP	0	0	
Construction	3PF	0	0	
Construction	STP	0	0	
Utilities	3PF	0	0	
Utilities	STP	0	0	
	Totals:	0	0	C

Program: Community Transportation Program

Primary Work: Reconstruction

2013 Election District: 5 Chena Ridge/Airport

Borough/Census Area: Fairbanks North Star Borough

Municipal Planning Org. (MPO):

PEB Score: 293

Criteria: Urban and Rural

Functional Class: MINOR COLLECTOR





Need ID: 25598

Title: Richardson Highway Mile Point 358-364 (Milepost

357-362) Bicycle/Pedestrian Path

Region: Northern

Place Name: Northern Region

Project Description: Construct a paved

bicycle/pedestrian path on the Richardson Highway starting from the Richardson Highway/Airport Way intersection, continuing along the Richardson Highway to the Badger Loop North Bound Ramp, and terminating at the Badger Road/Old Richardson Highway intersection.



Phase	Fund	FFY22	FFY23	After2023
Design	NHPP	467,000	0	
Design	SM	33,000	0	
Construction	SA	0	4,140,000	
Construction	SM	0	460,000	
	Totals:	500,000	4,600,000	0

Program: Trails and Recreational Access

for Alaska

Primary Work: New Construction

**2013 Election District:** 2 Fairbanks/Wainwright

Borough/Census Area: Fairbanks North Star Borough

Municipal Planning Org. non-MPO

(MPO):

Sponsor:

PEB Score: 341

Criteria: TRAAK

Functional Class: INTERSTATE





Need ID: 26057

**Title:** Nome Port Road Improvements

Region: Northern Place Name: Nome

**Project Description:** Widen and resurface the existing Port Road, including but not limited to: drainage improvements, safety improvements and pedestrian facilities.

(MPO):



Phase	Fund	FFY22	FFY23	After2023
Right of Way	3PF	0	0	
Right of Way	SM	0	0	
Right of Way	STP	0	0	
Construction	3PF	162,540	0	
Construction	AC	3,274,920	0	
Construction	ACC	0	-3,274,920	
Construction	SM	162,540	0	
Construction	STP	0	3,274,920	
Utilities	3PF	4,515	0	
Utilities	SM	4,515	0	
Utilities	STP	90,970	0	
	Totals:	3,700,000	0	0

Program: Community Transportation Program

Primary Work: Reconstruction

2013 Election District: 39 Bering Straits/Yukon Delta

Borough/Census Area: Nome

Municipal Planning Org. non-MPO

Sponsor: 288

Criteria: Urban and Rural

Functional Class: MAJOR COLLECTOR





**Need ID: 26076** 

Title: Aurora Drive-Noyes Slough Bridge Replacement

Region: Northern Place Name: Fairbanks

Project Description: Replace the Noyes Slough Bridge

on Aurora Drive in Fairbanks.



Phase	Fund	FFY22	FFY23	After2023
Right of Way	SM	0	0	
Right of Way	STP	0	0	
Construction	SM	0	514,710	
Construction	STP	0	5,185,290	
Utilities	SM	0	35,217	
Utilities	STP	0	354,783	
	Totals:	0	6,090,000	0

**Program:** Community Transportation

Program

Primary Work: Bridge Rehabilitation

2013 Election District: 1 Downtown Fairbanks

Borough/Census Area: Fairbanks North Star Borough

Municipal Planning Org. FAST

(MPO):

Sponsor:

PEB Score:

Criteria:

Functional Class: MAJOR COLLECTOR





Need ID: 26082

Title: Old Steese Highway Reconstruction

Region: Northern Place Name: Fairbanks

**Project Description:** Reconstruct the Old Steese Highway from Wendell Street Bridge to the intersection at

Johansen Expressway.



Phase	Fund	FFY22	FFY23	After2023
Design	SM	0	171,570	
Design	STP	0	1,728,430	
	Totals:	0	1,900,000	15,000,000

**Program:** Community Transportation

Program

Primary Work: Reconstruction

2013 Election District: 4 Western Fairbanks

Borough/Census Area: Fairbanks North Star Borough

Municipal Planning Org. non-MPO

(MPO):

Sponsor:

PEB Score: 369

Criteria: Urban and Rural

Functional Class: MINOR ARTERIAL





**Need ID: 26085** 

Title: Nome Seppala Drive Rehabilitation

Region: Northern Place Name: Nome

**Project Description:** Realign and rehabilitate Seppala Drive in Nome from the intersection of Bering Street to the

intersection of Airport Terminal Road.



Phase	Fund	FFY22	FFY23	After2023
Design	SM	27,090	0	
Design	STP	272,910	0	
Right of Way	SM	0	0	
Right of Way	STP	0	0	
	Totals:	300,000	0	12,000,000

**Program:** Community Transportation

Program

Primary Work: Reconstruction

2013 Election District: 39 Bering Straits/Yukon Delta

Borough/Census Area: Nome

Municipal Planning Org. non-MPO

(MPO):

Sponsor:

PEB Score: 349

Criteria: Urban and Rural

Functional Class: MINOR ARTERIAL





**Need ID: 26155** 

Title: Nome Bering Street Rehabilitation

Region: Northern Place Name: Nome

Project Description: Repave Bering Street from Front Street to the intersection of Greg Kruschek Ave/Little Creek Road. Project will include minimal drainage improvements, asphalt repair, improve curb ramps to meet ADA standards as required according to the Alaska Highway Preconstruction Manual, and constructing a pedestrian facility path from the existing sidewalk to the end of the project.



Phase	Fund	FFY22	FFY23	After2023
Construction	SM	0	0	
Construction	STP	0	0	
Utilities	SM	0	0	
Utilities	STP	0	0	
	Totals:	0	0	(

**Program:** Community Transportation

Program

Primary Work: Reconstruction

2013 Election District: 39 Bering Straits/Yukon Delta

Borough/Census Area: Nome

Municipal Planning Org. not identified

(MPO):

Sponsor:

PEB Score: 349

Criteria: Urban and Rural

Functional Class: MAJOR COLLECTOR





Need ID: 26156

Title: Nome Center Creek Road Rehabilitation

Region: Northern Place Name: Nome

**Project Description:** Rehabilitate Center Creek Road in Nome from Seppala Drive to Nome-Teller Hwy, including realignment of Center Creek Road and FAA/Doyle Road intersections. Rehabilitation includes resurfacing, drainage improvements, re-shape, pave, install signage and road markers.



Phase	Fund	FFY22	FFY23	After2023
Design	SM	45,150	0	
Design	STP	454,850	0	
Right of Way	SM	90,300	0	
Right of Way	STP	909,700	0	
	Totals:	1,500,000	0	12,463,000

**Program:** Community Transportation

Program

Primary Work: System Preservation

2013 Election District: 39 Bering Straits/Yukon Delta

Borough/Census Area: Nome

Municipal Planning Org. not identified

(MPO):

Sponsor:

PEB Score: 335

Criteria: Urban and Rural

Functional Class: MAJOR COLLECTOR





Need ID: 26157

Title: Parks Highway Mile Point 195-196 (Milepost 231)

Enhancements **Region:** Northern

Place Name: Northern Region

**Project Description:** Construct dedicated pedestrian facilities at McKinley Village including intersection improvements, a rest area, and trail and pedestrian facility connections. Work includes constructing new Nenana River pedestrian bridges #6027 and #6028 and guardrail/bridge rail transition work at Nenana River Bridge #694.

(MPO):



Phase	Fund	FFY22	FFY23	After2023
Right of Way	NHPP	0	0	
Right of Way	SM	0	0	
Construction	FLAP	2,000,000	0	
Construction	NHPP	14,401,974	0	
Construction	SM	1,159,026	0	
	Totals:	17,561,000	0	0

Program: National Highway System

Primary Work: Transportation Enhancements

2013 Election District: 6 Eielson/Denali/Upper Yukon/Border Region

Borough/Census Area: Denali Borough

Municipal Planning Org. non-MPO

Sponsor:

PEB Score:

Criteria:
Yukon/Border Region

Functional Class: INTERSTATE

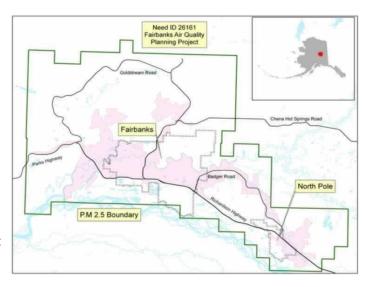


Need ID: 26161

Title: Fairbanks Air Quality Planning Project

Region: Northern Place Name: Fairbanks

Project Description: The goal of this project is to update the local transportation model and EPA mobile source emission model. Fairbanks is a newly designated PM 2.5 non-attainment area and also a CO Maintenance area. An up to date transportation model and EPA mobile source emission model are needed for on-going transportation and air quality planning activities in the community. This project will provide funding to conduct federally mandated Air Quality Conformity Analysis for all long range and short term planning documentation.



Phase	Fund	FFY22	FFY23	After2023
Other / Miscellaneous	CMAQ-F	72,776	72,776	
Other / Miscellaneous	SM	7,224	7,224	
_	Totals:	80,000	80,000	160,000

Program: Required programs and Preventive Maintenance

Primary Work: Congestion

PEB Score:

2013 Election District: 5 Chena Ridge/Airport

Borough/Census Area: Fairbanks North Star Borough

Municipal Planning Org. (MPO):

The programs and Population Sponsor:

PEB Score:

Criteria:

Functional Class: N/A





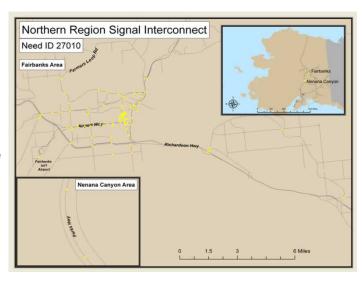
**Need ID: 27010** 

Title: Northern Region Signal Interconnect

Region: Northern

Place Name: Northern Region

Project Description: Improve capabilities of the Northern Region to communicate with signals, allowing for troubleshooting, signal timing modifications, and monitoring at single/multiple location(s). Project will include upgrades at NR Headquarters and incorporate improvements to interconnecting communication systems (for security and reliability), controller upgrades, signal timing plans, and other related items. Provide any related items and Training, Maintenance, and Operational funding as allowed by ITS.



Phase	Fund	FFY22	FFY23	After2023
Construction	CMAQ-F	0	0	
Construction	CMAQ-M	4,548,500	4,548,500	
Construction	SM	451,500	451,500	
	Totals:	5,000,000	5,000,000	0

Program: Required programs and Preventive Maintenance

Primary Work: ITS

PEB Score:

2013 Election District: 60 Fairbanks Areawide

Borough/Census Area: Various Boroughs

Municipal Planning Org. (MPO):





**Need ID: 27049** 

Title: Whitshed Road and Pedestrian Improvements

Region: Northern Place Name: Cordova

**Project Description:** Provide pedestrian accommodations along Whitshed Road from the intersection with the Copper River Highway to the intersection with Orca Inlet

Drive. Approximately .75 miles in length.



Phase	Fund	FFY22	FFY23	After2023
Right of Way	3PF	0	0	
Right of Way	SM	0	0	
Right of Way	STP	0	0	
Utilities	3PF	33,862	0	
Utilities	SM	33,862	0	
Utilities	STP	682,275	0	
	Totals:	749,999	0	9,000,000

**Program:** Community Transportation

Program

Primary Work: New Construction

2013 Election District: 32 Kodiak/Cordova/Seldovia

Borough/Census Area: Valdez-Cordova

Municipal Planning Org. non-MPO

(MPO):

Sponsor: City of Cordova

PEB Score:

Criteria:

Functional Class: MAJOR COLLECTOR





**Need ID: 27524** 

Title: Denali Highway Mile Point 24-25 (Milepost 22) Rock

Creek Bridge Replacement

Region: Northern

Place Name: Northern Region

Project Description: Replace Rock Creek Bridge #0684

on the Denali Highway.



Phase	Fund	FFY22	FFY23	After2023
Construction	AC	0	0	
Construction	ACC	-4,093,650	0	
Construction	SM	0	0	
Construction	STP	4,093,650	0	
	Totals:	0	0	0

Program: Alaska Highway System Sponsor:

Primary Work: Bridge Replacement PEB Score:

**2013 Election District**: 9 Richardson Highway/East **Criteria**:

MatSu

Borough/Census Area: Unorganized Borough Functional Class: MAJOR COLLECTOR

Municipal Planning Org. non-MPO

(MPO):





Need ID: 27525

**Title:** McCarthy Road Mile Point 60-61 (Milepost 27)

Chokosna River Bridge Replacement

Region: Northern

Place Name: Northern Region

**Project Description:** Replace the Chokosna River Bridge #1193 of McCarthy Road, (aka Edgerton Hwy/McCarthy Road). Work may include minor realignment to facilitiate

construction of the new bridge.



Phase	Fund	FFY22	FFY23	After2023
Construction	FLAP	0	0	
Construction	SM	0	0	
Construction	STP	0	0	
	Totals:	0	0	0

Program:	Alaska Highway System	Sponsor:	
Primary Work:	Bridge Replacement	PEB Score:	
2013 Election District:	6 Eielson/Denali/Upper Yukon/Border Region	Criteria:	
Borough/Census Area:	Valdez-Cordova	Functional Class:	MAJOR COLLECTOR
Municipal Planning Org. (MPO):	non-MPO	-	





**Need ID: 27542** 

Title: Chena Hot Springs Road Mile Point 0-6 (Milepost 0

to 6) Rehabilitation Region: Northern Place Name: Fairbanks

Project Description: Rehabilitate Chena Hot Springs

Road.



Phase	Fund	FFY22	FFY23	After2023
Design	ACC	0	0	
Design	STP	0	0	
Construction	AC	0	0	
Construction	ACC	-8,194,000	-5,000,000	
Construction	SM	0	0	
Construction	STP	8,194,000	5,000,000	
Utilities	SM	0	0	
Utilities	STP	0	0	
	Totals:	0	0	

Program: Alaska Highway System Sponsor:
Primary Work: System Preservation PEB Score:
2013 Election District: 4 Western Fairbanks Criteria:
Borough/Census Area: Fairbanks North Star Borough Functional Class: MAJOR COLLECTOR

Municipal Planning Org. (MPO):





**Need ID: 28069** 

Title: Richardson Highway Mile Point 360-361 (Milepost

359) Railroad Grade Separated Facility

Region: Northern Place Name: Fairbanks

**Project Description:** Construct grade-separated facility on the Richardson Highway to improve operations and reduce railroad/vehicle conflicts. Work includes new railroad overpass bridges (#2366 and 2367).



83

Phase	Fund	FFY22	FFY23	After2023
Design	NHPP	0	0	
Design	SM	0	0	
Construction	AC	0	24,284,000	
Construction	SM	0	1,716,000	
Utilities	NHPP	3,736,000	0	
Utilities	SM	264,000	0	
	Totals:	4,000,000	26,000,000	24,284,000

 Program:
 National Highway System
 Sponsor:

 Primary Work:
 New Construction
 PEB Score:

 2013 Election District:
 2 Fairbanks/Wainwright
 Criteria:

 Borough/Census Area:
 Fairbanks North Star Borough
 Functional Class:
 Interstate

 Municipal Planning Org. (MPO):
 non-MPO





**Need ID: 28349** 

Title: Nome Front Street Resurfacing

Region: Northern Place Name: Nome

**Project Description:** Resurface Front Street from Greg Kruschek Avenue to Bering Street; approximately 1.1

miles.



Phase	Fund	FFY22	FFY23	After2023
Design	SM	0	36,120	
Design	STP	0	363,880	
	Totals:	0	400,000	7,100,000

**Program:** Community Transportation

Program

Primary Work: System Preservation

2013 Election District: 39 Bering Straits/Yukon Delta

Borough/Census Area: Nome
Municipal Planning Org. non-MPO

nning Org. nor (MPO): Sponsor:

**PEB Score:** 

Criteria:

Functional Class: Rural Major Collector



Need ID: 28429

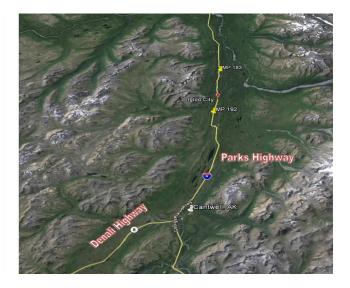
Title: Parks Highway Mile Point 147-157 (Milepost

183-192) Reconstruction **Region:** Northern

Place Name: Northern Region

Project Description: Reconstruct the Parks Highway and

replace the East Fork Chulitna River Bridge #0260.



Phase	Fund	FFY22	FFY23	After2023
Utilities	NHPP	0	467,000	
Utilities	SM	0	33,000	
	Totals:	0	500,000	32,000,000

Program: National Highway System Sponsor: DOT&PF

Primary Work: Reconstruction PEB Score:

2013 Election District: 9 Richardson Highway/East MatSu

Borough/Census Area: Matanuska - Susitna Borough Functional Class: INTERSTATE

Municipal Planning Org. (MPO):





Need ID: 29232

Title: Committed Measures for the Fairbanks SIP

Region: Northern Place Name: Fairbanks

**Project Description:** Funding for transportation projects and programs that are committed and contingency measures listed in the State Implementation Plan (SIP) for the Fairbanks PM2.5 Non-attainment Area, and non-SIP projects that are evaluated and scored by the Fairbanks area CMAQ Project Evaluation Board.

ALASKA DEPARTMENT OF

**ENVIRONMENTAL CONSERVATION** 



18 AAC 50 AIR QUALITY CONTROL

Proposed Regulation Changes Pertaining to:

State Air Quality Control Plan

Phase	Fund	FFY22	FFY23	After2023
Multi-Phase Activity	CMAQ-M	1,922,047	1,960,487	
Multi-Phase Activity	SM	180,095	183,697	
	Totals:	2,102,142	2,144,184	4,000,000

Program: Required programs and Preventive Maintenance

Primary Work: Congestion

2013 Election District: 5 Chena Ridge/Airport

Borough/Census Area: Fairbanks North Star Borough

Municipal Planning Org. (MPO):

PEB Score:

Criteria:

Functional Class: N/A





**Need ID: 29655** 

Title: University Ave Rehabilitation: Wolf Run to DNR BLM

Access

Region: Northern Place Name: Fairbanks

**Project Description:** Widen and reconstruct University Avenue to current standards from Thomas Street to the Chena River, including replacement of University Ave Bridge #0263. This project is associated with NIDs 29656, 33345, and the parent design project NID 3821.



Phase	Fund	FFY22	FFY23	After2023
Construction	AC	0	0	
Construction	ACC	-14,555,200	-14,555,200	
Construction	NHPP	14,555,200	14,555,200	
Construction	SM	0	0	
	Totals:	0	0	0

Program:	National Highway System	Sponsor:	
Primary Work:	System Preservation	PEB Score:	
2013 Election District:	5 Chena Ridge/Airport	Criteria:	
Borough/Census Area:	Fairbanks North Star Borough	Functional Class:	PRINCIPAL ARTERIAL - OTHER
Municipal Planning Org. (MPO):	not identified		





**Need ID: 29656** 

Title: University Ave Rehabilitation: DNR BLM Access to

Rewak Drive
Region: Northern
Place Name: Fairbanks

**Project Description:** Widen and reconstruct University Avenue to current standards from the Chena River to the Parks Highway. This project is associated with NID 29655, 33345, and the parent design project NID 3821.



Phase	Fund	FFY22	FFY23	After2023
Construction	NHPP	0	0	
Construction	SFF	0	0	
Construction	SM	0	0	
	Totals:	0	0	0

Program:	National Highway System	Sponsor:	
Primary Work:	Reconstruction	PEB Score:	
2013 Election District:	5 Chena Ridge/Airport	Criteria:	
Borough/Census Area:	Fairbanks North Star Borough	Functional Class:	PRINCIPAL ARTERIAL - OTHER
Municipal Planning Org. (MPO):	not identified		





Need ID: 29811

Title: Richardson Highway Mile Point 268-343 (Milepost

266-341) Passing Lanes (Delta Jct to Eielson)

Region: Northern Place Name: Various

**Project Description:** Construct passing lanes at various locations on the Richardson Highway to improve safety.



Phase	Fund	FFY22	FFY23	After2023
Design	NHPP	2,802,000	0	
Design	SM	198,000	0	
Construction	NHPP	0	35,619,893	
Construction	SM	0	2,517,037	
Utilities	NHPP	0	467,000	
Utilities	SM	0	33,000	
	Totals:	3,000,000	38,636,930	0

Program: National Highway System Sponsor:

Primary Work: New Construction PEB Score:

**2013 Election District:** 6 Eielson/Denali/Upper Yukon/Border Region Criteria:

Borough/Census Area: Southeast Fairbanks Functional Class: INTERSTATE

Municipal Planning Org. non-MPO

(MPO):





**Need ID: 29812** 

Title: Richardson Highway Mile Point 117-151 (Milepost

115-148) Rehabilitation & Widening

Region: Northern Place Name: Gakona

**Project Description:** Rehabilitate the Richardson Highway including rehabilitation of Gulkana River Bridge #0574. Replace culvert#7129 at Bear Creek with a new bridge #1272. Construction will happen in three stages, under NID 31286, NID 32579, and the parent NID 29812.



Phase	Fund	FFY22	FFY23	After2023
Design	NHPP	467,000	0	
Design	SM	33,000	0	
Right of Way	NHPP	0	0	
Right of Way	SM	0	0	
	Totals:	500,000	0	28,000,000

Program: National Highway System

Primary Work: System Preservation

PEB Score:

Criteria: Yukon/Border Region

Borough/Census Area: Valdez-Cordova

Municipal Planning Org. (MPO):





**Need ID: 29829** 

Title: Steese Expressway / Johansen Expressway

Interchange
Region: Northern
Place Name: Fairbanks

**Project Description:** Construct a grade separated interchange at the intersection of Steese Expressway and Johansen Expressway. Realign adjacent access as necessary to accommodate the selected interchange configuration. Work includes a new bridge.



Phase	Fund	FFY22	FFY23	After2023
Design	NHPP	0	1,819,400	
Design	SM	0	180,600	
Right of Way	NHPP	0	2,729,100	
Right of Way	SM	0	270,900	
	Totals:	0	5,000,000	51,000,000

Program:National Highway SystemSponsor:Primary Work:New ConstructionPEB Score:2013 Election District:2 Fairbanks/WainwrightCriteria:Borough/Census Area:Fairbanks North Star BoroughFunctional Class:PRINCIPAL ARTERIAL - F REEWAY/EXPRESSWAYMunicipal Planning Org. (MPO):non-MPO





**Need ID: 29973** 

Title: Richardson Highway Mile Point 68-84 (Milepost

65-80) Rehabilitation **Region:** Northern

Place Name: Northern Region

**Project Description:** Rehabilitate the Richardson Highway, including bridge rehabilitation to Bridge 570, Squirrel Creek and replacing Tonsina River Bridge #569.



Phase	Fund	FFY22	FFY23	After2023
Utilities	NHPP	0	272,910	
Utilities	SM	0	27,090	
	Totals:	0	300,000	31,600,000

Program: National Highway System

Primary Work: System Preservation

PEB Score:

2013 Election District: 9 Richardson Highway/East MatSu

Borough/Census Area: Various Boroughs

Functional Class: PRINCIPAL ARTERIAL - OTHER

Municipal Planning Org. (MPO):





**Need ID: 30150** 

**Title:** Steese Highway Mile Point 4-6 (Milepost 4.5)

(CHSR) Off-Ramp Bypass Lane

Region: Northern Place Name: Fairbanks

**Project Description:** Construct a bypass lane and retaining wall at the Steese Highway north bound ramp to

Chena Hot Springs Road.



Phase	Fund	FFY22	FFY23	After2023
Construction	NHPP	0	0	
Construction	SM	0	0	
	Totals:	0	0	0

Program:National Highway SystemSponsor:Primary Work:New ConstructionPEB Score:2013 Election District:4 Western FairbanksCriteria:Borough/Census Area:Fairbanks North Star BoroughFunctional Class:PRINCIPAL ARTERIAL - OTHERMunicipal Planning Org. (MPO):non-MPO





**Need ID: 30270** 

**Title:** Dalton Highway Mile Point 120-136 (Milepost 120-135) Reconstruction (Pung Creek to Prospect Creek)

Region: Northern

Place Name: Northern Region

**Project Description:** Reconstruction, including widening, spot repairs and resurfacing of approximately 15 miles of the Dalton Highway. This project is associated with NID 30276 and the parent design project NID 22452.



Phase	Fund	FFY22	FFY23	After2023
	Totals:	0	0	42,200,000

Program:National Highway SystemSponsor:Primary Work:ReconstructionPEB Score:2013 Election District:40 ArcticCriteria:Borough/Census Area:Yukon-KoyukukFunctional Class:PRINCIPAL ARTERIAL - OTHERMunicipal Planning Org.<br/>(MPO):non-MPO





**Need ID: 30276** 

Title: Dalton Highway Mile Point 109-121 (Milepost

109-120) Reconstruction **Region:** Northern

Place Name: Northern Region

**Project Description:** Reconstruction, including widening, spot repairs and resurfacing of approximately 9 miles of the Dalton Highway. This project is associated with NID 30270 and the parent design project NID 22452.



Phase	Fund	FFY22	FFY23	After2023
	Totals:	0	0	30,400,000

Program: National Highway System

Primary Work: Reconstruction

2013 Election District: 6 Eielson/Denali/Upper Yukon/Border Region

Borough/Census Area: Yukon-Koyukuk

Municipal Planning Org. (MPO):

PEB Score:

Criteria: Yukon-Koyukuk

Functional Class: PRINCIPAL ARTERIAL - OTHER



**Need ID: 30278** 

**Title:** Parks Hwy Mile Point 127-139 (Milepost 163-168.5,169.5-174) Rehabilitation, excluding R/R

crossing

Region: Northern

Place Name: Northern Region

**Project Description:** Rehabilitate the Parks Highway to improve drainage and construct passing lanes. This is the first stage of a two stage project designed under parent

Need ID 22331.



Phase	Fund	FFY22	FFY23	After2023
Construction	AC	0	0	
Construction	ACC	-4,000,000	0	
Construction	NHPP	4,000,000	0	
Construction	SM	0	0	
	Totals:	0	0	0

Program:National Highway SystemSponsor:

Primary Work: System Preservation PEB Score:

Borough/Census Area: Matanuska - Susitna Borough Functional Class: INTERSTATE

Municipal Planning Org. non-MPO

(MPO):





**Need ID:** 30280

Title: Alaska Highway Mile Point 12-29 (Milepost

1235-1251) Rehabilitation

Region: Northern

Place Name: Northern Region

**Project Description:** Rehabilitate the Alaska Highway, including repairs to Gardiner Creek Bridge #503 and Ten Mile Creek Bridge #7085 This project is also associated

with NID 22299, the parent design project.



Phase	Fund	FFY22	FFY23	After2023
Construction	AC	12,735,800	0	
Construction	NHPP	12,735,800	0	
Construction	SM	2,528,400	0	
_	Totals:	28,000,000	0	12,735,800

Program:	National Highway System	Sponsor:	
Primary Work:	System Preservation	PEB Score:	
2013 Election District:	6 Eielson/Denali/Upper Yukon/Border Region	Criteria:	
Borough/Census Area:	Southeast Fairbanks	Functional Class:	INTERSTATE
Municipal Planning Org. (MPO):	non-MPO		





Need ID: 30285

Title: Dalton Highway Mile Point 18-26 (Milepost 18-25)

Reconstruction and Bridge Replacement

Region: Northern

Place Name: Northern Region

**Project Description:** Reconstruction, including widening, spot repairs and resurfacing of approximately 7 miles of the Dalton Highway in the Hess Creek Area, including widening and rehabilitation of Hess Creek Bridge #1213.

This project is also associated with 22446.



Phase	Fund	FFY22	FFY23	After2023
	Totals:	0	0	0

Program:National Highway SystemSponsor:Primary Work:ReconstructionPEB Score:2013 Election District:6 Eielson/Denali/Upper Yukon/Border RegionCriteria:Borough/Census Area:Yukon-KoyukukFunctional Class:PRINCIPAL ARTERIAL - OTHERMunicipal Planning Org. (MPO):non-MPO





**Need ID: 30369** 

Title: Northern Region ADA Reconnaissance and

Improvements **Region:** Northern

Place Name: Northern Region

**Project Description:** This project will design and construct improvements recommended by the Northern

Region ADA Reconnaissance Study.



Phase	Fund	FFY22	FFY23	After2023
Multi-Phase Activity	SM	198,660	158,025	
Multi-Phase Activity	STP	2,001,340	1,591,975	
	Totals:	2,200,000	1,750,000	4,500,000

Program: Required programs and

Preventive Maintenance

Primary Work: Reconstruction

2013 Election District: 93 Northern Region

Borough/Census Area: Various Boroughs

Municipal Planning Org. non-MPO

(MPO):

Sponsor:

PEB Score:

Criteria:

Functional Class: N/A



**Need ID: 30429** 

Title: Tok Cutoff Mile Point 37-50 (Milepost 38-50)

Rehabilitation Region: Northern

Place Name: Chistochina

**Project Description:** Rehabilitate the Tok Cutoff. Improvements will include drainage, embankment stabilization and rebuilding the pavement structure. Bridge rail upgrades and deck repairs to Indian River Bridge #0651.



Phase	Fund	FFY22	FFY23	After2023
Construction	ACC	0	0	
Construction	NHPP	0	0	
	Totals:	0	0	0

Program: National Highway System Sponsor:
Primary Work: Reconstruction PEB Score:

2013 Election District: 6 Eielson/Denali/Upper Yukon/Border Region

Borough/Census Area: Valdez-Cordova Functional Class: INTERSTATE

Municipal Planning Org. (MPO):





**Need ID: 30995** 

Title: Parks Highway Mile Post 206-209 Reconstruction

Region: Northern

Place Name: Northern Region

**Project Description:** Reconstruct the Parks Highway to address substandard geometry with crash history. Work includes replacement of Pass Creek Bridge #293.



Phase	Fund	FFY22	FFY23	After2023
Design	NHPP	0	560,400	
Design	SM	0	39,600	
Utilities	NHPP	0	186,800	
Utilities	SM	0	13,200	
_	Totals:	0	800,000	16,000,000

Program: National Highway System Sponsor:
Primary Work: Reconstruction PEB Score:

2013 Election District: 6 Eielson/Denali/Upper Yukon/Border Region

Borough/Census Area: Denali Borough Functional Class: INTERSTATE

Municipal Planning Org. (MPO):





Need ID: 30998

Title: Elliott Highway Milepost 51-63 Rehabilitation

Region: Northern

Place Name: Northern Region

**Project Description:** Rehabilitate the Elliott Highway from MP 51-MP 63, including the Tolovana Bridge #440. Some segments may require construction of a new alignment and major rehabilitation (MP 52-55). Work includes resurfacing, roadside hardware, drainage improvements, and utilities.



Phase	Fund	FFY22	FFY23	After2023
Design	NHPP	0	0	
Design	SM	0	0	
Construction	NHFP	0	27,291,000	
Construction	SM	0	2,709,000	
Utilities	NHPP	90,970	0	
Utilities	SM	9,030	0	
	Totals:	100,000	30,000,000	27,291,000

Program:	National Highway System	Sponsor:	
Primary Work:	Reconstruction	PEB Score:	
2013 Election District:	6 Eielson/Denali/Upper Yukon/Border Region	Criteria:	
Borough/Census Area:	Unorganized Borough	Functional Class:	PRINCIPAL ARTERIAL - OTHER
Municipal Planning Org. (MPO):	not identified	_	





**Need ID: 31278** 

Title: Parks Highway Little Goldstream Creek Bridge

Replacement
Region: Northern
Place Name: Nenana

**Project Description:** Reconstruct the Little Goldstream Creek Bridge, this project is being designed under NID

22335.



Phase	Fund	FFY22	FFY23	After2023
Construction	NHPP	0	0	
Construction	SM	0	0	
	Totals:	0	0	0

 Program:
 National Highway System
 Sponsor:

 Primary Work:
 Reconstruction
 PEB Score:

 2013 Election District:
 6 Eielson/Denali/Upper Yukon/Border Region
 Criteria:

 Borough/Census Area:
 Unorganized Borough
 Functional Class:
 INTERSTATE

 Municipal Planning Org. (MPO):
 non-MPO





Need ID: 31286

**Title:** Richardson Highway Mile Point 139-151 Milepost 137-148 Rehabilitation and Widening (Stage I of III)

Region: Northern Place Name: Gakona

**Project Description:** Rehabilitate the Richardson Highway, including repairs to Sourdough Creek Bridge #575. This project will be constructed in three segements, under NID 31286 NID 32579 and the parent NID 29812.



Phase	Fund	FFY22	FFY23	After2023
Construction	AC	0	0	
Construction	ACC	-9,999,330	-9,999,330	
Construction	NHPP	9,999,330	9,999,330	
Construction	SM	0	0	
	Totals:	0	0	0

Program: National Highway System

Primary Work: Reconstruction

PEB Score:

2013 Election District: 6 Eielson/Denali/Upper Yukon/Border Region

Borough/Census Area: Unorganized Borough

Municipal Planning Org. (MPO):

Mational Highway System

Sponsor:

PEB Score:

Criteria:

Yukon/Border Region

Functional Class: MINOR ARTERIAL





Need ID: 31596

Title: Winter Trail Marking

Region: Northern Place Name: Various

**Project Description:** Mark overland winter trails in Northern and Central Region with semi-permanent trail markers. Trail markers will ensure winter travelers can safely journey between communities in the area.



Phase	Fund	FFY22	FFY23	After2023
Design	SM	9,030	9,030	
Design	STP	90,970	90,970	
Construction	SM	67,725	81,270	
Construction	STP	682,275	818,730	
	Totals:	850,000	1,000,000	1,700,000

Program: Required programs and Preventive Maintenance

Primary Work: Other PEB Score:

2013 Election District: 99 Statewide Criteria:

Borough/Census Area: Various Boroughs Functional Class: N/A

Municipal Planning Org. not identified

(MPO):



Need ID: 31656

Title: Chena Pump Road Bike and Pedestrian Facility

Rehabilitation
Region: Northern
Place Name: Fairbanks

**Project Description:** Rehabilitate the existing Chena Pump Road bicycle path between Dartmouth Drive and the Pump House Restaurant. Improvements include widening Chena Pump Road shoulders between the Pump House Restaurant and Grebe Drive, drainage and roadside





Phase	Fund	FFY22	FFY23	After2023
Construction	CMAQ-M	0	0	
Construction	SM	0	0	
	Totals:	0	0	0

Program: Trails and Recreational Access

for Alaska

Primary Work: System Preservation

**2013 Election District:** 5 Chena Ridge/Airport

Borough/Census Area: Fairbanks North Star Borough

Municipal Planning Org. FAST

(MPO):

Sponsor:

**PEB Score:** 

Criteria:

Functional Class: MINOR COLLECTOR





**Need ID: 31878** 

Title: Fairbanks North Pole Serious Statewide

Implementation Plan Region: Northern Place Name: Fairbanks

**Project Description:** The Fairbanks/North Pole Serious Statewide Implementation Plan will focus on the completion, submission, ensuring EPA approvability and implementation of the Fairbanks/North Pole Serious Statewide Implementation Plan (SIP). This includes the development of a mobile source emission budget for the nonattainment area and FAST to ensure that the area remains eligible for federal highway funds.



Sponsor:

**PEB Score:** 

Phase	Fund	FFY22	FFY23	After2023
Other / Miscellaneous	SM	76,755	0	
Other / Miscellaneous	STP	773,245	0	
	Totals:	850,000	0	0

Program: Required programs and

Preventive Maintenance

Primary Work: Planning

**2013 Election District:** 60 Fairbanks Areawide **Criteria:** 

Borough/Census Area: Fairbanks North Star Borough Functional Class: N/A

Municipal Planning Org. non-MPO

(MPO):





Need ID: 32018

Title: Glenn Highway Milepost 158-172 Reconstruction

Region: Northern

Place Name: Lake Louise

Project Description: Rehabilitate Glenn Highway from

MP 158-172.



Phase	Fund	FFY22	FFY23	After2023
Design	NHPP	0	773,245	
Design	SM	0	76,755	
	Totals:	0	850,000	25,100,000

Program: National Highway System Sponsor:
Primary Work: Reconstruction PEB Score:

2013 Election District: 9 Richardson Highway/East MatSu

Borough/Census Area: Unorganized Borough Functional Class: PRINCIPAL ARTERIAL - OTHER

Municipal Planning Org. (MPO):



Need ID: 32020

Title: Tok Cutoff Highway Milepost 0-8 Reconstruction

Region: Northern Place Name: Gakona

**Project Description:** Reconstruct the Tok Cutoff Highway MP 0-8. Due to a permafrost rich foundation Perform extensive ditchline and drainage improvements



Phase	Fund	FFY22	FFY23	After2023
Design	NHPP	326,900	233,500	
Design	SM	23,100	16,500	
	Totals:	350,000	250,000	8,640,000

Program: National Highway System Sponsor:

Primary Work: Reconstruction PEB Score:

**2013 Election District**: 6 Eielson/Denali/Upper Criteria:

Yukon/Border Region

Borough/Census Area: Valdez-Cordova Functional Class:

Municipal Planning Org. non-MPO

(MPO):





Need ID: 32021

Title: Tok Cutoff Milepost 8-22 Rehabilitation

Region: Northern Place Name: Tok

Project Description: Tok Cutoff Milepost 8-22

Rehabilitation. Bridge #1250.



Phase	Fund	FFY22	FFY23	After2023
Design	NHPP	0	887,300	
Design	SM	0	62,700	
	Totals:	0	950,000	31,500,000

Program: National Highway System Sponsor:
Primary Work: Reconstruction PEB Score:

2013 Election District: 6 Eielson/Denali/Upper Yukon/Border Region

Borough/Census Area: Unorganized Borough Functional Class:

Municipal Planning Org. (MPO):





Need ID: 32022

Title: Tok Cutoff Milepost 76-91 Rehabilitation

Region: Northern Place Name: Gakona

Project Description: Tok Cutoff Milepost 76-91

Rehabilitation



Phase	Fund	FFY22	FFY23	After2023
Design	NHPP	0	887,300	
Design	SM	0	62,700	
	Totals:	0	950,000	41,600,000

Program: National Highway System Sponsor:
Primary Work: Reconstruction PEB Score:

2013 Election District: 6 Eielson/Denali/Upper Yukon/Border Region

Borough/Census Area: Unorganized Borough Functional Class:

Municipal Planning Org. (MPO):





Need ID: 32038

Title: Cordova Center Pedestrian Connector

Region: Northern Place Name: Cordova

**Project Description:** The purpose of this project is to provide connectivity and a safe walking route from the harbor retail district to Main Street via the Cordova Center.



Phase	Fund	FFY22	FFY23	After2023
Design	3PF	0	0	
Design	TAP	0	0	
Construction	3PF	0	0	
Construction	TAP	0	0	
	Totals:	0	0	0

Program: Transportation Alternatives Sponsor: Cordova, City of

Program

Primary Work: New Construction PEB Score:

**2013 Election District**: 32 Kodiak/Cordova/Seldovia Criteria:

Borough/Census Area: Valdez-Cordova Functional Class: MAJOR COLLECTOR

Municipal Planning Org. non-MPO





Need ID: 32078

Title: Growden Park Accessibility Improvements

Region: Northern Place Name: Fairbanks

**Project Description:** Construct a new bicycle and pedestrian path through Borough parks that will provide ADA access to facilities, connect the parks to existing sidewalks, and provide a route between larger facilities.



Phase	Fund	FFY22	FFY23	After2023
Design	3PF	0	0	
Design	TAP	0	0	
Construction	3PF	0	0	
Construction	TAP	0	0	
	Totals:	0	0	0

Program: Transportation Alternatives Sponsor:
Program

Primary Work: Safety PEB Score:

2013 Election District: 1 Downtown Fairbanks Criteria:
Borough/Census Area: Fairbanks North Star Borough Functional Class:

Municipal Planning Org. FAST



Need ID: 32099

Title: Nenana Bridge Project

Region: Northern Place Name: Nenana

**Project Description:** This project will construct two permanent fixed bridges across the Nenana River and the Nenana Slough. The project will complete a larger project to provide year round connection between 10th Avenue and Totchaket Road. This is a BUILD grant (Better Utilizing Investments to Leverage Development / BUILD Transportation Discretionary Grant).



Phase	Fund	FFY22	FFY23	After2023
Multi-Phase Activity	BUILD	0	0	
	Totals:	0	0	0

Program:	Required programs and Preventive Maintenance	Sponsor:	
Primary Work:	New Bridge Access	PEB Score:	
2013 Election District:	6 Eielson/Denali/Upper Yukon/Border Region	Criteria:	
Borough/Census Area:	Unorganized Borough	Functional Class:	
Municipal Planning Org. (MPO):	not identified		



Need ID: 32218

Title: Prince William Sound Area Transportation Plan

Update

Region: Northern Place Name: Various

Project Description: Update the 2001 Prince William

Sound Area Transportation Plan



Phase	Fund	FFY22	FFY23	After2023
Other / Miscellaneous	PLNG	0	320,000	
Other / Miscellaneous	SM	0	80,000	
	Totals:	0	400,000	0

Program: Required programs and

Preventive Maintenance

Primary Work: Planning

2013 Election District: 9 Richardson Highway/East

MatSu

Borough/Census Area: Valdez-Cordova

Municipal Planning Org. not identified

(MPO):

Sponsor:

PEB Score:

Criteria:

Functional Class: N/A



Need ID: 32219

Title: Northern Region ITS

Region: Northern Place Name: Various

Project Description: Purchase, install, repair, replace, redeploy, operate, and maintain, as allowed by ITS regulations, traffic signal, traveler, information, traffic incident management and illumination, and other Intelligent Transportation Systems (ITS) equipment activities and provide for equipment operations and management training activities, improving operations such as remote operation of traffic signals, provide traveler information via changeable message signs and 511, and energy/cost saving in roadway illumination.



Phase	Fund	FFY22	FFY23	After2023
Multi-Phase Activity	NHPP	302,075	181,940	
Multi-Phase Activity	SM	45,150	18,060	
Multi-Phase Activity	STP	152,775	0	
	Totals:	500,000	200,000	500,000

Program:<br/>Preventive MaintenanceSponsor:<br/>Preventive MaintenancePrimary Work:ITSPEB Score:2013 Election District:93 Northern RegionCriteria:Borough/Census Area:Various BoroughsFunctional Class:N/AMunicipal Planning Org.<br/>(MPO):not identified





Need ID: 32220

Title: Steese Expressway Milepost 2-5 Resurfacing

Region: Northern Place Name: Fairbanks

**Project Description:** Resurface the Steese Expressway from the intersection with Farmer's loop Road up to and including the Chena Hot Springs Road interchange.



Phase	Fund	FFY22	FFY23	After2023
Design	NHPP	363,880	258,355	
Design	SM	36,120	25,645	
Utilities	NHPP	0	467,000	
Utilities	SM	0	33,000	
_	Totals:	400,000	784,000	10,500,000

Program:	National Highway System	Sponsor:	
Primary Work:	New Bridge Access	PEB Score:	
2013 Election District:	2 Fairbanks/Wainwright	Criteria:	
Borough/Census Area:	Fairbanks North Star Borough	Functional Class:	PRINCIPAL ARTERIAL - OTHER
Municipal Planning Org. (MPO):	not identified		



**Need ID: 32359** 

Title: Ruby Slough Road

Region: Northern Place Name: Ruby

**Project Description:** Reconstruct and rehabilitate Ruby Slough Road from Ruby Slough to Ruby-Poorman Road. Work includes road rehabilitation, drainage improvements and roadside hardware.



Phase	Fund	FFY22	FFY23	After2023
Design	3PF	31,605	9,030	
Design	SM	100,000	0	
Design	STP	318,395	90,970	
Right of Way	3PF	0	18,060	
Right of Way	STP	0	181,940	
	Totals:	450,000	300,000	7,000,000

Program:	Community Transportation Program	Sponsor:	
Primary Work:	Reconstruction	PEB Score:	
2013 Election District:	39 Bering Straits/Yukon Delta	Criteria:	
Borough/Census Area:	Yukon-Koyukuk	Functional Class:	
Municipal Planning Org. (MPO):	non-MPO		



Need ID: 32360

Title: Fort Yukon City Streets Rehabilitation

Region: Northern Place Name: Fort Yukon

**Project Description:** Resurface and clear vegetation on 11 miles of City streets, including roadside hardware and drainage improvements. Apply palliative to 15 miles of City streets. The funding will be transferred to Western Federal Lands Highways Tribal Transportation to administer this project.



Phase	Fund	FFY22	FFY23	After2023
Multi-Phase Activity	3PF	32,508	0	
Multi-Phase Activity	STP	327,492	0	
	Totals:	360,000	0	0

Program:	Community Transportation Program	Sponsor:	
Primary Work:	Reconstruction	PEB Score:	
2013 Election District:	6 Eielson/Denali/Upper Yukon/Border Region	Criteria:	
Borough/Census Area:	Yukon-Koyukuk	Functional Class:	
Municipal Planning Org. (MPO):	non-MPO		



Need ID: 32378

Title: Cordova Second Street Reconstruction

Region: Northern Place Name: Cordova

**Project Description:** Reconstruction Second Street in Cordova. Work includes drainage, utilities, roadside

hardware and ADA improvements.



Phase	Fund	FFY22	FFY23	After2023
Design	3PF	129,258	0	
Design	STP	730,742	0	
	Totals:	860,000	0	6,350,000

**Program:** Community Transportation

Program

Primary Work: Reconstruction

2013 Election District: 32 Kodiak/Cordova/Seldovia

Municipal Planning Org. non-MPO

(MDC)

(MPO):

Borough/Census Area: Valdez-Cordova

Sponsor:

**PEB Score:** 

Criteria:

Functional Class: LOCAL





Need ID: 32519

Title: Healy Spur Road Rehabilitation

Region: Northern Place Name: Healy

**Project Description:** Rehabilitate Healy Spur Road in Healy. Work Includes widening to add shoulders and

improving drainage.



Phase	Fund	FFY22	FFY23	After2023
Design	3PF	0	7,224	
Design	STP	0	72,776	
Construction	3PF	0	144,480	
Construction	STP	0	1,455,520	
	Totals:	0	1,680,000	0

**Program:** Community Transportation

Program

**Primary Work:** Transportation Enhancements

2013 Election District: 6 Eielson/Denali/Upper

Yukon/Border Region

Borough/Census Area: Denali Borough

Municipal Planning Org. non-MPO







**Need ID: 32559** 

Title: Kiana Community Wide Roadway & Drainage

Improvements
Region: Northern
Place Name: Kiana

**Project Description:** Construct drainage improvements within the City of Kiana. This project includes roadside hardware, drainage improvements, roadwork, and utilities. The funding will be transferred to Bureau of Indian Affairs (BIA) to administer this project.



Phase	Fund	FFY22	FFY23	After2023
Multi-Phase Activity	SM	0	114,397	
Multi-Phase Activity	STP	0	1,381,241	
	Totals:	0	1,495,638	0

**Program:** Community Transportation

Program

Primary Work: Reconstruction

2013 Election District: 40 Arctic

Borough/Census Area: Northwest Arctic Borough

Municipal Planning Org. non-MPO

(MPO):

Sponsor:

**PEB Score:** 

Criteria:

**Functional Class:** 



Need ID: 32579

Title: Richardson Highway Mile Point 131-141 (Milepost

128-138) Rehabilitation (Stage II of III)

Region: Northern Place Name: Gulkana

**Project Description:** Rehabilitate the Richardson Highway. This project will be constructed in three

segments, under NID 31286, this NID and the parent NID

29812.



Phase	Fund	FFY22	FFY23	After2023
Construction	AC	0	22,742,500	
Construction	SM	0	2,257,500	
	Totals:	0	25,000,000	22,742,500

Program: National Highway System Sponsor:

Primary Work: Reconstruction PEB Score:

**2013 Election District:** 9 Richardson Highway/East **Criteria:** 

MatSu

Borough/Census Area: Unorganized Borough Functional Class: MINOR ARTERIAL

Municipal Planning Org. non-MPO





Need ID: 32580

Title: Richardson Highway MP 233 Bear Creek Bridge

#0593 Replacement Region: Northern Place Name: Various

**Project Description:** Reconstruct the Richardson Highway between MP232 and 234.5, and replace the Bear Creek Bridge #0593. This work will also include drainage improvements, roadside hardware and utilitities. Project is associated with work under the Richardson Hwy MP 206-233 PEL Study 0A23023/NFHWY00508, which was initiated under STIP Need ID 31597, Statewide Planning and Environmental Linkages Program.



Phase	Fund	FFY22	FFY23	After2023
Design	NHPP	398,449	0	
Design	SM	39,551	0	
Construction	SFF	0	18,680,000	
Construction	SM	0	1,320,000	
Utilities	AC	0	409,365	
Utilities	SM	0	40,635	
	Totals:	438,000	20,450,000	0

Program:	National Highway System	Sponsor:	
Primary Work:	Reconstruction	PEB Score:	
2013 Election District:	6 Eielson/Denali/Upper Yukon/Border Region	Criteria:	
Borough/Census Area:	Unorganized Borough	Functional Class:	MINOR ARTERIAL
Municipal Planning Org. (MPO):	non-MPO	_	





**Need ID:** 33041

Title: City of Fairbanks 5th Avenue Sidewalk

Improvements
Region: Northern
Place Name: Fairbanks

**Project Description:** Improve drainage, ADA compliant pedestrian facilities, shoulders for cyclists, and wayfinding.



Phase	Fund	FFY22	FFY23	After2023
Construction	3PF	0	45,150	
Construction	TAP	0	454,850	
	Totals:	0	500,000	0

**Program:** Transportation Alternatives

Program

Primary Work: Reconstruction

**2013 Election District:** 2 Fairbanks/Wainwright

Borough/Census Area: Fairbanks North Star Borough

Municipal Planning Org. not identified

(MPO):

Sponsor:

**PEB Score:** 

Criteria:

Functional Class: N/A



**Need ID: 33240** 

Title: Dalton Highway MP 190 Hammond River Bridge

Region: Northern
Place Name: Coldfoot

**Project Description:** Rehabilitate the Dalton Highway between MP 190 and 191 and replace the Hammond River Bridge No. 1336. Project includes construction of a new river access pullout, bridge work, drainage improvements and roadside hardware.



Phase	Fund	FFY22	FFY23	After2023
Design	NHPP	545,820	0	
Design	SM	54,180	0	
	Totals:	600,000	0	12,700,000

Program:National Highway SystemSponsor:Primary Work:Bridge ReplacementPEB Score:2013 Election District:40 ArcticCriteria:Borough/Census Area:Unorganized BoroughFunctional Class:PRINCIPAL ARTERIAL - OTHERMunicipal Planning Org. (MPO):non-MPO



Need ID: 33241

Title: Kotzebue Cape Blossom Road Stage 2

Region: Northern Place Name: Kotzebue

**Project Description:** Construct Stage II of the road from Kotzebue to Cape Blossom. Work includes extending the road from Sadie Creek to Cape Blossom and a new bridge over Sadie Creek (1596). This is the final stage of construction of this project and is associated with NID 18634, which constructed the road from Kotzebue to Sadie Creek.



Phase	Fund	FFY22	FFY23	After2023
Construction	3PF	0	4,822,727	
Construction	AC	0	20,923,099	
Construction	EMRK	0	27,662,000	
	Totals:	0	53,407,826	20,923,099

**Program:** Community Transportation

Program

Primary Work: New Construction

**2013 Election District:** 40 Arctic

Borough/Census Area: Northwest Arctic Borough

Municipal Planning Org. non-MPO

(MPO):

Sponsor:

PEB Score:
Criteria:
Functional Class: MINOR COLLECTOR



Need ID: 33248

Title: Shishmaref Sanitation Road Erosion Control

Region: Northern

Place Name: Shishmaref

**Project Description:** Repair damaged sections of the Shishmaref Sanitation Road and construct erosion control features, including drainage improvements and roadside

hardware.



Phase	Fund	FFY22	FFY23	After2023
Design	3PF	8,127	4,515	
Design	EMRK	163,746	90,970	
Design	SM	8,127	4,515	
Construction	3PF	0	308,673	
Construction	EMRK	0	3,391,304	
Construction	SM	0	308,674	
Construction	STP	0	2,827,980	
	Totals:	180,000	6,936,631	0

Program: Required programs and

Preventive Maintenance

Primary Work: System Preservation

**2013 Election District:** 39 Bering Straits/Yukon Delta

Borough/Census Area: Unorganized Borough

Municipal Planning Org. not identified

(MPO):

Sponsor:

PEB Score:

Criteria:

Functional Class: N/A



**Need ID: 33278** 

Title: Burma Pit Road Little Tonsina Bridge Replacement

Region: Northern Place Name: Tonsina

**Project Description:** Replace the Little Tonsina Bridge on Burma Pit Road near MP 74.2 of the Richardson Highway.



Phase	Fund	FFY22	FFY23	After2023
Design	OSF	0	0	
Construction	OSF	700,000	0	
	Totals:	700,000	0	0

**Program:** Community Transportation Sponsor: Program

Primary Work: Bridge Replacement PEB Score:

**2013 Election District**: 9 Richardson Highway/East **Criteria**:

MatSu

Borough/Census Area: Unorganized Borough Functional Class: LOCAL

Municipal Planning Org. not identified



**Need ID: 33339** 

Title: Interior Alaska Area Transportation Plan

Region: Northern Place Name: Various

Project Description: Update the Interior Alaska Area

Transportation Plan



Phase	Fund	FFY22	FFY23	After2023
Other / Miscellaneous	PLNG	400,000	0	
Other / Miscellaneous	SM	100,000	0	
	Totals:	500,000	0	0

**Program:** Community Transportation Sponsor:

Program

Primary Work: Planning PEB Score:

**2013 Election District:** 93 Northern Region **Criteria:** 

Borough/Census Area: Various Boroughs Functional Class:

Municipal Planning Org. non-MPO





**Need ID: 33340** 

Title: Alaska Highway Passing Lanes Stage 1

Region: Northern Place Name: Tok

**Project Description:** Construct passing lanes at variious locations on the Alaska Highway east of Tok between MP 1280 and MP 1300. This is the first stae of a two-stage project, designed under parent design Need ID 22315.



Phase	Fund	FFY22	FFY23	After2023
Construction	NHPP	5,455,800	0	
Construction	SM	544,200	0	
	Totals:	6,000,000	0	0

Primary Work: Safety PEB Score:

2013 Election District: 6 Eielson/Denali/Upper Yukon/Border Region

Borough/Census Area: Unorganized Borough Functional Class: INTERSTATE

Municipal Planning Org. non-MPO



**Need ID: 33345** 

Title: University Avenue Segment 2B Airport Way to

Mitchell Expressway Phase 1

Region: Northern Place Name: Fairbanks

**Project Description:** Construct advanced utility relocations from Airport Way to the Mitchell Expressway. Reconstruct utility improvements on Davis Road. Work will include utilities, intersection improvements, road widening, sidewalks, lighting, and drainage improvements. This project is associated with Need IDs 29656, 31155,31577, 31578 and the parent design project Need ID 3821.



Phase	Fund	FFY22	FFY23	After2023
Construction	NHPP	9,551,850	0	
Construction	SM	948,150	0	
	Totals:	10,500,000	0	0

Program:	National Highway System	Sponsor:	
Primary Work:	Reconstruction	PEB Score:	
2013 Election District:	2 Fairbanks/Wainwright	Criteria:	
Borough/Census Area:	Fairbanks North Star Borough	Functional Class:	PRINCIPAL ARTERIAL - OTHER
Municipal Planning Org. (MPO):	non-MPO		





Need ID: 33420

Title: Richardson Highway MP 214-218 Reconstruction

Region: Northern

Place Name: Delta Junction

**Project Description:** Replace Upper Miller Creek Bridge #581, Lower Miller Creek Bridge #582, and Castner Creek Bridge #583 and reconstruct the Richardson Highway from MP 214-218. Work includes roadside hardware, utilities,

and draiange improvements.



Phase	Fund	FFY22	FFY23	After2023
Design	NHPP	0	1,120,800	
Design	OSF	1,200,000	0	
Design	SM	0	79,200	
Utilities	NHPP	0	93,400	
Utilities	SM	0	6,600	
	Totals:	1,200,000	1,300,000	30,000,000

Program:	National Highway System	Sponsor:	
Primary Work:	Bridge Replacement	PEB Score:	
2013 Election District:	9 Richardson Highway/East MatSu	Criteria:	
Borough/Census Area:	Unorganized Borough	Functional Class:	MINOR ARTERIAL
Municipal Planning Org. (MPO):	not identified		





Need ID: 33599

Title: Chena Hot Springs Road MP 6-13 Rehabilitation

Region: Northern Place Name: Fairbanks

**Project Description:** Rehabilitate Chena Hot Springs Road between MP 6-13. Work includes roadside hardware, drainage improvements, utilities and bridge

repairs to bridge #270.



Phase	Fund	FFY22	FFY23	After2023
Design	SM	0	63,210	
Design	STP	0	636,790	
	Totals:	0	700,000	13,597,000

Program: Alaska Highway System Sponsor:

Primary Work: Reconstruction PEB Score:

**2013 Election District**: 60 Fairbanks Areawide **Criteria**:

Borough/Census Area: Fairbanks North Star Borough Functional Class: MAJOR COLLECTOR

Municipal Planning Org. non-MPO



**Need ID: 33600** 

Title: Elliott Highway MP 12-19 Rehabilitation

Region: Northern

Place Name: Northern Region

**Project Description:** Rehabilitate Elliott Highway between MP 12-18.5. Work will include pavement preservation, roadside hardware, drainage improvements, utilities, and

bridge work.



Phase	Fund	FFY22	FFY23	After2023
Design	NHPP	0	454,850	
Design	SM	0	45,150	
	Totals:	0	500,000	17,975,000

Program:National Highway SystemSponsor:Primary Work:System PreservationPEB Score:2013 Election District:Criteria:Borough/Census Area:Fairbanks North Star BoroughFunctional Class:PRINCIPAL ARTERIAL - OTHERMunicipal Planning Org. (MPO):non-MPO



Need ID: 33601

Title: Elliott Highway MP 63-73 Rehabilitation

Region: Northern

Place Name: Northern Region

**Project Description:** Rehabilitate Elliott Highway between MP 63-73. Work will include pavement preservation, roadside hardware, drainage improvements, utilities, and

bridge work.



Phase	Fund	FFY22	FFY23	After2023
Construction	NHPP	0	545,820	
Construction	SM	0	54,180	
	Totals:	0	600,000	25,650,000

Program:National Highway SystemSponsor:Primary Work:System PreservationPEB Score:2013 Election District:Criteria:Borough/Census Area:Unorganized BoroughFunctional Class:PRINCIPAL ARTERIAL - OTHERMunicipal Planning Org. (MPO):non-MPO





Need ID: 33720

**Title:** Richardson Highway MP 275-295 Rehabilitation

Region: Northern

Place Name: Delta Junction

Project Description: Rehabilitate the Richardson

Highway from milepost 275 to 295. Work includes roadside

hardware, drainage improvements and bridge work at

Bridge #525 (Shaw Creek).



Phase	Fund	FFY22	FFY23	After2023
Design	NHPP	1,120,800	0	
Design	SM	79,200	0	
	Totals:	1,200,000	0	33,000,000

Program: National Highway System Sponsor:
Primary Work: System Preservation PEB Score:
2013 Election District: 9 Richardson Highway/East MatSu

Borough/Census Area: Unorganized Borough Functional Class: INTERSTATE

Municipal Planning Org. (MPO):





Need ID: 33824

Title: Alaska Highway, Johnson River Bridge Replacement

Region: Northern

Place Name: Delta Junction

**Project Description:** Replace the Johnson River Bridge #518 (MP 1380) on the Alaska Highway. Project includes

reconstruction, roadside hardware, drainage

improvements, and utilties.



Phase	Fund	FFY22	FFY23	After2023
Design	NHPP	0	934,000	
Design	OSF	2,500,000	0	
Design	SM	0	66,000	
Utilities	NHPP	0	93,400	
Utilities	SM	0	6,600	
	Totals:	2,500,000	1,100,000	37,000,000

Program:	National Highway System	Sponsor:	
Primary Work:	Bridge Replacement	PEB Score:	
2013 Election District:	9 Richardson Highway/East MatSu	Criteria:	
Borough/Census Area:	Unorganized Borough	Functional Class:	INTERSTATE
Municipal Planning Org. (MPO):	non-MPO		





Need ID: 33863

Title: FAST Planning Carbon Reduction Program

Allocation

Region: Northern Place Name: Fairbanks

**Project Description:** For projects that support the reduction of transportation emissions, includes: evaluations, plans and the design and construction of projects in accordance with 23 USC ?175, within the FAST Planning MPO.



Phase	Fund	FFY22	FFY23	After2023
Multi-Phase Activity	3PF	82,989	85,267	
Multi-Phase Activity	CRP	836,051	859,000	
	Totals:	919,040	944,267	2,000,000

**Program:** Required programs and Sponsor:

Preventive Maintenance

Primary Work: Congestion PEB Score:

2013 Election District: 60 Fairbanks Areawide Criteria:

Borough/Census Area: Fairbanks North Star Borough Functional Class: N/A

Municipal Planning Org. FAST



Need ID: 33864

Title: FAST Planning TA Allocation

Region: Northern Place Name: Fairbanks

**Project Description:** FAST Planning Transportation Alternatives Program Allocation. See FAST Planning's TIP

for projects.



**Sponsor:** 

Phase	Fund	FFY22	FFY23	After2023
Multi-Phase Activity	3PF	45,547	46,654	
Multi-Phase Activity	TAP	458,852	470,000	
	Totals:	504,399	516,654	1,200,000

Program: Required programs and

Preventive Maintenance

Primary Work: New Construction PEB Score:

2013 Election District: 60 Fairbanks Areawide Criteria:

Borough/Census Area: Fairbanks North Star Borough Functional Class: N/A

Municipal Planning Org. FAST



**Need ID: 33973** 

Title: ASTAR PEL - Triangle Community Road Corridor

Region: Northern Place Name: Atqasuk

**Project Description:** The purpose of this PEL study is to evaluate the feasibility of an all-season gravel road and utility corridor between Utqiagvik, Atqasuk, and

Wainwright.



Phase	Fund	FFY22	FFY23	After2023
Other / Miscellaneous	3PF	0	79,601	
Other / Miscellaneous	SM	0	79,778	
Other / Miscellaneous	STP	0	1,605,621	
	Totals:	0	1,765,000	3,494,000

Program: Alaska Highway System Sponsor:
Primary Work: Planning PEB Score:
2013 Election District: 40 Arctic Criteria:
Borough/Census Area: Northwest Arctic Borough Functional Class: N/A

Municipal Planning Org. (MPO):





Need ID: 33977

Title: Emmonak Port Phase II

Region: Northern Place Name: Emmonak

**Project Description:** Completion of Phase II of the Lower Yukon River Region Port and Road Renovation Project, to

construct the ramp for the Port.



Phase	Fund	FFY22	FFY23	After2023
Construction	OSF	9,400,000	0	
	Totals:	9,400,000	0	0

Program: Required programs and Preventive Maintenance

Other PEB Score:

2013 Election District: 39 Bering Straits/Yukon Delta

Borough/Census Area: Unorganized Borough

Municipal Planning Org. not identified



# Southcoast Region Projects

The projects in this section are grouped alphabetically by place name then numerically by need ID number. If you have questions about projects in this section, please contact the Southcoast Region Planner: Marie Heidemann

Phone: (907) 465-4477 Email: marie.heidemann@alaska.gov

Need ID: 2152

**Title:** Haines Highway Reconstruction, MP 3.5-25.3

Region: Southcoast Place Name: Haines

Project Description: Replace bridge #742 and realignment of road on either side. Widen road to 36'. Straighten curves to meet a 55 mph design speed. Provide a long-term solution to debris flow problems. Enhancements planned along the Chilkat River. This project will construct from Mile Point 20 to 25 (Milepost 20 to 25.3) and is one of three construction projects that fall under the Haines Highway Reconstruction design project, Need ID 2152. Other construction segments under Need IDs 26330 and 27829.



Phase	Fund	FFY22	FFY23	After2023
Design	NHPP	318,255	0	
Design	SM	31,745	0	
Right of Way	NHPP	727,760	0	
Right of Way	SM	72,240	0	
Utilities	NHPP	545,820	0	
Utilities	SM	54,180	0	
	Totals:	1,750,000	0	59,138,035

 Program:
 National Highway System
 Sponsor:
 DOT&PF

 Primary Work:
 Reconstruction
 PEB Score:

 2013 Election District:
 33 Downtown Juneau/Douglas/H aines/Skagway
 Criteria:

 Borough/Census Area:
 Haines Borough
 Functional Class:
 Rural Other Principal Arterial

 Municipal Planning Org. (MPO):
 non-MPO



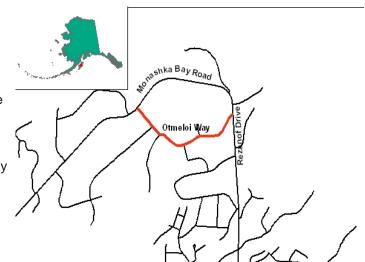


**Need ID: 2436** 

Title: Kodiak - Otmeloi Way Reconstruction

Region: Southcoast Place Name: Kodiak

**Project Description:** Reconstruct approximately one mile of Otmeloi Way. Road improvements will include grading, drainage, paving, and construction of pedestrian facilities. Realignment and lighting as needed. Upon completion, ownership and maintenance responsibility for Otmeloi Way and associated facilities will be transferred to the Kodiak Island Borough.



Phase	Fund	FFY22	FFY23	After2023
Design	OSF	500,000	0	
Right of Way	OSF	430,000	0	
	Totals:	930,000	0	6,400,000

Program: Community Transportation Sponsor: DOT&PF

Program

Primary Work: Reconstruction PEB Score: 123.8

2013 Election District: 32 Kodiak/Cordova/Seldovia Criteria: Urban and Rural

Borough/Census Area: Kodiak Island Borough Functional Class: MINOR COLLECTOR

Municipal Planning Org. non-MPO



**Need ID:** 7174

Title: Highway Safety Improvement Program/Safety

Management

Region: Southcoast

Place Name: Southcoast Region

Project Description: HSIP Management, studies and

responses on safety-related issues.



Phase	Fund	FFY22	FFY23	After2023
Other / Miscellaneous	SA	250,058	250,058	
Other / Miscellaneous	SM	24,942	24,942	
	Totals:	275,000	275,000	450,000

**Program:** Required programs and

Preventive Maintenance

Primary Work: Planning

2013 Election District: 91 Southcoast Region

Borough/Census Area: Various Boroughs

Municipal Planning Org. non-MPO

(MPO):

Sponsor: DOT&PF

**PEB Score:** 

Criteria:

Functional Class: N/A



STIP

Need ID: 8990

**Title:** Ketchikan - Water Street Trestle No. 1 Improvement

Region: Southcoast Place Name: Ketchikan

**Project Description:** Replace or rehabilitate Water Street

Trestle No. 1 (No. 389)



Phase	Fund	FFY22	FFY23	After2023
Design	3PF	13,605	0	
Design	STP	136,395	0	
Right of Way	3PF	9,030	0	
Right of Way	STP	90,970	0	
Construction	3PF	353,073	0	
Construction	STP	3,556,927	0	
Utilities	3PF	9,030	0	
Utilities	STP	90,970	0	
	Totals:	4,260,000	0	(

Program:	Community Transportation Program	Sponsor:	City of Ketchikan
Primary Work:	Bridge Rehabilitation	PEB Score:	
2013 Election District:	36 Ketchikan/Wrangell/Metlakatl a/Hydaburg	Criteria:	Urban and Rural
Borough/Census Area:	Ketchikan Gateway Borough	Functional Class:	LOCAL
Municipal Planning Org. (MPO):	non-MPO		





Need ID: 18922

Title: Pavement and Bridge Preservation

Region: Southcoast

Place Name: Southcoast Region

**Project Description:** Crack sealing, surface treatment drainage, signage, guardrail, illumination and other refurbishments to prolong the life of road pavement and bridges and their safety related structures. Project includes NHS Lane Delineators, Destination & Distance Signing, Pavement Markings and Signalization, Abandoned Vehicle Program, Road Surfacing and Transfer and Road Surface Treatments.



Phase	Fund	FFY22	FFY23	After2023
Multi-Phase Activity	NHPP	1,500,000	1,500,000	
Multi-Phase Activity	SM	2,307,165	1,015,875	
Multi-Phase Activity	STP	21,742,835	8,734,125	
	Totals:	25,550,000	11,250,000	29,000,000

Program: Required programs and

Preventive Maintenance

**Primary Work:** System Preservation

2013 Election District: 91 Southcoast Region

Borough/Census Area: Various Boroughs

Municipal Planning Org. non-MPO

(MPO):

**Sponsor:** DOT&PF

PEB Score:

Criteria:

Functional Class: N/A





Need ID: 21114

**Title:** Ketchikan - S. Tongass Hwy Improvements

Deermount to Saxman Region: Southcoast Place Name: Ketchikan

Project Description: Reconstruct roadway and related non-motorized facilities, as necessary, to improve safe movement of vehicle, bicycle and pedestrian traffic on Stedman and South Tongass Hwy. Project begins at approximately Deermount Street and ends approximately 0.2 miles before Totem St. in Saxman; total project length is about 2 miles long. Include pedestrian and bicycle improvements as needed throughout the project with improved curb ramps to meet ADA standards as required according to the Alaska Preconstruction Manual.



Phase	Fund	FFY22	FFY23	After2023
Construction	AC	0	27,109,060	
Construction	SM	0	2,690,940	
Utilities	SM	0	18,060	
Utilities	STP	0	181,940	
_	Totals:	0	30,000,000	27,109,060

Program: Alaska Highway System Sponsor: DOT&PF

Primary Work: Reconstruction PEB Score:

2013 Election District: 36 Ketchikan/Wrangell/Metlakatl a/Hydaburg

Borough/Census Area: Ketchikan Gateway Borough Functional Class: MINOR ARTERIAL

Municipal Planning Org. (MPO):





Need ID: 22279

**Title:** Haines Hwy Reconstruction & Chilkat Bridge Replacement: Mile Point 22 to 25 (Milepost 23 to 25.3)

Region: Southcoast Place Name: Haines

Project Description: Replace bridge #742. Possible realignment of road on either side. Widen road to 36'. Straighten curves to meet a 55 mph design speed. Provide a long-term solution to debris flow problems. Enhancements planned along the Chilkat River. This is one of three construction projects that fall under the Haines Highway Reconstruction design project, Need ID 2152. Other construction segments under Need IDs 26330 and 27829.



Phase	Fund	FFY22	FFY23	After2023
	Totals:	0	0	0

 Program:
 National Highway System
 Sponsor:
 SOA DOT&PF SER

 Primary Work:
 Reconstruction
 PEB Score:

 2013 Election District:
 33 Downtown Juneau/Douglas/H aines/Skagway
 Criteria:

 Borough/Census Area:
 Haines Borough
 Functional Class:
 PRINCIPAL ARTERIAL - OTHER

 Municipal Planning Org. (MPO):
 non-MPO



Need ID: 23455

Title: Ketchikan - S Tongass Hwy Improvements Saxman

to Surf St

Region: Southcoast Place Name: Ketchikan

**Project Description:** Reconstruct South Tongass Highway from Saxman to Surf Street. Construct pedestrian facilities through this segment on the water side. Construct guardrail and drainage improvements as needed.



Phase	Fund	FFY22	FFY23	After2023
Construction	AC	0	11,826,100	
Construction	SM	0	1,173,900	
Utilities	AC	0	181,940	
Utilities	SM	0	18,060	
	Totals:	0	13,200,000	12,007,740

Program: Alaska Highway System Sponsor: SER DOT&PF

Primary Work: Reconstruction

**2013 Election District:** 36 Ketchikan/Wrangell/Metlakatl

a/Hydaburg

Borough/Census Area: Ketchikan Gateway Borough

Municipal Planning Org. non-MPO

(MPO):

PEB Score:

Criteria:

Functional Class: MINOR ARTERIAL





Need ID: 23563

Title: Egan Drive Improvements - Main St to 10th St.

**Region:** Southcoast **Place Name:** Juneau

**Project Description:** Resurface Egan Drive from Main Street to 10th Street. Replace retaining wall under Merchants Wharf. Improve intersections, pedestrian facilities, add bike lanes as appropriate, and improve curb ramps to meet ADA standards as required according to the Alaska Preconstruction Manual.



Phase	Fund	FFY22	FFY23	After2023
Construction	ACC	0	0	
Construction	NHPP	0	0	
	Totals:	0	0	0

Program:National Highway SystemSponsor:SER DOT&PFPrimary Work:ReconstructionPEB Score:

2013 Election District: 33 Downtown Juneau/Douglas/H Criteria:

aines/Skagway

Borough/Census Area: Juneau, City and Borough of Functional Class: PRINCIPAL ARTERIAL -

OTHER

Municipal Planning Org. not identified

(MPO):





Need ID: 24337

Title: Skagway - State Street Rehabilitation

Region: Southcoast Place Name: Skagway

**Project Description:** Resurface State St. in Skagway and rehabilitate the subgrade and storm drain system as needed. Rehabilitate sidewalks per needs identified in

Southcoast Region.



OTHER

Phase	Fund	FFY22	FFY23	After2023
Right of Way	NHPP	0	0	
Right of Way	SM	0	0	
Construction	NHPP	3,507,373	23,652,200	
Construction	SM	348,153	2,347,800	
Utilities	NHPP	0	27,291	
Utilities	SM	0	2,709	
	Totals:	3,855,526	26,030,000	0

Program: National Highway System Sponsor: City of Skagway

Primary Work: System Preservation PEB Score:

aines/Skagway

Borough/Census Area: Skagway, Municipality and Functional Class: PRINCIPAL ARTERIAL -

Borough

Municipal Planning Org. non-MPO

(MPO):



STIP

Need ID: 26110

Title: Sawmill Creek Road Reconstruction & Pedestrian

Improvements
Region: Southcoast
Place Name: Sitka

**Project Description:** Reconstruct the segment of Sawmill Creek Road between the roundabout and intersection of Jeff Davis Street. This project will include ADA compliant sidewalks on each side of the road, reconfiguration of lanes for improved bicycle access, improvements to the intersection of SMC Road and DeGroff St., and associated drainage improvements.



Phase	Fund	FFY22	FFY23	After2023
Right of Way	SM	63,210	0	
Right of Way	STP	636,790	0	
Construction	SM	794,640	0	
Construction	STP	7,205,360	0	
Utilities	SM	903	0	
Utilities	STP	9,097	0	
	Totals:	8,710,000	0	0

**Program:** Community Transportation

Program

Primary Work: Reconstruction

2013 Election District: 35 Sitka/Petersburg

Borough/Census Area: Sitka, City and Borough of

Municipal Planning Org. non-MPO

(MPO):

Sponsor:

PEB Score: 368

Criteria: Urban and Rural

Functional Class: MINOR ARTERIAL





Need ID: 26112

Title: Juneau - Glacier Highway Improvements (Lemon

Creek Area)
Region: Southcoast
Place Name: Juneau

Project Description: Resurface and improve Glacier Hwy from Glacier Highway Access Road to Twin Lakes. Improvements include: resurface entire length of roadway and address drainage needs, add pedestrian facilities on the water side of street, convert the Renninger Street intersection to a roundabout, add a traffic signal to the Davis Street intersection, adjust other driveways and intersections as needed, improve curb ramps to meet ADA standards as required according to the Alaska Preconstruction Manual, stripe bike lanes, determine crosswalk locations, install bus pullouts as needed, and address lighting needs.



Phase	Fund	FFY22	FFY23	After2023
Design	SM	0	0	
Design	STP	0	0	
Right of Way	SM	0	0	
Right of Way	STP	0	0	
Construction	AC	0	0	
Construction	ACC	-18,375,940	0	
Construction	SM	0	0	
Construction	STP	18,375,940	0	
Utilities	SM	0	0	
Utilities	STP	0	0	
	Totals:	0	0	0

**Program:** Community Transportation

Program

Primary Work: Reconstruction

2013 Election District: 33 Downtown Juneau/Douglas/H

aines/Skagway

Borough/Census Area: Juneau, City and Borough of

Municipal Planning Org. non-MPO

(MPO):

**Sponsor:** 

PEB Score: 392

Criteria: Urban and Rural

Functional Class: MINOR ARTERIAL



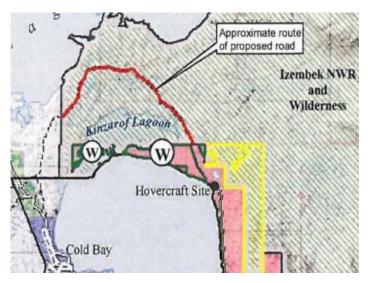


**Need ID: 26120** 

Title: King Cove Cold Bay Road

Region: Southcoast Place Name: King Cove

**Project Description:** Construct a road connecting King Cove with Cold Bay and its all-weather airport. The project will construct 13.5 miles of new road and 5.6 miles of road reconstruction and realignment; single lane gravel road with turnouts.



Phase	Fund	FFY22	FFY23	After2023
	Totals:	0	0	40,025,000

**Program:** Community Transportation

Program

Primary Work: New Construction

2013 Election District: 37 Bristol Bay/Aleutians/Upper

Kuskokwim

Borough/Census Area: Aleutians East Borough

Municipal Planning Org. non-MPO

(MPO):

Sponsor:

**PEB Score:** 

Criteria: Urban and Rural

Functional Class: N/A



**Need ID: 26330** 

Title: Haines Highway Reconstruction: Mile Point 11 to 20

(Milepost 12.2 to 20) Region: Southcoast Place Name: Haines

**Project Description:** Widen the highway to a paved width of 36' and improve the roadside environment. Improve drainage, straighten selected curves to a 55 mph design speed where able and other improvements, including addressing the mudslide area. This is one of three construction projects that fall under the Haines Highway Reconstruction Design project. See Need ID's 2152, 22279, and 27829.



Phase	Fund	FFY22	FFY23	After2023
Construction	AC	0	0	
Construction	ACC	0	0	
Construction	NHPP	0	0	
Construction	SM	0	0	
Utilities	AC	0	0	
Utilities	ACC	0	0	
Utilities	NHPP	0	0	
Utilities	SM	0	0	
	Totals:	0	0	0

Program:	National Highway System	Sponsor:	
Primary Work:	Reconstruction	PEB Score:	
2013 Election District:	33 Downtown Juneau/Douglas/H aines/Skagway	Criteria:	
Borough/Census Area:	Haines Borough	Functional Class:	PRINCIPAL ARTERIAL - OTHER
Municipal Planning Org. (MPO):	non-MPO		






**Need ID: 27766** 

Title: Ketchikan - So. Tongass Highway - Tongass Ave

Improvements
Region: Southcoast
Place Name: Ketchikan

**Project Description:** Resurface pavement and construct improvements along South Tongass Highway between Hoadley Creek Bridge and the Tongass Avenue Viaduct in the vicinity of Elliot Street.



Phase	Fund	FFY22	FFY23	After2023
Design	NHPP	136,455	113,712	
Design	SM	13,545	11,288	
Right of Way	NHPP	0	0	
Right of Way	SM	0	0	
Construction	AC	0	12,553,860	
Construction	SM	0	1,246,140	
Utilities	NHPP	0	45,485	
Utilities	SM	0	4,515	
	Totals:	150,000	13,975,000	12,553,860

Program:	National Highway System	Sponsor:	
Primary Work:	System Preservation	PEB Score:	
2013 Election District:	36 Ketchikan/Wrangell/Metlakatl a/Hydaburg	Criteria:	
Borough/Census Area:	Ketchikan Gateway Borough	Functional Class:	MINOR ARTERIAL
Municipal Planning Org. (MPO):	non-MPO		





Need ID: 28271

Title: Prince of Wales - Neck Lake Rd Reconstruction:

NPOWI Hwy to Whale Pass Stage 2

Region: Southcoast Place Name: Whale Pass

Project Description: Reconstruct approximately 7.9 miles of Neck Lake Road (South Whale Pass Rd) to provide a narrow two lane paved road. Project begins at junction with NPOWI Highway and ends at Whale Pass seaplane terminal and boat launch ramp. Project may be split into two segments: NPOWI Highway to Marine Access Facility Junction and Marine Access Facility Junction to Whale Pass. Major work items include clearing, grading, drainage, subexcavation, base, paving, bridge and culvert replacement, high reflectivity signage, installation of safety guardrail systems, revegetation, and slope stabilization.



Phase	Fund	FFY22	FFY23	After2023
Right of Way	SM	0	27,090	
Right of Way	STP	0	272,910	
Utilities	SM	0	67,725	
Utilities	STP	0	682,275	
	Totals:	0	1,050,000	20,750,000

Program:Alaska Highway SystemSponsor:Primary Work:ReconstructionPEB Score:2013 Election District:35 Sitka/PetersburgCriteria:Borough/Census Area:Prince of Wales-Hyder Census AreaFunctional Class:MINOR COLLECTORMunicipal Planning Org. (MPO):non-MPO





**Need ID: 28549** 

**Title:** Southcoast Areawide ADA Improvements

Region: Southcoast

Place Name: Southcoast Region

Project Description: This project will provide ADA improvements along routes in Southcoast. Initial phase includes auditing routes to determine ADA compliance and identify those issues that can be quickly resolved. Prioritization and construction of needed ADA improvements will be identified per the audit.



Sponsor:

Phase	Fund	FFY22	FFY23	After2023
Multi-Phase Activity	SM	90,300	270,900	
Multi-Phase Activity	STP	909,700	2,729,100	
	Totals:	1,000,000	3,000,000	4,000,000

Program: Required programs and

Preventive Maintenance

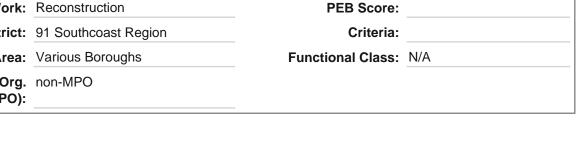
Primary Work: Reconstruction

2013 Election District: 91 Southcoast Region

Borough/Census Area: Various Boroughs

Municipal Planning Org. non-MPO

(MPO):







**Need ID: 28770** 

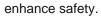
Title: Juneau Glacier Hwy Reconstruction: Bessie Creek

to Echo cove

Region: Southcoast

Place Name: Juneau

**Project Description:** Reconstruct and widen Glacier Highway from approximately Adlersheim/Bessie Creek to Echo Cove for a total length of approximately 6.2 miles to preserve and extend the service life of the highway, match adjacent corridor width (including bridge 1220), and





Phase	Fund	FFY22	FFY23	After2023
Design	SM	226,750	81,630	
Design	STP	2,273,250	818,370	
Right of Way	SM	0	75,281	
Right of Way	STP	0	754,719	
	Totals:	2,500,000	1,730,000	27,400,000

Program:Alaska Highway SystemSponsor:Primary Work:ReconstructionPEB Score:2013 Election District:34 Mendenhall ValleyCriteria:Borough/Census Area:Juneau, City and Borough ofFunctional Class:Urban Other Principal ArterialMunicipal Planning Org. (MPO):not identified



**Need ID:** 28810

Title: Ketchikan - Herring Cove Bridge Improvement

Region: Southcoast Place Name: Ketchikan

**Project Description:** Replace the Herring Cove Bridge (No. 253) to include pedestrian facilities and improve the intersection of S. Tongass and Powerhouse Rd. and the

intersection of S. Tongass and Wood Rd.



Phase	Fund	FFY22	FFY23	After2023
Design	SM	0	0	
Design	STP	0	0	
Right of Way	SM	0	0	
Right of Way	STP	0	0	
Construction	SM	0	0	
Construction	STP	0	0	
Utilities	SM	0	0	
Utilities	STP	0	0	
	Totals:	0	0	0

Program: Alaska Highway System Sponsor:
Primary Work: Bridge Replacement PEB Score:

2013 Election District: 36 Ketchikan/Wrangell/Metlakatl a/Hydaburg

Borough/Census Area: Ketchikan Gateway Borough Functional Class: MAJOR COLLECTOR

Municipal Planning Org. (MPO):





**Need ID:** 28890

Title: Ketchikan - Sayles/Gorge St. Viaduct (#1841)

Improvement
Region: Southcoast
Place Name: Ketchikan

**Project Description:** Replace or rehabilitate the Sayles/Gorge St. Viaduct (#1841) in Ketchikan



Phase	Fund	FFY22	FFY23	After2023
Design	3PF	86,165	0	
Design	ACC	0	0	
Design	STP	863,835	0	
Right of Way	3PF	9,030	0	
Right of Way	STP	90,970	0	
Construction	3PF	0	361,200	
Construction	AC	0	3,638,800	
Utilities	3PF	0	9,030	
Utilities	STP	0	90,970	
	Totals:	1,050,000	4,100,000	3,638,800

Program:	Community Transportation Program	Sponsor:	
Primary Work:	Bridge Replacement	PEB Score:	
2013 Election District:	36 Ketchikan/Wrangell/Metlakatl a/Hydaburg	Criteria:	
Borough/Census Area:	Ketchikan Gateway Borough	Functional Class:	LOCAL
Municipal Planning Org. (MPO):	non-MPO		





Need ID: 29629

Title: Juneau - Riverside and Stephen Richards

Congestion Mitigation Region: Southcoast Place Name: Juneau

**Project Description:** This project will reduce congestion in the Mendenhall Valley non-attainment area by improving the Riverside and Stephen Richards intersection. The current 4 way stop will be replaced with a traffic control option that will improve traffic flow, particularly during am and pm peak periods. A compact roundabout and enhanced signalization will be considered as potential solutions to current congestion at this intersection.



Phase	Fund	FFY22	FFY23	After2023
Utilities	3PF	0	0	
Utilities	CMAQ-M	0	0	
	Totals:	0	0	0

**Program:** Required programs and

Preventive Maintenance

Primary Work: Reconstruction

2013 Election District: 34 Mendenhall Valley

Borough/Census Area: Juneau, City and Borough of

Municipal Planning Org. not identified

(MPO):

Sponsor:

**PEB Score:** 

Criteria:

Functional Class: MINOR ARTERIAL





**Need ID: 29875** 

Title: Kodiak - Harbor Channel Bridge Improvement

Region: Southcoast Place Name: Kodiak

**Project Description:** Rehabilitate the Harbor Channel Bridge on Near Island Bridge Road. Rehabiliate per items recommended on 2014 Bridge Assessment including deck rehabilitation and repainting the steel superstructure.



Phase	Fund	FFY22	FFY23	After2023
Construction	AC	0	0	
Construction	ACC	-6,367,900	0	
Construction	SM	0	0	
Construction	STP	6,367,900	0	
Utilities	SM	0	0	
Utilities	STP	0	0	
	Totals:	0	0	0

Program: Alaska Highway System Sponsor:
Primary Work: Bridge Rehabilitation PEB Score:
2013 Election District: 32 Kodiak/Cordova/Seldovia Criteria:
Borough/Census Area: Kodiak Island Borough Functional Class: MAJOR COLLECTOR

Municipal Planning Org. (MPO):





**Need ID: 29876** 

Title: Kodiak - Rezanof Drive Resurface: Airport to Chiniak

Hwy

Region: Southcoast

Place Name: Kodiak Station

**Project Description:** Resurface Rezanof Drive from the Airport to Chiniak Highway and repair a section of Rezanof Drive from Carolyn St. to Marine Way. Address lighting, guardrails, drainage, culverts and other highway

appurtenances as needed.



Phase	Fund	FFY22	FFY23	After2023
Construction	ACC	0	0	
Construction	STP	0	0	
	Totals:	0	0	0

Program: Alaska Highway System

Primary Work: System Preservation

2013 Election District: 32 Kodiak/Cordova/Seldovia

Borough/Census Area: Kodiak Island Borough

Municipal Planning Org. non-MPO

(MPO):

Sponsor:

**PEB Score:** 

Criteria:

Functional Class: MAJOR COLLECTOR





Need ID: 29877

Title: Kodiak - Chiniak Hwy Rehabilitate: Mile Point 5 to 21

(Milepost 15 to 31)

Region: Southcoast

Place Name: Kodiak Island

**Project Description:** Rehabilitate approximately 16 miles of the Chiniak Highway from Milepost 15 to the end of pavement to improve and preserve the roadway subgrade and surface. Address lighting, guardrails, drainage, culverts and other highway appurtenances as needed. This project is the Parent NID for design of the full corridor. The first segment will be constructed under Need ID 32639 and the final construction segment will use this NID.



Phase	Fund	FFY22	FFY23	After2023
Design	AC	0	4,366,560	
Design	SM	0	433,440	
Design	STP	0	0	
Right of Way	SM	0	18,060	
Right of Way	STP	0	181,940	
	Totals:	0	5,000,000	36,750,930

Program: Alaska Highway System

Primary Work: System Preservation

2013 Election District: 32 Kodiak/Cordova/Seldovia

Borough/Census Area: Kodiak Island Borough

Municipal Planning Org. non-MPO

(MPO):

Sponsor:

**PEB Score:** 

Criteria:

Functional Class: MAJOR COLLECTOR





**Need ID: 29989** 

Title: Sand Point City Dock Replacement

Region: Southcoast Place Name: Sand Point

**Project Description:** Construct a new multi-use dock. The new dock will replace an old city dock that currently accommodates fishing vessels, barges, and state ferries,

but is nearing the end of its service life.



**Sponsor:** Southcoast Region

Phase	Fund	FFY22	FFY23	After2023
Construction	ACC	0	0	
Construction	STP	0	0	
	Totals:	0	0	0

Program: Alaska Highway System

Primary Work: New Construction PEB Score:

2013 Election District: 37 Bristol Bay/Aleutians/Upper Criteria:

Kuskokwim

Borough/Census Area: Aleutians East Borough Functional Class: MINOR COLLECTOR

Municipal Planning Org. non-MPO

(MPO):





Need ID: 30209 Title: Sitka Sea Walk Region: Southcoast Place Name: Sitka

**Project Description:** Improve accessibility to the Sitka National Historical Park (SNHP) and downtown Sitka. Phase I of the Sea Walk was completed in 2013 This Phase continues the Sea Walk from the Public Library to the O?Connell Lightering Facility and on to Totem Square and Lincoln Street. Improves ADA accessibility.



Phase	Fund	FFY22	FFY23	After2023
Design	EMRK	0	0	
Right of Way	3PF	0	903	
Right of Way	GRANT	0	9,097	
Construction	3PF	0	184,862	
Construction	GRANT	0	1,862,340	
Utilities	3PF	0	903	
Utilities	GRANT	0	9,097	
_	Totals:	0	2,067,202	0

Program: Forest Highways Sponsor:
Primary Work: Planning PEB Score:
2013 Election District: 35 Sitka/Petersburg Criteria:
Borough/Census Area: Sitka, City and Borough of Functional Class: N/A

Municipal Planning Org. (MPO):





**Need ID: 30729** 

Title: Inter-Island Ferry Authority (IFA) Vessel

Refurbishments
Region: Southcoast

Place Name: Prince of Wales Island

**Project Description:** Refurbish IFA ferries to ensure regulatory compliance and up-to-date ships systems such as hull, deck, machinery, electrical, security, navigation,

and passenger accommodations.



Phase	Fund	FFY22	FFY23	After2023
Multi-Phase Activity	3PF	42,140	361,328	
Multi-Phase Activity	FBF	180,000	156,000	
Multi-Phase Activity	STP	35,860	3,247,194	
	Totals:	258,000	3,764,522	1,522,000

Primary Work: Ferry Boats

2013 Election District: 91 Southcoast Region

Borough/Census Area: Prince of Wales-Hyder Census

Area

Municipal Planning Org. not identified

(MPO):

Sponsor:

PEB Score:

Criteria:

Functional Class: MAJOR COLLECTOR



Need ID: 30829

Title: New Gravina Island Shuttle Ferry Berth and Related

Terminal Improvements Region: Southcoast Place Name: Ketchikan

Project Description: Construct new ferry berth and other

upland improvements to the airport ferry terminal on

Gravina Island in Ketchikan, Alaska.



Phase	Fund	FFY22	FFY23	After2023
Construction	EMRK	0	0	
Construction	SM	0	0	
	Totals:	0	0	0

Program: National Highway System

Primary Work: New Construction

**2013 Election District:** 36 Ketchikan/Wrangell/Metlakatl

a/Hydaburg

Borough/Census Area: Ketchikan Gateway Borough

Municipal Planning Org. non-MPO

(MPO):

**Sponsor:** Southcoast

PEB Score:

Criteria:

Functional Class: PRINCIPAL ARTERIAL -

OTHER





**Need ID:** 30830

Title: Ketchikan - Revilla New Ferry Berth & Upland

Improvements
Region: Southcoast
Place Name: Ketchikan

Project Description: Construct new ferry terminal

berthing facility for the airport ferry.



Phase	Fund	FFY22	FFY23	After2023
Design	ACC	0	0	
Design	EMRK	0	0	
Construction	EMRK	0	0	
Construction	SM	0	0	
Utilities	EMRK	0	0	
Utilities	SM	0	0	
	Totals:	0	0	0

Program:	National Highway System	Sponsor:	Southcoast
Primary Work:	Reconstruction	PEB Score:	
2013 Election District:	36 Ketchikan/Wrangell/Metlakatl a/Hydaburg	Criteria:	
Borough/Census Area:	Ketchikan Gateway Borough	Functional Class:	PRINCIPAL ARTERIAL - OTHER
Municipal Planning Org. (MPO):	non-MPO		





Need ID: 30831

Title: Ketchikan - Revilla Refurbish Existing Ferry Berth

Region: Southcoast Place Name: Ketchikan

**Project Description:** Refurbish the existing airport ferry

(MPO):

terminal in Ketchikan.



Phase	Fund	FFY22	FFY23	After2023
Construction	EMRK	0	0	
Construction	SM	0	0	
	Totals:	0	0	0

 Program:
 National Highway System
 Sponsor:
 Southcoast

 Primary Work:
 Reconstruction
 PEB Score:

 2013 Election District:
 36 Ketchikan/Wrangell/Metlakatl a/Hydaburg
 Criteria: a/Hydaburg

 Borough/Census Area:
 Ketchikan Gateway Borough
 Functional Class: OTHER

 Municipal Planning Org.
 non-MPO





Need ID: 30832

Title: Ketchikan - Revilla New Passenger Waiting Facility

Region: Southcoast Place Name: Ketchikan

Project Description: Construct new airport ferry

passenger waiting building in Ketchikan



Phase	Fund	FFY22	FFY23	After2023
Construction	EMRK	0	0	
Construction	SM	0	0	
	Totals:	0	0	0

Primary Work: New Construction PEB Score: 2013 Election District: 36 Ketchikan/Wrangell/Metlakatl a/Hydaburg

Borough/Census Area: Ketchikan Gateway Borough Functional Class: PRINCIPAL ARTERIAL -

Municipal Planning Org. non-MPO

(MPO):

OTHER







**Need ID: 30834** 

Title: Ketchikan - Gravina Refurbish Existing Ferry Berth

Facility

Region: Southcoast Place Name: Ketchikan

Project Description: Reconstruct existing airport ferry

terminal on Gravina Island.



Phase	Fund	FFY22	FFY23	After2023
Construction	EMRK	0	0	
Construction	SM	0	0	
	Totals:	0	0	0

Program:National Highway SystemSponsor:SouthcoastPrimary Work:ReconstructionPEB Score:2013 Election District:36 Ketchikan/Wrangell/Metlakatla/HydaburgCriteria:<br/>a/HydaburgBorough/Census Area:Ketchikan Gateway BoroughFunctional Class:PRINCIPAL ARTERIAL -<br/>OTHER

Municipal Planning Org. non-MPO

(MPO):





Need ID: 31029

Title: Ketchikan Airport Ferry Capacity Modifications

Region: Southcoast Place Name: Ketchikan

Project Description: Modify existing airport ferry fleet to

expand passenger and vehicle



Phase	Fund	FFY22	FFY23	After2023
	Totals:	0	0	0

Program: National Highway System

Primary Work: Ferry Boats

2013 Election District: 36 Ketchikan/Wrangell/Metlakatl a/Hydaburg

Borough/Census Area: Ketchikan Gateway Borough

Municipal Planning Org. (MPO): PRINCIPAL ARTERIAL - OTHER



Need ID: 31310

**Title:** Skagway - Klondike Highway Rehabilitation: Skagway River Bridge to Canadian Border

**Region:** Southcoast **Place Name:** Skagway

**Project Description:** This project will provide for the rehabilitation of the Klondike Highway (Skagway River Bridge to approximately U.S. Customs Station). Focus will be on rehabilitating the pavement, critical safety improvements, drainage, and related improvements as necessary. This project is the Parent NID for design of the full corridor. Construction will be completed under Need ID 32699, 32701, 32702, 32703, and the final construction segment (milepoint 2.6 to 3.1) will use this NID.



Phase	Fund	FFY22	FFY23	After2023
Design	NHPP	0	5,458,200	
Design	SM	0	541,800	
Right of Way	NHPP	0	9,097	
Right of Way	SM	0	903	
Utilities	NHPP	0	9,097	
Utilities	SM	0	903	
	Totals:	0	6,020,000	83,300,000

Program:	National Highway System	Sponsor:	
Primary Work:	System Preservation	PEB Score:	
2013 Election District:	33 Downtown Juneau/Douglas/H aines/Skagway	Criteria:	
Borough/Census Area:	Skagway, Municipality and Borough	Functional Class:	PRINCIPAL ARTERIAL - OTHER
Municipal Planning Org. (MPO):	not identified		





Need ID: 31718

Title: Ketchikan - S. Tongass Hwy - Replace Hoadley

Creek Bridge

Region: Southcoast
Place Name: Ketchikan

Project Description: Rehabilitate or replace Hoadley

(MPO):

Creek Bridge (Bridge #725).



Phase	Fund	FFY22	FFY23	After2023
Design	NHPP	272,790	0	
Design	SM	27,210	0	
Right of Way	NHPP	0	90,970	
Right of Way	SM	0	9,030	
Construction	NHPP	0	2,729,100	
Construction	SM	0	270,900	
Utilities	NHPP	0	9,097	
Utilities	SM	0	903	
_	Totals:	300,000	3,110,000	0

Primary Work: Bridge Replacement PEB Score:

2013 Election District: 36 Ketchikan/Wrangell/Metlakatl a/Hydaburg

Borough/Census Area: Ketchikan Gateway Borough Functional Class: MINOR ARTERIAL

Municipal Planning Org. not identified





**Need ID: 31719** 

Title: Ketchikan - S. Tongass Hwy - Water Street Viaduct

Improvements
Region: Southcoast
Place Name: Ketchikan

**Project Description:** Rehabilitate pavement and make improvements to the Tongass Avenue and Water Street Viaduct structures (Bridge #997 and #797) and the South Tongass Highway Tunnel (Bridge #1130). This project will be constructed in two stages. The first stage will address the substructure and the second stage will rehabilitate existing roadway, ADA facilities, drainage facilities, and traffic appurtenances.



Phase	Fund	FFY22	FFY23	After2023
Design	ACC	0	0	
Design	NHPP	727,760	909,700	
Design	SM	72,240	90,300	
Right of Way	AC	0	363,880	
Right of Way	SM	0	36,120	
Construction	AC	0	32,625,372	
Construction	SM	0	3,238,508	
Utilities	NHPP	0	18,194	
Utilities	SM	0	1,806	
	Totals:	800,000	37,283,880	32,989,2

Program:	National Highway System	Sponsor:	
Primary Work:	Bridge Rehabilitation	PEB Score:	
2013 Election District:	36 Ketchikan/Wrangell/Metlakatl a/Hydaburg	Criteria:	
Borough/Census Area:	Ketchikan Gateway Borough	Functional Class:	LOCAL
Municipal Planning Org. (MPO):	not identified		





Need ID: 32024

Title: Juneau Downtown NHS Reconstruction: Seward

Street to Mill Street Region: Southcoast Place Name: Juneau

**Project Description:** Rehabilitate Franklin Street and Thane Road from Seward Street to Mill Street. Activities include structural section improvements, pavement, drainage repairs, sidewalk improvements and ADA improvements.



Phase	Fund	FFY22	FFY23	After2023
Design	NHPP	1,091,160	727,440	
Design	SM	108,840	72,560	
Right of Way	NHPP	0	1,182,090	
Right of Way	SM	0	117,910	
Utilities	NHPP	0	272,790	
Utilities	SM	0	27,210	
	Totals:	1,200,000	2,400,000	15,000,000

Program:National Highway SystemSponsor:SouthcoastPrimary Work:System PreservationPEB Score:

**2013 Election District:** 33 Downtown Juneau/Douglas/H **Criteria:** 

aines/Skagway

Borough/Census Area: Juneau, City and Borough of Functional Class: PRINCIPAL ARTERIAL -

OTHER

Municipal Planning Org. non-MPO

(MPO):





Need ID: 32639

Title: Kodiak - Chiniak Hwy Rehabilitate Stage 1

Region: Southcoast Place Name: Kodiak

**Project Description:** This is the initial construction phase of the parent project, Need ID 29877. Rehabilitate and address lighting, guardrails, drainage, culverts and other highway appurtenances as needed.



Phase	Fund	FFY22	FFY23	After2023
Construction	AC	0	14,555,200	
Construction	SM	0	1,444,800	
	Totals:	0	16,000,000	14,555,200

Program: Alaska Highway System Sponsor:
Primary Work: System Preservation PEB Score:
2013 Election District: 32 Kodiak/Cordova/Seldovia Criteria:
Borough/Census Area: Kodiak Island Borough Functional Class: MAJOR COLLECTOR

Municipal Planning Org. (MPO):



**Need ID: 33042** 

Title: Brotherhood Bridge / Kax Trail Improvements

**Region:** Southcoast **Place Name:** Juneau

Project Description: Repair existing trail, replace pedestrian bridge across Montana Creek and create a new segment of paved trail which connects from the edge of Brotherhood Meadow to the Wildmeadow neighborhood and connects into the newly constructed trail from Pederson Hill neighborhood. Project will also increase sight distance for users and add bike racks and interpretive signage.



Phase	Fund	FFY22	FFY23	After2023
Design	3PF	18,060	0	
Design	TAP	181,940	0	
Right of Way	3PF	903	0	
Right of Way	TAP	9,097	0	
Construction	3PF	195,951	0	
Construction	TAP	1,974,049	0	
Utilities	3PF	903	0	
Utilities	TAP	9,097	0	
	Totals:	2,390,000	0	0

Program:	Transportation Alternatives Program	Sponsor:	
Primary Work:	Reconstruction	PEB Score:	
2013 Election District:	33 Downtown Juneau/Douglas/H aines/Skagway	Criteria:	
Borough/Census Area:	Juneau, City and Borough of	<b>Functional Class:</b>	N/A
Municipal Planning Org. (MPO):	not identified		





**Need ID: 33043** 

Title: Hoonah Harbor Way Pedestrian Improvements and

Pitt Island Cemetery Walkway

Region: Southcoast Place Name: Hoonah

**Project Description:** Provide safe and reliable access to the community's cemetery which is located on Pitt Island, and help alleviate tourist related pedestrian congestion in the Harbor area. This project will start at the intersection of Front St and Harbor Way and end on Pitt Island (approximately .8 miles). The portion atop the breakwater includes a 175 foot bridge/gangway and is funded with TA funds. A 6-foot wide sidewalk along Harbor way will be funded with HSIP funds.



Phase	Fund	FFY22	FFY23	After2023
Design	3PF	18,060	0	
Design	TAP	181,940	0	
Right of Way	3PF	0	903	
Right of Way	TAP	0	9,097	
Construction	3PF	0	550,830	
Construction	TAP	0	5,549,170	
Utilities	3PF	0	903	
Utilities	TAP	0	9,097	
	Totals:	200,000	6,120,000	(

Program:	Transportation Alternatives Program	Sponsor:	
Primary Work:	New Construction	PEB Score:	
2013 Election District:	35 Sitka/Petersburg	Criteria:	
Borough/Census Area:	Hoonah-Angoon Census Area	Functional Class:	N/A
Municipal Planning Org. (MPO):	non-MPO		





Need ID: 33338

Title: Southcoast Region ITS Repair and Upgrade Project

Region: Southcoast

Place Name: Southcoast Region

Project Description: Improve capabilities of the Southcoast Region to communicate with signals, allowing for troubleshooting, signal timing modifications, and monitoring at single/multiple location(s). Project will include upgrades at SR Headquarters and traffic signal sites, and incorporate improvements to interconnecting communication systems (for security and reliability), controller upgrades, signal timing plans, traffic incident management, illumination, and other Intelligent Transportation Systems (ITS) equipment and activities. Provide any related items and Training, Maintenance, and Operational funding as allowed by ITS.



Phase	Fund	FFY22	FFY23	After2023
Multi-Phase Activity	NHPP	136,395	136,395	
Multi-Phase Activity	SM	13,605	13,605	
	Totals:	150,000	150,000	300,000

Program:	Required programs and Preventive Maintenance	Sponsor:	
Primary Work:	ITS	PEB Score:	
2013 Election District:	91 Southcoast Region	Criteria:	
Borough/Census Area:	Various Boroughs	Functional Class:	
Municipal Planning Org. (MPO):	non-MPO	_	



Need ID: 33399

Title: Rezanoff Drive Resurface W. Marine Way to Airport

Region: Southcoast Place Name: Kodiak Island

**Project Description:** Resurface Rezanoff Drive from Marine Way to the airport. Associated preventative maintenance activities may include minor structural section improvements, drainage repairs, lighting and signals, striping, signs, and ADA improvements. Project Location and Length: Rezanoff Drive from Marine Way to the airport for an approximate length of 4.70 miles.



Phase	Fund	FFY22	FFY23	After2023
Design	NHPP	0	818,730	
Design	SM	0	81,270	
Right of Way	NHPP	0	9,093	
Right of Way	SM	0	903	
_	Totals:	0	909,996	9,050,000

Program: National Highway System Sponsor:

Primary Work: System Preservation PEB Score:

**2013 Election District**: 32 Kodiak/Cordova/Seldovia Criteria:

Borough/Census Area: Kodiak Island Borough Functional Class: MINOR ARTERIAL

Municipal Planning Org. non-MPO

(MPO):



**Need ID:** 33445

Title: Sargent Creek Bridge (#0989) Replacement

Region: Southcoast Place Name: Kodiak

Project Description: Replacement of Sargent Creek

Bridge along Rezanof Drive in Kodiak.



Phase	Fund	FFY22	FFY23	After2023
Design	SM	0	49,665	
Design	STP	0	500,335	
Right of Way	SM	0	1,355	
Right of Way	STP	0	13,645	
	Totals:	0	565,000	3,845,000

Program: Alaska Highway System Sponsor:
Primary Work: Bridge Replacement PEB Score:
2013 Election District: 32 Kodiak/Cordova/Seldovia Criteria:
Borough/Census Area: Kodiak Island Borough Functional Class: MAJOR COLLECTOR

Municipal Planning Org. (MPO):



Need ID: 33801

Title: Southeast Alaska Transportation Plan

Region: Southcoast

Place Name: Southcoast Region

Project Description: Southeast Alaska Transportation

Plan



Phase	Fund	FFY22	FFY23	After2023
Other / Miscellaneous	PLNG	520,000	0	
Other / Miscellaneous	SM	130,000	0	
	Totals:	650,000	0	0

Program: Required programs and Preventive Maintenance

Primary Work: Other PEB Score:

2013 Election District: 91 Southcoast Region Criteria:

Borough/Census Area: Various Boroughs Functional Class: N/A

Municipal Planning Org. non-MPO

(MPO):





Need ID: 33825

Title: Prince of Wales Neck Lake Road Reconstruction:

NPOWI Hwy to Whale Pass Stage 1

Region: Southcoast

Place Name: Prince of Wales Island

Project Description: Reconstruct approximately 3.96 miles of Neck Lake Road (South Whale Pass Rd) from NPOWI Highway to Marine Access Facility Junction. Major work items include clearing, grading, drainage, subexcavation, base, paving, bridge and culvert replacement, high reflectivity signage, installation of safety guardrail systems, revegetation, and slope stabilization. This project is a one of two projects that fall under the Prince of Wales - Neck Lake Rd REconstruction: NPOWI Hwy to Whale Pass - See NID 28271.



Phase	Fund	FFY22	FFY23	After2023
Construction	SM	0	1,806,000	
Construction	STP	0	18,194,000	
	Totals:	0	20,000,000	0

Program:Alaska Highway SystemSponsor:Primary Work:OtherPEB Score:2013 Election District:35 Sitka/PetersburgCriteria:Borough/Census Area:Prince of Wales-Hyder Census AreaFunctional Class:MINOR COLLECTORMunicipal Planning Org.<br/>(MPO):non-MPO





Need ID: 33885

Title: Pelican Ferry Terminal Improvements

Region: Southcoast Place Name: Pelican

Project Description: New ferry terminal facility for Alaska

Class Ferry.



Phase	Fund	FFY22	FFY23	After2023
Design	FBF	0	720,000	
Design	SM	0	180,000	
	Totals:	0	900,000	12,500,000

Program: Ports and Harbors Sponsor:
Primary Work: Ferry Boats PEB Score:
2013 Election District: 35 Sitka/Petersburg Criteria:
Borough/Census Area: Hoonah-Angoon Census Area Functional Class: N/A

Municipal Planning Org. (MPO):





### Alaska Statewide Transportation Improvement Program

### 2020-2023 STIP Surface Transportation Funding Sources

Funding available to the state comes from several funding agencies, most notably the Federal Highway Administration and Federal Transit Administration. The state receives several categories of funding from each of these agencies. Each category (often referred to as fund codes) have distinctive rules for project eligibility, match ratios, and other programming factors. The following descriptions address the most significant of these categories, called apportionments.

In the project tables we've identified tentative apportionment designations for each proposed project. These apportionment assignments are estimates and are subject to change. The following paragraphs describe the apportionment categories, eligible project types, apportionment code and the ratio of federal funds. The proportion not paid by federal funds is the state, local or third party match.

### **Fund Code Descriptions**

**3PF** (**Third Party Funds**) – Funding contributed by parties other than the State usually to provide required matching funds.

**AC (Advance Construction)** – An innovative financing tool permitted under FHWA rules that, with approval of the FHWA, allows the state to begin a project using state funds prior to the availability of federal funds. This tool allows the state flexibility to use its resources to more efficiently schedule project start-ups.

**ACC** (Advance Construction Conversion) – Accounting tool to track the repayment of state funds used to begin a project prior to the availability of federal funds.

**BOND** (Bonds) – Funding generated by the sale of bonds by the state.

**BUILD** (Better Utilizing Investments to Leverage Development) – BUILD transportation grants are major investments in road, rail, transit, and port projects that serve as a down payment on this administration's commitment to America's infrastructure

**CMAQ-F** (Congestion Mitigation/Air Quality Flexible) – These funds are for projects that can be proven to reduce traffic congestion and/or improve air quality in federally designated non-attainment areas. Projects such as park and ride lots, transit bus replacement, vehicle inspection and maintenance program improvements, signal coordination, ride sharing, and paving for dust control qualify for these funds. The federal funds ratio varies and is either 90.97% or 100% depending upon the specific category of work.

**CMAQ-M** (Congestion Mitigation/Air Quality-Mandatory) – This fund code is very similar to the CMAQ fund code listed above, but has slightly more restrictive eligibility requirements.

**CST** (**Cruise Ship Tax**) – Proceeds from the state tax on cruise ship passengers available to use on projects that support cruise operations.

**DBE** (Disadvantaged Business Enterprise) – A program to ensure equal opportunity in transportation contracting markets, addresses the effects of discrimination in transportation contracting, and promotes increased participation in federally funded contracts by small, socially and economically disadvantaged businesses, including minority and women owned enterprises. The statute provides that at least 10% of the amounts made available for any Federalaid highways, mass transit, and transportation research and technology program be expended with certified DBEs. **ER** (Emergency Relief) – Funds available for the repair of Federal-aid highways or roads on Federal lands that have been seriously damaged by natural disasters over a wide area or by catastrophic failures from an external cause.

**FBF** (Ferry Boat Formula Funds) – Under MAP-21, Ferry Boat Formula Program funds are distributed to eligible entities based on the number of passengers carried (20%), vehicles carried (45%), and total route miles (35%). Eligible entities are determined in accordance with 23 U.S.C. 129(c). Funds are available until expended. Projects must be for the construction or improvements to ferry boats or ferry terminal facilities. The federal funds ratio is 80%.

**FLAP (Federal Lands Access Program)** – Provides funds for projects on federal lands access transportation facilities. These facilities are defined as: a public highway, road, bridge, trail, or transit system that is located on, is adjacent to, or provides access to Federal lands for which title or maintenance responsibility is vested in a state, county, town, township, tribal, municipal, or local government.

**GRANT (Competitive Grant)** – Federal grants that are awarded through a competitive process.

**ILLU (Illustrative)** – Indicates projects that would be funded and advanced if funding becomes available either through receipt of additional funds or because another project cannot be advanced; the specific source or sources of funds will be determined when and if the project is selected to be funded.

**NHFP** (National Highway Freight Program) – In FAST ACT section 1116 Congress designated the NHFP to improve efficient movement of freight on the National Highway Freight Network (NHFN). Each state is required to develop a freight plan to provide for immediate and long-range planning activities and investments of the State with respect to freight. Funds are available for obligation up to four years (year authorized plus three). The federal share is generally 80%, subject to sliding scale, with Interstate System projects at 90%, and certain types of improvements, such as safety, at 100%.

NHPP (National Highway Performance Program) – In MAP-21 section 1106, Congress designated the NHPP to provide support for the condition and performance of the National Highway System (NHS), for the construction of new facilities on the NHS, and to ensure that investments of Federal-aid funds in highway construction are directed to support progress toward the achievement of performance targets established in a State's asset management plan for the NHS. This funding code incorporates previous NHS, IM and some BR fund codes. The federal funds ratio is 90.97%.

**OJT** (On the Job Training) – The primary objective of the OJT Program is to train and upgrade minorities and women into higher paying skilled trades and transportation technology related careers to meet the projected labor needs. Under Section 22 of the Federal-aid Highway Act of 1968 (Public Law 90-495), State highway agencies are required to certify that there are available apprenticeship, skill improvement or other upgrading programs registered with the Department of Labor or the appropriate State agency.

OSF (Other State Funds) - Funding from non-federal state funds that have been appropriated.

**PLNG** (State Planning) – These funds are designated for the mandatory planning tasks the department undertakes, including preparation of the Statewide Transportation Plan and State Transportation Improvement Program (STIP), statistical measurements of the transportation system (traffic volumes, pavement condition, accident locations, causes and severity, and physical characteristics of roads and highways), mapping, and management systems. The federal funds ratio is 80%.

**RES** (**Research**) – These funds are designated for research tasks the department undertakes, including engineering and economic studies and applied research. The federal funds ratio is 80%. **RHE** (**Rail Hazard Elimination Program**) – This purpose of this program is to reduce the number of fatalities and injuries at public highway-rail grade crossings through the elimination of hazards and/or the installation/upgrade of protective devices at crossings. This program funds the federal requirement that each state conducts and systematically maintain a survey of all highways to identify railroad crossings that may require separation, relocation, or protective devices, and establish and implement a schedule of projects for this purpose. The federal funds ratio is 90%.

**RTP** (Recreational Trails Program) – This funding category is intended to develop and maintain recreational trails and trail related facilities for both non-motorized and motorized recreational trail uses. This program is administered by the Department of Natural Resources. The federal funds ratio is 90.97%.

**S148** (Safety Sanction) – This special category of MAP-21 safety funds addresses highway safety improvement projects similar to Safety (SA) below. New SA funding terminated following 2012 apportionment with the passage of MAP-21. The funds are made available by a sanction, or reduction, to Alaska's NHPP and STP apportionments. Each year, 2.5% of these program funds are reallocated because Alaska does not have conforming laws addressing repeat DUI and open alcoholic containers on motorcycles. The federal share is 100%.

**SA** (Safety) – Safety projects include hazard elimination, railroad crossing, and railroad protective devices. In order to qualify, the project must be identified through the Highway Safety Improvement Program, which seeks to identify hazardous locations throughout the state based on accident histories. The federal funds ratio varies and is either 90% or 100% depending upon the specific category of work.

**SFF (Special Federal Funds)** – Federal funding received outside of the regular federal transportation funding and authorization bill. For example, in 2019 Congress appropriated funds to the U. S. Department of Transportation through the Consolidated Appropriations Act of 2019. These funds were not part of the Fixing America's Surface Transportation Act, passed in 2015.

**SM** (**State Match**) – The State's share of project costs required to match federal program funds. Depending on the particular federal program requirements, the state's share of the costs, the state match required, will vary from as little as zero percent to as much as 50%. Most often the state's share will range from 9.03% to 20%.

**STP** (Surface Transportation Program) – Flexible funding that may be used by the state and localities for projects on any Federal-aid highway, including the NHS, bridge projects on any public road, transit capital projects, bus terminals and facilities. Unlike other states, Alaska is allowed to use these funds on any public road in Alaska, regardless of classification. The federal funds ratio varies, typically 93.4% for interstate routes or 90.97% otherwise.

**TAP** (*Transportation Alternatives Program*) – The Moving Ahead for Progress in the 21st Century Act (MAP-21) replaced Transportation Enhancements (TE), Recreational Trails, and Safe Routes to School programs with Transportation Alternatives (TA), a new program funded through a set-aside from Surface Transportation Program (STP). A further set-aside is taken from Transportation Alternatives to fund the Recreational Trails Program (RTP).

Transportation Alternatives provides funding for programs and projects including on-and off-road pedestrian and bicycle facilities, infrastructure projects for improving non-driver access to public transportation, community improvement activities, and environmental mitigation; safe routes to school projects; and projects for the planning, design or construction of boulevards and other roadways largely in the right-of-way of former Interstate System routes or other divided highways.

**URPL** (**Metropolitan Planning**) – In Alaska, these funds can be used in any urban area within the state. Planning processes and special planning studies are eligible activities within this program. The federal funds ratio is 90.97%.

#### TRANSIT AND RAIL Fund Codes

**5307** (*Urban Formula*) – The Urbanized Area Formula Funding program (49 U.S.C. 5307) makes Federal resources available to urbanized areas and to Governors for transit capital and operating assistance and for transportation related planning in urbanized areas. An urbanized area is a Censusdesignated area with a population of 50,000 or more as determined by the U.S. Department of Commerce, Bureau of the Census. **5307RR** (*Alaska Railroad Passenger Operations*) – A portion of Section 5307 funds, Capital and Operating Funds for Urbanized Areas specifically set aside for the Alaska Railroad for costs related to passenger operations.

5309 (Capital Program) – This program provides capital assistance for three primary activities: 5309BU – New and replacement buses and facilities
 5309FG – Modernization of existing rail and ferry systems
 5309NS – (New Starts) New fixed-guideway systems (including ferry systems)

Congress usually fully earmarks all available funding. In SAFETEA-LU Congress set aside a portion of the New Start funds for capital improvements on Alaska and Hawaii ferry systems (the two states split the set-aside). Congress also set aside a portion of the Capital Program New Starts funds for the Denali Commission for docks, waterfront development projects, and related transportation infrastructure. On occasion, a recipient agency will apply for section 5309 funds on behalf of transit agencies throughout the state and ask DOT&PF to administer these funds. When this happens, the funds are distributed through the annual Alaska Community Transportation Grant application process. The federal funds ratio is 80%.

**5324** (FTA Emergency Relief Program) – Emergency repairs are generally eligible for reimbursement under pre-award authority. Emergency repairs do not require inclusion in the Metropolitan Transportation Improvement Program (TIP) or the Statewide Transportation Improvement Program (STIP), unless they include substantial functional, locational, or capacity changes.

5310 (Elderly and Persons with Disabilities Program) – This program funds transportation services to meet the special needs of the elderly and persons with disabilities. Funds are apportioned to the states based on the number of elderly and persons with disabilities in each state. Grants are available to nonprofit organizations (and sometimes governmental entities approved by the state) for the purchase of vehicles, related equipment, and the purchase of rides. SAFETEA-LU listed Alaska as one of a select group of states to participate in a pilot program that would allow a portion of these funds to be used to cover operating costs (at a 43.14% match) of projects that meet the special needs of elderly individuals and individuals with disabilities. The federal funds ratio for the remainder of these funds is 90.97%.

**5311** (Non-urbanized Area Formula Program) – This program provides funding to enhance public transportation in rural and small urban areas. It also assists in the maintenance, development, improvement, and use of public transportation systems. A component of this program is the Rural Transit Assistance Program (RTAP), which provides training and technical assistance to transit operators. The federal funds ratio is 90.97% for capital projects and project administration, and up to 56.86% for operating assistance. RTAP projects are 100% federally funded.

**5337GR** (Section 5337 State of Good Repair) – A new formula-based State of Good Repair program is FTA's first stand-alone initiative written into law that is dedicated to repairing and upgrading the nation's rail transit systems along with high-intensity motor bus systems that use high-occupancy vehicle lanes, including bus rapid transit (BRT). These funds reflect a commitment to ensuring that public transit operates safely, efficiently, reliably, and sustainably so that communities can offer balanced transportation choices that help to improve mobility, reduce congestion, and encourage economic development.

5339 (Bus and Bus Facilities) - Funding for capital expenses for eligible rural public transit systems.

**PTC** (**Positive Train Control**) – Competitive discretionary grant funding for projects providing significant impacts to the nation, a region, or metropolitan area for eligible railroad safety technology projects.

#### Division of Program Development Process Consultation Matrix

Process and reference		Who notified/consulted									What actions governed							
	MPO local govt officials	Non-MPO local govt officials	State and federal agencies	Interested parties*	Other governments**	Tribal governments	U.S. Secretary of Interior	Traditionally underserved (low income, minority households)	General public	Advisory	MPO LRTP***	Statewide Long Range Transportation Plan (SWLRTP)	Statewide Transportatin Improvement Program (STIP)	Project development	Contracting	Hiring	Operations	Other plans
Govt-to-govt relations with federally recognized Tribes DOT&PF P&P 01.03.010						0						0	0	0	0	0	0	•
Federal Transportation Regs 23 CFR 450.210(c) areas under Tribal govt jurisdiction Federal Transportation Regs MPO planning process (cooperative) 23 CFR 450.306, 314 and 316	0		<b>©</b>	<b>©</b>		•	<b>©</b>	<b>©</b>	0		•	•	(TIP)****	Major Investment Studies				
Non-MPO local process 23 CFR 450.210(b) and .214(g)		0										0	0					
Federal transportation regs 23 CFR 450.210(a)(viii) (Env Justice EO 12898) Federal Transportation Regs 23 CFR 450.214(i) and 322(g) Comparison of plans/maps/inventories Federal Transportation Regs	•	② 214(i) only	<b>©</b>			<b>©</b>		•			•	•	•					
23 CFR 450.214(j) and 322(f)(7) Potential environmental mitigation			0			0					•	•						
Public involvement procedure 17AAC 05.135 and 17AAC 05.160	0	0	0	0		•			0			0	0					
Alaska statute for Statewide Transportation Plan AS 44.42.050	0	0	0	0		•						0	0					
Local planning authority consistency review AS 35.30.010 Modal Advisory boards - Aviation AS44.42.200, Marine Transportation AS19.65.110- AS19.65.195	0	•			<b>©</b>				•	•				•				<b>•</b>

<sup>\*</sup>Per 17 AAC 05.990 (3), Interested party means an individual or group that has expressed an interest in transportation issues, municipal governments and their elected officials, members of councils of Indian Tribes recognized under federal law, members of boards of associations established to implement AS 29.60.140, the Trails and Recreational Access for Alask Citizen's Advisory Board created to implement Administrative Order 161, village and regional corporations under the Alaska Native Claims Settlement Act (43 USC 1601-1628); federal and state land management agencies, federal and state environmental agencies, and public and private providers of transportation services.

<sup>\*\*</sup>Not defined in statute

<sup>\*\*\*</sup>MPO Long-Range Transportation Plan

<sup>\*\*\*\*</sup>MPO Transportation Improvement Program

<sup>\*\*\*\*\*</sup>Aviation or Marine Highways System Plan

